The East Sussex (Rother District) (Parking Places, Waiting, No Stopping, and Loading Restrictions) Traffic Regulation Order 2020

1

EAST SUSSEX COUNTY COUNCIL ROAD TRAFFIC REGULATION ACT 1984 & ROAD TRAFFIC ACT 1991 TRAFFIC MANAGEMENT ACT 2004

The East Sussex (Rother District) (Parking Places, Waiting, No Stopping, and Loading Restrictions) Traffic Regulation Order 2020

East Sussex County Council, in exercise of their powers under Sections 1(1), 2(1) to (4), 3(2), 4(2), 32, 35(1) and (3), 45, 49, 51, 52, 53 of, and Part IV of Schedule 9 to the Road Traffic Regulation Act 1984 ("the Act") as amended, the Road Traffic Act 1991 (as amended), Part 6 of the Traffic Management Act 2004, and of all other enabling powers and after consultation with the Chief Officer of Police in accordance with Part III of Schedule 9 to the Act hereby make the following Order:-

Arrangement of Articles	Article
Part I – Preliminary	AITICIC
Interpretation	1-2
Application of Order	
Part II – Waiting and Loading restrictions and designation of Parking Places	3-4
Part III – Supplementary Provisions	
Display of tickets, permits, waivers and blue badges	5
Contraventions and Penalty Charge	6
Alteration of position, duty to move on, and contravention of restrictions	7
Exemptions for vehicles displaying a disabled person's badge when left in certain parking places	8
Exemptions for vehicles displaying a disabled person's badge when left in restricted streets or streets with waiting restrictions	8.1
Other exemptions	8.2
Manner of standing in a parking place	9
Power to suspend the use of a parking place	10
Restriction on the use of a parking place	11
Restriction on waiting by a vehicle in a parking place	12
nstallation of ticket parking meters, placing of traffic signs, etc.	13
Amount of the parking charge paid at ticket parking meters and maximum parking periods	14
Payment of the Parking Charge	15
No additional tickets to be displayed	16
Restriction on the removal of tickets	17
ndications by tickets	18
Ticket and ticket parking meter indications as evidence	19
No ticket to be displayed other than that obtained on payment of the parking charge	20
Exemptions from the parking charge	21
nterval before a vehicle may again be left in a parking place	22
Exemptions from the parking charge	23
Surrender, withdrawal and validity of resident's permits	24
Application for and issue of duplicate resident's permits	25
Application for and issue of business permits	26
Surrender, withdrawal and validity of business permits	27
Application for and issue of duplicate business permits	28
Application for and issue of day permits	29
Surrender, withdrawal and validity of day permits	30
Refunds of charges paid for resident's permits and business permits	31
Restriction on the removal of permits	32
Form of Permits	33
Clamping, moving and removal of a vehicle	34
The Order Plans	
Structure of Tariffs	
Orders for Revocation	
Sitation and commencement	

1	Part I - Preliminary				
	Interpretation				
	Reference to any statute or statutory provision includes a reference to that statute or statutory provision as from time to time amended, extended, re- enacted or consolidated or modified whether substantial or not and whether before or after the date of this Order and all statutory instruments or orders made pursuant to it;				
	Reference to a numbered Article or Schedule in this Order shall, unless the context otherwise requires, be construed as a reference to the Article or Schedule bearing that number in this Order;				
	"the Act of 1984" and "the 1984 Act" means the Road Traffic Regulation Act 1984, and any re-enactment or modification thereof from time to time in force;				
	"ambulance" has the same meaning as in the Vehicle Excise and Registration Act 1994;				
	"authorised agent" means the parking services contractor appointed by and acting on behalf of the Council for the purposes of the supervision and enforcement of the provisions of this Order;				
	"bus" and "bus and coach" mean motor vehicles constructed or adapted to carry more than eight passengers (excluding the driver); and local buses not so constructed or adapted;				
	*bus lane" means any area of carriageway reserved for the passage of buses and any other authorised vehicles such as cycles and taxis as shown in the Order Plans;				
	"business" means any Company limited by shares or guarantee, business partnership, sole trader or charitable organisation;				
	"business permit" means a permit issued under the provisions of Article 26;				
	"business Permit Holder" means a person to whom a business permit has been issued under the provisions of Article 26;				
	"business user" means a person who carries out business at any premises the postal address of which is in any street with designated parking places shown in the Order Plans;				
	"carriageway" has the same meaning as defined in Section 329 (1) of the Highways Act 1980 or any re-enactment or modification thereof from time to time in force;				
	"Civil Enforcement Officer" means a person authorised by or on behalf of the East Sussex County Council under Section 76 of the Traffic Management Act 2004 to supervise and enforce the road traffic contraventions for which East Sussex County Council is the enforcement authority;				

"concessionaire", means a person who has been granted a concession by the Council to be eligible for a day permit for bona fide reasons;
"day permit" means a permit issued under the provisions of Article 29;
"disabled person's badge" and "time clock" have the same meanings as in Regulation 3(1) of the Local Authorities' Traffic Orders (Exemptions for Disabled Persons) (England) Regulations 2000 and "relevant position" has the same meaning as in Regulation 4 of those Regulations;
"disabled persons' vehicle" has the same meaning as given by Section 142 of the Road Traffic Regulation Act 1984, or any re-enactment or modification thereof from time to time in force;
"driver", in relation to a vehicle waiting in a parking place, means the person driving the vehicle at the time it was left in the parking place;
"dual purpose vehicle" has the same meaning as in the Road Vehicles (Construction and Use) Regulations 1986, or any re-enactment or modification thereof from time to time in force;
"electric vehicle" means a vehicle primarily powered by an electrical motor;
"emergency vehicle" has the same meaning as in The Road Vehicles Lighting Regulations 1989 or any re-enactment or modification thereof from time to time in force;
"enactment" means any enactment, whether public general or local, and includes any order, byelaw, rule, regulation, scheme or other instrument having effect by virtue of an enactment and any reference in this Order to any enactment shall be construed as a reference to that enactment as amended, applied, consolidated, re-enacted by or as having effect by virtue of any subsequent enactment;
'footway" has the same meaning as defined in Section 329 (1) of the Highways Act 1980 or any re-enactment or modification thereof from time to time in force;
"goods" means any article not easily carried by hand or burden of any description and "delivering" and/or "collecting" in relation to any goods includes checking, loading or unloading the goods for the purposes of their delivery or collection;
"goods vehicle" has the same meaning as in the Road Vehicles (Construction and Use) Regulations 1986, or any re-enactment or modification thereof from time to time in force;
"health care worker", means a person working for a Primary Care Trust or a health and community care organisation who needs to park in order to provide services to a resident of any street or property in pursuit of their duties;
"heavy commercial vehicle" means, as defined in Section 138 of the Road Traffic Regulation Act of 1984, or any re-enactment or modification thereof from time to time in force, which has an operating weight exceeding 7.5 tonnes";
"heavy goods vehicle" means, for the purposes of this Order, a goods vehicle which has an operating weight exceeding 5 tonnes;

	"Higher Level Contravention" has the same meaning as defined in the Civil Enforcement of Parking Contraventions (Guidelines on Levels of Charges) (England) Order 2007;
	"Higher Level Penalty Charge" has the same meaning as defined in the Civil Enforcement of Parking Contraventions (Guidelines on Levels of Charges) (England) Order 2007;
	"hotel or guest house" means any premises offering overnight accommodation to visitors on a commercial basis from a business rated premises, or a holiday home let to persons on holiday;
	"hotel guest" means a person staying or lodging at a hotel or guest house being premises the postal address of which is in any street or property having designated parking places as shown in the Order Plans;
<u>.</u>	"invalid carriage" has the same meaning as in the Road Vehicles (Construction and Use) Regulations 1986, or any re-enactment or modification thereof from time to time in force;
	"licensed taxi" or "taxi" has the same meaning as in Section 13(3)(a) of the Transport Act 1985;
	"local service" has the same meaning as in the Transport Act 1985;
	"lpg vehicle" means a vehicle primarily powered by a motor using liquefied petroleum gas or a hybrid vehicle using either petrol, diesel or liquefied petroleum gas;
	"motor caravan" means a vehicle of category M with living accommodation which contains the following equipment as a minimum;
	(a) Seats and table;
	(b) Sleeping accommodation which may be converted from the seats;(a) Cooking facilities;
	(c) Cooking facilities; Storage facilities.
	"motor cycle" or "motor tricycle" has the same meaning as in the Road Vehicles (Construction and Use) Regulations 1986, or any re-enactment or modification thereof from time to time in force;
	"the Order Plans" means the plans associated with this Order;
	"this Order" means The East Sussex (Rother District)(Parking Places, Waiting, No Stopping, and Loading Restrictions) Traffic Regulation Order 201*** or any re-enactment or modification thereof from time to time in force;
	"Owner", in relation to a vehicle, has the same meaning as defined in Section 92 of the Traffic Management Act 2004;

	"parking disc" means a disc issued by a local authority, 125 millimetres square coloured blue if issued on or after 1st April 2000, or coloured orange if issued before that date, which has not ceased to be valid, and which is capable of showing the quarter hour period during which a period of waiting begins;
	"parking period" means a period of time for which payment of the parking charge has been paid in respect of a vehicle and during which that vehicle may be left ir a parking place shown in the Order Plans, subject to the provisions of this Order
	"parking place" means any length of road authorised by this Order to be used as a parking place;
	"parking space" means a space in a parking place, which is provided for the leaving of a vehicle;
	"Part 1" when used in relation to a disabled person's badge, means the front of the badge;
	"passenger vehicle" means a motor vehicle (other than a motor cycle or invalid carriage) constructed or adapted solely for the carriage of not more than twelve passengers (exclusive of the driver) and their effects and not drawing a trailer;
	"permitted hours", in relation to a parking place means the period specified or the Order Plans relating to that parking place;
	"Penalty Charge" and "Reduced Penalty charge" means a charge set by East Sussex County Council in accordance with the provisions of Section 77 and Schedule 9 of the Traffic Management Act 2004 and Regulations made thereunder and in accordance with and any guidance given by the Secretary of State, following the issue of a penalty charge notice;
_	"Penalty Charge notice" means a notice issued by a Civil Enforcement Officer pursuant to the provisions of Section 78 of the Traffic Management Act 2004 and any Regulations made thereunder;
	"prescribed hours" in relation to a street or length of street shown in the Order Plans, means the time shown in the Order Plans;
	"registered keeper" in relation to a vehicle means the person in whose name the vehicle is registered under the provisions of the Vehicle Excise and Registration Act 1994;
	"resident" for the purpose of this Order means a person whose usual place of abode is at premises the postal address of which is in any street or property within the boundaries of the zones shown on the Permit Zones and eligibility areas maps in the Order Plans;
	"resident's permit" means a permit issued under the provisions of Article 23;
	"resident's visitor" means a person who is visiting a resident;

	havi shal plac mad Traf	tricted street" means a street or part of a street shown in the Order Plans as ng a 'No Waiting' restriction, provided that the expression "restricted street" I not for the purpose of this Order include any area on a highway or any e for the time being designated or described as a parking place by any orde le or having effect as if made under sections 1, 9, 32 and 45 of the Road fic Regulation Act 1984, or any re-enactment or modification thereof from to time in force;		
		o motor cycle" has the same meaning as in the Traffic Signs Regulations General Directions 2002;		
	'Sch	edule" means a Schedule to this Order;		
	"stre	et" includes any part of a street;		
		communication system" has the same meaning as in the communications Act 1984;		
		et" means a ticket issued by a ticket parking meter relating to a parking e shown in the Order Plans as being a Pay and Display parking place;		
	Secr appa	et parking meter" means an apparatus of a type and design approved by the etary of State for Transport for the purposes of this Order being an aratus designed to issue a ticket indicating the payment of the parking ge referred to in Article 14 and the time by which the parking period will re;		
	in wo with	esperson", means a person who in the course of their business is engaged ork at any premises the postal address of which is in any street or property parking places shown in the Order Plans, provided that such a person's ness is not based at those premises;		
	autho	ic sign" means a sign of any size, type and colour prescribed and prised under, or as having effect as though prescribed or authorised under on 64 of the Road Traffic Regulation Act 1984;		
		ersal service provider", "provision of a universal postal service" and "postal et" have the same meanings as in the Postal Services Act 2000;		
	"verge" means any part of a highway which is not a carriageway or footway;			
		ng restriction" means a prohibition of waiting in a street and shall be at any or at the times shown in the Order Plans;		
2.	For the purposes of Part II of this Order, a vehicle shall be deemed to wait:-			
	(a)	in any street or length of street specified in the Order Plans as having a waiting restriction, if any point in that street or length of street is below the vehicle or its load (if any) and the vehicle is stationary; or		
	(b)	for more than a specified period in the same place in a restricted street if any point in a street is below the vehicle or its load (if any) throughout a period exceeding the specified period whether or not the vehicle is		

(c)	any reference to a street or length of street shall, unless otherwise specified, be construed as a reference to the whole width of that street or length of street;
(d)	the restrictions, prohibitions and requirements imposed by Part II of this Order are in addition to and not in derogation of any restriction, prohibition or requirement imposed by any other enactment and any exception or exemption from the provisions of this Order is without prejudice to the provisions of any other enactment.

Application of Order

The restrictions imposed by Part II of this Order are subject to the exceptions, exemptions, and supplementary provisions set out in Part III of this Order.

Part II – Waiting and Loading restrictions and designation of Parking Places

3.	(1)	No person shall cause or permit any vehicle to wait during the prescribed hours, in any street or length of street specified in the Order Plans as having a waiting restriction except for so long as may be necessary for the purpose of delivering or collecting goods or loading or unloading the vehicle at premises adjacent to the street or length of street.
	(2)	No person shall cause or permit any vehicle to wait in any road shown in the Order Plans as having a weight limit restriction if that vehicle exceeds the weight limit restriction except for so long as may be necessary for the purpose of delivering or collecting goods or for loading or unloading the vehicle at premises adjacent to the road.
	(3)	No person shall cause or permit any vehicle to wait, including waiting for the purpose of delivering or collecting goods or loading or unloading the vehicle during the prescribed hours, in any street or length of street specified in the Order Plans as having a 'No Loading/Unloading' restriction.
	(4)	No person shall cause or permit any motor-caravan to wait during the prescribed hours, in any street or length of street specified in the Order Plans as having a 'No Waiting by Motor-caravans' restriction.
	(5)	Save as provided in Article 3 (6), no person shall cause or permit any vehicle to stop on any of the lengths of road and on such days during the permitted hours as specified in the Order Plans as having a 'No Stopping on Entrance Markings' restriction.
	(6)	Nothing in Article 3 (5) of this Section shall render it unlawful to cause or permit any vehicle to wait in the length or road referred to in that Article for so long as may be necessary to enable:-
		(a) The vehicle to be used for emergency services purposes;

		 (b) A vehicle to wait owing to the driver being prevented from proceeding by circumstances beyond his control or to such waiting being necessary in order to avoid accident; 		
4.	(1)	Each parking place may be used, subject to the provisions of this Order, for the leaving during the permitted hours of vehicles of the following class, that is to say, passenger vehicles or goods carrying vehicles (the gross weight of which does not exceed 5 tonnes, the height of which is not more than 2.28 metres and the overall length of which does not exceed 5.25 metres), motor cycles or invalid carriages.		
	(2)	Each parking place or area referred to in the Order Plans as being Permit Holders parking places, or as a Permit Holders Only Parking Area, or as being Permit Holders or Time Limited parking places may be used, subject to the provisions of this Order, for the leaving during the permitted hours of such vehicles of the class specified in paragraph (1) of this Article which display in the manner specified in Article 5(2) either a valid resident's, business or day permit issued in respect of that vehicle under the provisions of this Order, or where such a permit is not displayed in the manner specified in Article 5(2), the vehicle does not wait in the parking place for a period exceeding the permitted length of stay.		
	(3)	Each parking place referred to in the Order Plans as being Pay and Display parking places may be used, subject to the provisions of this Order, for the leaving during the permitted hours of such vehicles of the class specified in paragraph (1) of this Article which display in the manner specified in Article 5(2) either a valid business permit or a valid ticket issued in respect of that vehicle under the provisions of this Order.		
	(4)	Each parking place referred to in the Order Plans as being Permit Holder or Pay and Display parking places may be used, subject to the provisions of this Order, for the leaving during the permitted hours of such vehicles of the class specified in paragraph (1) of this Article which display in the manner specified in Article 5(2) either a valid resident's, business or day permit or a valid ticket issued in respect of that vehicle under the provisions of this Order.		
	(5)	Each parking place referred to in the Order Plans as being Motorcycle parking places may be used, subject to the provisions of this Order, for the leaving during the permitted hours of such vehicles as are solo motor cycles.		
	(6)	Each parking place referred to in the Order Plans as being Blue Badge Holders only parking places may be used, subject to the provisions of this Order, for the leaving during the permitted hours of such vehicles clearly and continuously displaying in the relevant position a disabled person's badge.		
	(7)	Each parking place referred to in the Order Plans as being Taxi parking places may be used, subject to the provisions of this Order, for the leaving during the permitted hours of such vehicles as are taxis.		

	0	
	(8)	Each parking place referred to in the Order Plans as being free parking places may be used, subject to the provisions of this Order, for the leaving during the permitted hours of such vehicles of the class specified in paragraph (1) of this Article.
	(9)	Each parking place referred to in the Order Plans as being Goods Vehicle Loading Only may be used, subject to the provisions of this Order, for 'active loading' during the permitted hours of goods carrying vehicles of the class specified in paragraph (1) of this Article.
	(10)	Each parking place referred to in the Order Plans as being Loading Only may be used, subject to the provisions of this Order, for 'active loading' during the permitted hours of any vehicles of the class specified in paragraph (1) of this Article.
	(11)	Each parking place referred to in the Order Plans as being Time Limited parking places may be used, subject to the provisions of this Order, for the leaving during the permitted hours of such vehicles of the class specified in paragraph (1) of this Article, provided that the vehicle does not wait in the parking place for a period exceeding the permitted length of stay.
	(12)	Each parking place referred to in the Order Plans as being Ambulance parking places may be used, subject to the provisions of this Order, for the leaving during the permitted hours of such vehicles as are ambulances.
	(13)	Each parking place referred to in the Order Plans as being Buses parking places may be used, subject to the provisions of this Order, for the leaving during the permitted hours of such vehicles as are buses.
	(14)	Each parking place referred to in the Order Plans as being Doctors parking places may be used, subject to the provisions of this Order, for the leaving during the permitted hours of such vehicles displaying a valid Doctor's permit issued by East Sussex County Council
Part I	ll – Supp	plementary Provisions
Displa	ay of ticl	kets, permits, waivers and blue badges
5.	(1)	Except as provided in paragraph (5) of this Article, a valid ticket shall be clearly and continuously displayed in a vehicle so that the amount paid, expiry date and expiry time of the parking period is clearly visible from the front or nearside of the vehicle, for its entire length of stay in that parking place.
	(2)	Except as provided in paragraph (6) of this Article, a valid permit shall be clearly and continuously displayed in a vehicle so that the VRM (Vehicle Registration Mark), permit code and expiry date, or in the case of a scratch card permit the VRM, permit code and date when parking is allowed, including the time where applicable, is clearly visible from the front or nearside of the vehicle, for its entire length of stay in that parking place.

	(3)	tha	alid waiver shall be clearly and continuously displayed in a vehicle so t the location, dates and times of the waiver are clearly visible from the nt or nearside of the vehicle, for its entire length of stay in that parking ce.
	(4)	so t app the	alid blue badge shall be clearly and continuously displayed in a vehicle that the serial number, issuing authority and expiry date, and where blicable, the time clock set at the time of arrival, are clearly visible from front or nearside of the vehicle, for its entire length of stay in that king place.
	(5)	no i has dev use	en payment has been made according to Article 15 (4) there shall be requirement to display a ticket or permit, and evidence that the charge been paid shall be provided by the appearance on a hand-held ice (where "hand-held device" means a wireless hand-held computer d by a Civil Enforcement Officer, which is programmed to interface the telephone payment system) of:
		(a)	an indication that the correct payment for a valid permit applicable to the parking place in which the vehicle has been left has been made in respect of that vehicle; or
		(b)	an indication that the correct payment applicable to the parking place in which the vehicle has been left has been made in respect of that vehicle, together with details of the date and time of the expiry of the parking period for which that payment has been made; and
		(c)	an indication that the parking period for which the payment has been made has not expired.
	(6)	no r beei (whe	en payment has been made via an online application, there shall be equirement to display a permit, and evidence that the payment has n paid shall be provided by the appearance on a hand-held device ere "hand-held device" means a wireless hand-held computer used by vil Enforcement Officer), provided that:
		(a)	an 'online application' has been approved by East Sussex County Council, and
		(b)	the online permit has been activated
Conti	raventior	ns an	d Penalty Charge
6.	comp	olying	charge will be payable if a vehicle is left in a parking place without with the provisions of this Order. A contravention shall be deemed to rred if:
	(a)		hicle is parked after expiry of the parking period for which the parking ge (where applicable) was paid; or

	(b)	a vehicle is parked without displaying a valid ticket in accordance with Article 5 (1) of this Order or a valid permit in accordance with Article 5 (2) of this Order, or where necessary both, or a valid waiver in accordance with Article 5 (3), or a valid blue badge in accordance with Article 5 (4), as required for that parking place; or				
	(c)	where facilities allow payment by a mobile telephone, confirmation of a valid parking period or parking charge paid for that parking place does not appear on the CEOs hand-held device when the VRM is entered; or				
	(d) a vehicle is parked in a parking space or part of a parking place designated for a specific user and it is not of that class of vehicle or					
	(e)	where there are marked bays in a parking place, a vehicle is not parked fully within a marked bay; or				
	(f)	a vehicle is parked obstructing the entrance or exit of the parking place or causing an obstruction to other vehicles using the parking place; or				
	(g)	a vehicle exceeds the permitted length, height or weight for that parking place; or				
	(h)	a vehicle exceeds the permitted length of stay for that parking place; or				
	(i)	a vehicle returns to the same parking place before the minimum length of time between stays has elapsed; or				
	(j)	a vehicle is using the parking place for any purpose other than parking.				
6.1	Pena	n a CEO identifies a contravention as having occurred they will issue a alty Charge Notice (PCN) which they will either attach to the vehicle in a seable position or hand to the driver of the vehicle.				
6.2		driver of a vehicle which has been issued a PCN can pay the penalty ge to the Council by:				
	(a)	telephone, using a secure line which is available 24 hours, 7 days a week; or				
	(b)	in person at the following addresses: Battle Library, 7 Market Square, Battle, TN33 0XB Bexhill Library, Western Road, Bexhill-on-Sea, TN40 1DY Eastbourne Library, Grove Road, Eastbourne, BN21 4TL Hastings Library, Brassey Institute, 13 Claremont, Hastings, TN34 1HE Lewes Library, Styles Field, Friars Walk, Lewes, BN7 2LZ				
		Rye Library, 30 High Street, Rye, TN31 7JF				
	(c)	on ine, using a secure link from the Council's website; or				

	(d)	sending cheque or postal orders (payable to East Sussex County Council) with the tear off slip at the bottom of the PCN, by post to East Sussex County Council, Parking Services, Eastbourne Library, Eastbourne, BN21 4TL	
6.3	The amount of penalty charge referred to in Article 6.2 above shall be a Higher Level Contravention and £50 for all other contraventions.		
6.4	enfo Cont	enalty Charge Notice shall also be served by post by the Council (the rcement authority) as defined in The Civil Enforcement of Parking raventions (England) General Regulations (CEPCGR) 2007 or any re- stment or modification thereof from time to time in force where;	
	(a)	on the basis of a record produced by an approved device, the authority has reason to believe that a penalty charge is payable with respect to a vehicle which is stationary in a civil enforcement area; or	
	(b)	a civil enforcement officer had begun to prepare a penalty charge notice for service in accordance with regulation 9 of CEPGCR, but the vehicle concerned was driven away from the place in which it was stationary before the civil enforcement officer had finished preparing the penalty charge notice or had served it in accordance with regulation 9 of CEPGCR,	
Altora	are to	references in these Regulations to a "regulation 10 penalty charge notice" o a penalty charge notice served by virtue of this paragraph. Dosition, duty to move on, and contravention of restrictions	
7.	(1)	Where any vehicle is standing in a parking place in contravention of the provisions of Article 9, a civil enforcement officer may alter or cause to be altered the position of the vehicle in order that its position shall comply with those provisions.	
	(2)		
		the person in control of a vehicle waiting during the prescribed hours in any restricted street, or in any street or length of street with No Waiting restrictions, or in a parking place shall move the vehicle on the instructions of a police constable in uniform or a civil enforcement officer whenever such moving may be reasonably necessary for the purpose of	
	(3)	Notwithstanding any exception or exemption contained in this Order, the person in control of a vehicle waiting during the prescribed hours in any restricted street, or in any street or length of street with No Waiting restrictions, or in a parking place shall move the vehicle on the instructions of a police constable in uniform or a civil enforcement officer whenever such moving may be reasonably necessary for the purpose of preventing or removing obstruction, including any obstruction to pedestrians or obstruction to lines of sight for reasons of safety. Except as provided by this Order, if a person causes or permits a vehicle to wait during the prescribed hours in any restricted street or length of street with No Waiting or No Loading restrictions, then a contravention shall be deemed to have occurred and a penalty charge shall be payable.	

	nptions ng plac	for vehicles displaying a disabled person's badge when left in certain es				
8.	(1)	Notwithstanding the foregoing provisions of this Order, a vehicle which displays in the relevant position a valid disabled person's badge may be left in a parking place referred to in the Order Plans as being Pay and Display, Permit Holders or Pay and Display, Time Limited, Permit Holders or Time Limited, or for Disabled Persons without charge or time limit provided that the use of that part of the parking place in which the vehicle is left has not been suspended.				
	(2)	Without prejudice to the generality of this Article, a disabled person's vehicle shall stand in a parking place in accordance with the provisions of Article 9.				
		for vehicles displaying a disabled person's badge when left in eets or streets with waiting restrictions				
8.1	the r in ar Wait a pe less	vithstanding the foregoing provisions of this Order, a vehicle which displays in elevant position a valid disabled person's badge and a time clock, may be left by part of a street or length of street specified in the Order Plans as No ing At Any Time or No Waiting during certain times, or a restricted street for riod of not more than 3 hours (not being a period separated by an interval of than one hour from a previous period of waiting by the same vehicle in the e length of road), provided that:_				
	(1)	the driver of the vehicle or other person in charge of the vehicle sets the time clock to the time at which the period of waiting has begun;				
	(2)	the Disabled Persons Blue Badge and time clock are clearly and continuously displayed, and;				
	(3)	the vehicle is not causing obstruction or inconvenience to other road users, including pedestrians.				
Other	exempti	ions				
8.2	to wa At Ar	ing in Part II of this Order shall render it unlawful to cause or permit a vehicle at in any street or length of street specified in the Order Plans as No Waiting any Time or No Waiting during certain times, as a restricted street, Pay and ay, Permit Holder Only, or Permit Holder or Pay and Display parking places:				
	(a)	for so long as may be necessary to allow the vehicle to be used in connection with the removal of any obstruction to traffic;				
	(b)	if the driver is required by law to stop or is prevented from proceeding by circumstances beyond their control or such waiting is necessary to avoid an accident;				
	(c)	while the vehicle is being used by a universal service provider in the course of the provision of a universal postal service and the vehicle is waiting only for so long as may be reasonably necessary for postal packets to be collected or delivered at premises or posting boxes adjacent to the place in which the vehicle is waiting;				

	(d)	while the vehicle is being used in connection with any of the following:-				
		(i)	any building operation, industrial operation, demolition or excavation in or adjacent to that street or length of street;			
		(ii)	the maintenance, improvement, re-construction, cleansing or lighting of that street or length of street;			
			(iii)	the laying, erection, alteration or repair in or adjacent to that street or length of street of any sewer or of any pipe, main or apparatus for the supply of gas, water or electricity, or of any telecommunication system;		
		(iv)	the placing, maintenance or removal of any traffic sign in that street or length of street, if the vehicle cannot be conveniently and lawfully used for these purposes in a street not being a street referred to in the Order Plans as having waiting or parking restrictions;			
		(v)	the posting or removing of advertising material in the form of posters on or from, or cleaning windows or chimneys in premises adjacent to that street or length of street.			
	(e)	while the vehicle is in actual use in connection with the removal of furniture or in connection with a wedding or a funeral;				
	 (g) in relation to a vehicle being used for ambulance, fire brigade 		e the vehicle is being used for the purpose of selling or offering for of goods from the vehicle by a person who is licensed by the Council ell goods from a stationary vehicle on a pitch situated in the place re the vehicle is waiting;			
			lation to a vehicle being used for ambulance, fire brigade, police, or r emergency vehicle purposes, provided the vehicle is being used for itory duties;			
	(h)	pursi circu	lation to a vehicle being used in the service of a local authority in uance of statutory powers or duties provided that in all the imstances the vehicle cannot reasonably be used for such purpose street not being a restricted street;			
	(i)	to anything done with the permission or at the direction of a police constable in uniform or a civil enforcement officer;				
	(j)	obtai	re notice is given to the Council or authorised agent, their consent is ned in writing and any such conditions as they may impose are plied with.			
Mann	er of sta	nding	in a parking place			
9.	(1)	1	driver of a vehicle waiting in a parking place during the permitted s shall cause it so to stand:-			

		(a)	in the case of a parking place in relation to which special provisions as to the manner of standing of a vehicle in that parking place are specified, so as to be in accordance with those provisions;
		(b)	in the case of any other parking place so that the longitudinal axis of the vehicle is parallel to the edge of the carriageway nearest to the vehicle and the wheels of the vehicle are not more than 30 centimeters away from the edge of the carriageway nearest the vehicle;
		(c)	so that every part of the vehicle is within the limits of a parking place;
		(d)	so that no part of the vehicle obstructs any vehicular means of ingress to or egress from any premises adjacent to the side of the road on which the vehicle is waiting.
	(2)		driver of a motor cycle waiting in a parking place during the permitted rs shall cause it so to stand:-
		(a)	so that every part of the vehicle is within the limits of that parking place;
		(b)	so that no part of the vehicle obstructs any vehicular means of ingress to or egress from any premises adjacent to the side of the road on which the vehicle is waiting.
	(3)	expr any 12(3	the purposes of sub-paragraph (1)(d) and (2)(b) of this Article, the ression "premises" shall not include any premises to or from which furniture is being removed by virtue of the provisions of Article 3)(a) or to or from which goods are being delivered or collected by e of the provisions of Article 12(3)(b).
Power	to sus	pend	the use of a parking place
10.	(1)	Chie there cons	Chief Officer of Police or any police officer above the rank of of Inspector may suspend the use of a parking place or any part eof for a period not exceeding twenty-eight days whenever he siders such suspension necessary for maintaining the security of nises in the vicinity of that parking place.
	(2)	(1) o or ar use nece	e expiration of the period of twenty-eight days mentioned in paragraph of this Article, the suspension of the parking place, as the case may be, ny part thereof shall be reviewed by the person who suspended its and any continuation of the suspension that they consider essary shall be notified to the Council and shall not exceed a further od of twenty-eight days without similar review.
	(3)	(a)	Any person duly authorised by the Council or authorised agent may suspend the use of a parking place or any part thereof whenever they consider such suspension reasonably necessary:-
		(b)	on any occasion on which it is likely, by reason of some special attraction or occurrence, that any street will be thronged or obstructed;
	_	.h	

	(c)	for the purpose of any building operation, demolition or excavation adjacent to the parking place, the maintenance, improvement or reconstruction of the highway or the cleansing of gullies in or adjacent to the parking place or loading area, as the case may be, the laying, erection alteration or repair in or adjacent to the parking place of any sewer or of any main, pipe or apparatus for the supply of gas, water or electricity or of any telecommunication system or the placing, maintenance or removal of any traffic sign;
	(d)	for the convenience of occupiers of premises adjacent to the parking place on any occasion of the removal of furniture to or from one office or dwelling-house adjacent to that parking place from or to a depository, or another office or dwelling-house;
	(e)	for the convenience of occupiers of premises adjacent to the parking place at times of weddings or funerals, or on other special occasions.
(4)	the	olice constable in uniform may suspend for not longer than seven days use of a parking place or any part thereof whenever he considers h suspension reasonably necessary:-
	(a)	for the purpose of facilitating the movement of traffic or promoting its safety;
	(b)	on any occasion on which it is likely, by reason of some special attraction or occurrence, that any street will be thronged or obstructed.
(5)	acco caus to th	the suspension of the use of a parking place or any part thereof in ordance with the provisions of this Article, the person authorising or sing such suspension shall place or cause to be placed in or adjacent nat parking place, or that part thereof, as the case may be, a traffic sign cating that waiting by vehicles is prohibited.
(6)	part that plac	person shall cause or permit a vehicle to wait in a parking place or any thereof at any time during which there is displayed in or adjacent to parking place or that part thereof, as the case may be, a traffic sign ed in pursuance of paragraph (5) of this Article. Provided that nothing is paragraph shall apply:-
	(a)	in respect of any vehicle being used for ambulance, fire brigade or police purposes or any vehicle which is waiting for any reason specified in Article 12(2)(b), (d) or (e);
	(b)	to anything done with the permission of the person suspending the use of the parking place or the part thereof, as the case may be, in pursuance of paragraph (1), (3) or (4) of this Article, a police constable in uniform or a civil enforcement officer.

11.	During the permitted hours no person shall use any parking place or any vehicle while it is in a parking place in connection with the sale or offering or exposing for sale of any goods to any person in or near the parking place or in connection with the selling or offering for sale of their skill in handicraft or their services in any other capacity. Provided that, nothing in this Article shall prevent the sale or offering or exposing for sale of goods from a vehicle:-					
	(a) if the vehicle is a passenger vehicle, a goods carrying vehicle, a mo cycle or an invalid carriage and the goods are immediately delivere taken into premises adjacent to the vehicle from which the sale is effected; or					
	(b)	if th	ne vehicle is one to which the provisions of Art cle 12(3)(b) apply.			
Restric	tion o	n wai	iting by a vehicle in a parking place			
12.	(1) During the permitted hours no person shall use any parking place any vehicle while it is in a parking place in connection with the sale offering or exposing for sale of any goods to any person in or near parking place or in connection with the selling or offering for sale of their skill in handicraft or their services in any other capacity. Provi that, nothing in this Article shall prevent the sale or offering or expo for sale of goods from a vehicle:-					
2	(2)	wait	withstanding the foregoing provisions of this Order, any vehicle may t during the permitted hours in any part of a parking place if the use of t part has not been suspended and if:-			
		(a)	the vehicle is waiting for so long as may be reasonably necessary to enable a person to board or alight from the vehicle or load thereon or unload therefrom their personal luggage;			
	1	(b)	the vehicle is waiting owing to the driver being prevented from proceeding by circumstances beyond their control or to such waiting being necessary in order to avoid an accident;			
		(c)	the vehicle is being used for emergency vehicle purposes or, not being a passenger vehicle, is being used in the service of a local authority in pursuance of statutory powers or duties provided that in all the circumstances it is reasonably necessary in the exercise of such powers or the performance of such duties for the vehicle to wait in the place in which it is waiting;			
		(d)	the vehicle is waiting only for so long as may be necessary to enable it to be used in connection with the removal of any obstruction to traffic;			
		(e)	the vehicle is being used by a universal service provider in the course of the provision of a universal postal service and the vehicle is waiting only for so long as may be reasonably necessary for postal packets to be collected or delivered at premises or posting boxes adjacent to the place in which the vehicle is waiting;			

		(f)	the vehicle, not being a passenger vehicle, is waiting only for so long as may be necessary to enable it to be used for any purpose specified in Article 10(3)(c);	
		(g)	the vehicle is waiting with the written consent of the Council or authorised agent and such conditions and requirements as they may impose are being complied with.	
	(3)	wait	withstanding the foregoing provisions of this Order, any vehicle may t during the permitted hours in any part of a parking place if the use of part has not been suspended and if:-	
		(a)	the vehicle is in actual use in connection with the removal of furniture to or from one office or dwelling-house adjacent to the parking place from or to a depository, another office or dwelling- house;	
8		(b)	in any other case the vehicle is waiting for the purpose of delivering or collecting goods or loading or unloading the vehicle at premises adjacent to the parking place in which the vehicle is waiting and the vehicle does not wait for such purpose for more than twenty minutes or for such longer period as a civil enforcement officer may approve.	
	(4)	vehi	ept as provided by this Order, the driver or person in charge of a cle shall not cause or permit that vehicle to wait in a parking place ng the permitted hours.	
	(5)	prov	driver of a vehicle waiting in a parking place by virtue of the risions of paragraph (1) (2) or (3) of this Article shall cause it so to d in accordance with the provisions of Article 9.	
	(6)	auth mad Regi	ning in the foregoing provisions of this Order shall be taken as porising anything which would be a contravention of any Regulations e or having effect as if made under section 25 of the Road Traffic ulation Act 1984 or any re-enactment or modification thereof from to time in force relating to pedestrian crossing regulations.	
nstalla	ation of	fticke	t parking meters, placing of traffic signs, etc.	
13	The Council shall:			
	(a)	place	e and maintain traffic signs indicating the limits of each parking place;	
	(b)	indic	e and maintain in or in the vicinity of each parking place traffic signs ating that such parking place may be used during the permitted hours ne leaving only of the vehicles specified in Article 4;	
		-	out such other work as is reasonably required for the purposes of	

14.	(1)	veh and the	cept as provided in Article 21, the relevant parking charge for a nicle left in a parking place referred to in the Order Plans as being Pay d Display, or Permit Holders or Pay and Display parking places during permitted hours shall, subject as hereinafter provided, be as specified Schedule G5.			
	(2)	Where payment of the parking charge has been made in respect of a vehicle left in a parking place referred to in the Order Plans as being Pay and Display parking places, or Permit Holders or Pay and Display parking places, the parking period shall not exceed that period shown in the Order Plans.				
Payme	ent of t	ne Pa	rking Charge			
15.	(1)	1	e driver of a vehicle using a parking place shall pay the parking charge evant to that parking place.			
	(2)	The	parking charge shall be paid:			
		(a)	where facilities allow, by the insertion of coins into a pay and display ticket machine which is approved in accordance with Section 35 (3) of the Road Traffic Regulation Act 1984 (as amended); or			
		(b)	where facilities allow, by a credit card, debit card or other pre-paid card at a pay and display ticket machine which is approved in accordance with Section 35(3) of the Road Traffic Regulation Act 1984 (as amended); or			
		(c)	where facilities allow, by a mobile telephone payment; or			
		(d)	where facilities allow, in the case of a Permit, by a mobile telephone payment or by any other method described in this Order.			
100	(3)	mac paid vehi	en payment of a parking charge is made using a pay and display ticket whine, a ticket will be issued by the machine identifying the amount and the expiry time of the parking period, and the VRM of the cle. This ticket is non-transferable between parking places or vehicles must be displayed in the vehicle as set out in Article 5 of this Order.			
	(4)	iden infor spec park	en payment is made by mobile telephone, the parking place will be tified by the Location Identification Number (LIN) displayed on the mation signs and the parking period paid for will only be valid for that cific parking place and vehicle. The LIN, parking charge paid and ting period will be available for CEOs to view on their hand-held ces when the VRM is entered.			
	(5)	If, when a vehicle is parked in a parking place, payment of the parking charge is not possible using the drivers preferred method, it should be paid using any alternative method available. Where there is a problem with a pay and display ticket machine, the driver should check if there is another machine in that parking place that could be used.				

	(6)	Only if all of the facilities for paying the parking charge at a parking place are not working or have been covered by an authorised agent, will the driver of that vehicle be exempt from paying the parking charge, provided that if the said facilities are rectified or replaced not later than two hours before the expiration of the permitted hours, the vehicle is removed within two hours of such rectification or replacement. If the vehicle is not so removed the parking charge for a period of two hours shall be deemed to have been incurred and paid at the time when the vehicle was left in the parking place and all the provisions of this Order shall apply accordingly.
No ad	ditional	I tickets to be displayed
16.	prov that vehic	ere a ticket has been displayed on a vehicle in accordance with the visions of Article 15(3), no person shall display or cause to be displayed on vehicle any ticket other than that which was initially displayed on that cle at the time the vehicle was first left in a parking place. vided that, nothing in this Article shall apply in relation to a vehicle which
	1	ken away from a parking place and –
	(1)	is returned to that same parking place after the expiration of at least one hour from the time the vehicle was taken away from that parking place; or
	(2)	is left in a different parking place.
Restri	ction or	n the removal of tickets
17.	prov	ere a ticket has been displayed on a vehicle in accordance with the isions of Article 15(3), no person not being the driver of the vehicle shall ove the ticket from the vehicle unless authorised to do so by the driver of the cle.
Indica	tions by	y tickets
18.	(1)	Payment of the parking charge for a vehicle left in a parking place referred to in the Order Plans as being Pay and Display, or Permit Holders or Pay and Display parking places shall be indicated by the issue by a ticket parking meter of a ticket indicating that a parking charge has been paid, and the day and time by which the parking period will expire, and by the display of that ticket in the manner specified in Article 15(3).
	(2)	The expiry of the parking period in respect of a vehicle left in a parking place referred to in the Order Plans as being Pay and Display, or Permit Holders or Pay and Display parking places shall be indicated when there is displayed on the vehicle a ticket issued by a ticket parking meter relating to that parking place, showing the day and time by which the parking period will expire, and the day so shown is not the day on which the vehicle is left or the time shown on the clock of that ticket parking

19.	(1)	Except as provided in Article 21, if at any time while a vehicle is left in a parking place referred to in the Order Plans as being Pay and Display, or Permit Holders or Pay and Display parking places during the permitted hours no ticket issued by a ticket parking meter is displayed on that vehicle in accordance with the provisions of Article 15(3) it shall be presumed, unless the contrary is proved, that the parking charge has not been duly paid.
	(2)	Except as provided in Article 21, if at any time while a vehicle is left in a parking place referred to in the Order Plans as being Pay and Display, or Permit Holders or Pay and Display parking places during the permitted hours, the ticket issued by a ticket parking meter and displayed on the vehicle in accordance with the provisions of Article 15(3) and the clock on the ticket parking meter by which such ticket was issued gives the indication mentioned in Article 18(2), it shall be presumed, unless the contrary is proved, that the parking charge has been duly paid in respect of that vehicle, and that the parking period has already expired.
	(3)	If it is presumed, unless the contrary is proved, in accordance with the provisions of paragraph (1) of this Article that the parking charge has not been duly paid, or in accordance with paragraph (2) of this Article that the parking period has already expired, then these indications shall be evidence that a contravention has occurred for the purposes of Article 6.
	(4)	Any ticket issued by a ticket parking meter relating to a parking place referred to in the Order Plans as being Pay and Display, or Permit Holders or Pay and Display parking places shall be presumed, unless the contrary is proved, to have been issued on the day shown thereon.
No tic	ket to b	e displayed other than that obtained on payment of the parking charge
20.	(1)	No person shall display on a vehicle left in a parking place referred to in the Order Plans as being Pay and Display, or Permit Holders or Pay and Display parking places during the permitted hours any ticket other than that issued by the ticket parking meter relating to that parking place upon payment of the parking charge in respect of that vehicle.
Exemp	otions fi	rom the parking charge
21.	(1)	Notwithstanding the provisions of Articles 14, 15 or 16, a vehicle which displays a valid business permit issued in respect of that vehicle in accordance with the provisions of this Order, may be left in a parking place referred to in the Order Plans as being Pay and Display parking places without time limit, provided that the use of that parking place has not been suspended.
	(2)	Notwithstanding the provisions of Articles 14, 15 or 16, a vehicle which displays either a valid resident's, business or day permit issued in respect of that vehicle in accordance with the provisions of this Order, may be left in a parking place referred to referred to in the Order Plans as Permit Holder Only, or Permit Holder or Pay and Display, or Permit Holder or Limited Waiting parking places without time limit provided that the use of that parking place has not been suspended.

	(3) No parking charge shall be incurred or payable in accordance with the provisions of Article 15(2) in respect of any vehicle referred to in either paragraph (1) or (2) of this Article.				
Interv	al befor	e a v	ehicle may again be left in a parking place		
22.	park from	No vehicle which, having displayed a ticket, has been taken away from a parking place during the permitted hours shall, until the expiration of one hours from the time it was taken away, again be left in that parking place during the permitted hours.			
lssue	of a Res	sider	nt's Permit		
23.	(1)	in A of a sha auti req the Pro for t issu resi othe of w Pre auti Plan resp plan disc	esident who is the registered keeper of a vehicle of the class specified wrticle 4(1) may apply to the Council or authorised agent for the issue a resident's permit in respect of that vehicle and any such application all be made either online oron a form obtainable from the Council or horised agent and shall include the particulars and information uired to be supplied and shall be accompanied by the remittance of relevant charge specified in Schedule G2 vided that, a resident may not apply to the Council or authorised agent the le of a resident's permit in any case where more than one other dents' permit has previously been issued to either that resident or any er resident in the same household and that permit remains valid or; the planning application process for the development of the premises which the applicant for a permit is or will be a resident (hereafter "the mises"), or if either as part of the process of the local planning hority considering whether prior approval under the Town and Country nning (General Permitted Development) Order 1995 is required in bect of the Premises or in any document which specifies whether prior roval under the order is required in relation to the Premises, the local nning authority has and/or the Council in any consultation or other sussion with the planning authority has stated that no permit or a single mit will be issued in respect of the property.		
	(2)	a re requ as t	receipt of an application for a resident's permit or after the issue of sident's permit, the Council or authorised agent may at any time uire an applicant for a resident's permit or a resident's Permit Holders, he case may be, to produce to an officer of the Council or a resentative of the authorised agent:-		
		(a)	in respect of any application, such evidence as they may reasonably call for to verify the details of that application; or		
		(b)	in respect of any resident's permit that has been issued, such evidence as they may reasonably call for to verify that the resident's permit is valid.		

	(3)	and Co res the 4(1 the	On receipt of an application made under the provisions of this Article and on receipt of the relevant charge specified in Schedule G2, the Council or authorised agent, upon being satisfied that the applicant is a resident and is the registered keeper of the vehicle in respect of which the application is made and the vehicle is of the class specified in Article 4(1) and that no other permit which remains valid has been issued under the provisions of this Order in respect of that vehicle, shall issue to the applicant:-		
		(a)	one resident's permit for the leaving during the permitted hours in a parking place referred to in the Order Plans as Permit Holder Only, or Permit Holder or Pay and Display, or Permit Holder or Limited Waiting parking places, of the vehicle to which such resident's permit relates by the resident's Permit Holder or by any person using such vehicle with the consent of the resident's Permit Holder, other than a person to whom such vehicle has been let for hire or reward;		
	(4)		residents' permit will be issued to any resident of any private street or ate road		
Surre	nder, w	ithdra	awal and validity of resident's permits		
24.	(1)	Cou resi	esident's Permit Holder may surrender a resident's permit to the uncil or authorised agent at any time and shall surrender a dent's permit to the Council or authorised agent on the occurrence any one of the following events:		
		(a)	the resident's Permit Holder ceasing to be a resident;		
		(b)	the resident's Permit Holder ceasing to be the registered keeper of the vehicle in respect of which the resident's permit was issued;		
		(c)	the withdrawal of such resident's permit by the Council or authorised agent under the provisions of paragraph (2) of this Article;		
		(d)	the vehicle in respect of which such resident's permit was issued being adapted or used in such a manner that it is not a vehicle of the class specified in Article 4(1).		
	(2)	The Council or authorised agent may, by notice in writing served on the resident's Permit Holder by sending the same by the recorded delivery service to the resident's Permit Holder at the address shown by that person on the application for the resident's permit or at any other address believed to be that person's place of abode, withdraw a resident's permit if it appears to the Council or authorised agent that any of the events set out in paragraph (1)(a), (1)(b) or (1)(d) of this Article has occurred and the resident's Permit Holders shall surrender the permit to the Council or authorised agent within 48 hours of the receipt of the afore-mentioned notice.			

	(3)	Where a resident's permit is issued to any person upon receipt of a cheque and the cheque is subsequently dishonoured, the resident's permit shall cease to be of any effect and the Council or authorised agent shall, by notice served on the person to whom such resident's permit was issued, by sending the same by the recorded delivery service to him or her at the address shown by that person on the application for the resident's permit or at any other address believed to be that person's place of abode, require that person to surrender the resident's permit to the Council or authorised agent within 48 hours of the receipt of the afore-mentioned notice.			
	(4)	A resident's permit shall cease to be valid at the expiration of the period specified on it or on the occurrence of one or more of the events referred to in paragraph (1) of this Article, whichever is the sooner.			
Appli	cation f	or and issue of duplicate resident's permits			
25.	(1)	If a resident's permit is mutilated or accidentally defaced or the figures or particulars thereon have become illegible or the colour of the residents' permit has become altered by fading or otherwise, the resident's Permit Holder shall either surrender it to the Council or authorised agent or apply to the Council or authorised agent for the issue to them of a duplicate resident's permit and the Council or authorised agent, upon receipt of the resident's permit, shall issue a duplicate resident's permit, so marked, and upon such issue the resident's permit shall become invalid.			
	(2)	If a resident's permit is lost or destroyed, the resident's Permit Holders may apply to the Council or authorised agent for the issue to them of a duplicate resident's permit and the Council or authorised agent, upon being satisfied as to such loss or destruction, shall issue a duplicate resident's permit, so marked, and upon such issue the resident's permit shall become invalid.			
	(3)	The provisions of this Order shall apply to a duplicate resident's permit and an application for a duplicate resident's permit, as if it were a resident's permit or, as the case may be, an application for a resident's permit.			
Applic	ation fo	or and issue of business permits			
26.	(1)	A business user who uses a vehicle of the class specified in Article 4(I) that:-			
		(a) is essential to the operation of a business carried out at any premises the postal address of which is in a street or property within the controlled parking areas in Rother; and			
		(b) is used for the purchase or sale of goods or services or for delivering goods or providing a service, in connection with that business –			

	per on incl sup	y apply to the Council or authorised agent for the issue of a business mit in respect of that vehicle and any such application shall be made a form obtainable from the Council or authorised agent and shall lude the particulars and information required by such form to be oplied and shall be accompanied by the remittance of the relevant arge specified in Schedule G3.		
(2)	On receipt of an application for a business permit or after the issue of a business permit, the Council or authorised agent may at any time require an applicant for a business permit or a business Permit Holder, as the case may be, to produce to an officer of the Council or a representative of the authorised agent:-			
	(a)	in respect of any application, such evidence as they may reasonably call for to verify the details of that application; or		
	(b)	in respect of any business permit that has been issued, such evidence as they may reasonably call for to verify that the business permit is valid.		
(3)	on r auth usei and	receipt of an application made under the provisions of this Article and eceipt of the charge specified in Schedule G3, the Council or norised agent, upon being satisfied that the applicant is a business r and uses the vehicle in respect of which the application is made the vehicle is of the class specified in Article 4(1), shall issue to the licant:-		
	(a)	one business permit for the leaving during the permitted hours in a parking place referred to in the Order Plans as Permit Holder Only, or Permit Holder or Pay and Display, of the vehicle to which such business permit relates, by the business Permit Holders or by any person using such vehicle with the consent of the business Permit Holders, other than a person to whom such vehicle has been let for hire or reward.		
Surrender, wi	thdra	wal and validity of business permits		
27. (1)	A business Permit Holder may surrender a business permit to the Council or authorised agent at any time and shall surrender a business permit to the Council or authorised agent on the occurrence of any one of the following events:			
	(a)	the business Permit Holder ceasing to be a business user;		
	(b)	the business Permit Holder ceasing to be the user of the vehicle in respect of which the business permit was issued;		
	(c)	the withdrawal of such business permit by the Council or authorised agent under the provisions of paragraph (2) of this Article;		
	(d)	the vehicle in respect of which such business permit was issued being adapted or used in such a manner that it is not a vehicle of the		

	(3)	The provisions of this Order shall apply to a duplicate business permit and an application for a duplicate business permit, as if it were a business permit or, as the case may be, an application for a business permit.
	(2)	If a business permit is lost or destroyed, the business Permit Holders may apply to the Council or authorised agent for the issue to them of a duplicate business permit and the Council or authorised agent, upon being satisfied as to such loss or destruction, shall issue a duplicate business permit, so marked, and upon such issue the business permit shall become invalid.
28.	(1)	If a business permit is mutilated or accidentally defaced or the figures or particulars thereon have become illegible or the colour of the business permit has become altered by fading or otherwise, the business Permit Holder shall either surrender it to the Council or authorised agent or apply to the Council or authorised agent for the issue to them of a duplicate business permit and the Council or authorised agent, upon receipt of the business permit, shall issue a duplicate business permit, so marked, and upon such issue the business permit shall become invalid.
Applica	tion fo	to in paragraph (1) of this Article, whichever is the sooner.
	(4)	A business permit shall cease to be valid at the expiration of the period specified on it or on the occurrence of one or more of the events referred to in percentation (1) of this Article, whichever is the second
	(3)	Where a business permit is issued to any person upon receipt of a cheque and the cheque is subsequently dishonoured, the business permit shall cease to be of any effect and the Council or authorised agent shall, by notice served on the person to whom such business permit was issued, by sending the same by the recorded delivery service to him or her at the address shown by that person on the application for the business permit or at any other address believed to be that person's place of abode or business, require that person to surrender the business permit to the Council or authorised agent within 48 hours of the receipt of the afore-mentioned notice.
	(2)	The Council or authorised agent may, by notice in writing served on the business Permit Holder by sending the same by the recorded delivery service to the business Permit Holder at the address shown by that person on the application for the business permit or at any other address believed to be that person's place of abode or business, withdraw a business permit if it appears to the Council or authorised agent that any of the events set out in paragraph (1)(a), (1)(b) or (1)(d) of this Article has occurred and the business Permit Holders shall surrender the permit to the Council or authorised agent within 48 hours of the receipt of the afore-mentioned notice.
		(e) the issue of a duplicate business permit by the Council or authorised agent under the provisions of Article 28.

29.	(1)	An employer, hotelier or resident may apply to the Council or authorised agent for the issue of a day permit for use by either a concessionaire, health care worker, hotel guest, resident's visitor or tradesperson, as the case may be, in respect of a vehicle of the class specified in Article 4(1) being used by that person and any such application shall be made on a form obtainable from the Council or authorised agent and shall include the particulars and information required by such form to be supplied and shall be accompanied by the remittance of the relevant charge specified in Schedule G4. Providing that the quota of day permits issued to either a concessionaire, health care worker, hotel guest, resident's visitor or tradesperson, that the Council may from time to time resolve to limit, has not been exceeded.		
	(2)	On receipt of an application made under the provisions of this Article and of the relevant charge specified in Schedule G4 and on being satisfied that the applicant is either a concessionaire, health care worker, hotel guest, resident's visitor or tradesperson and that they satisfy the Council's criteria, the Council or authorised agent shall issue to the applicant a book of ten appropriate day permits, or in the case of a tradesperson, a book of five day permits, for the leaving during the permitted hours in a parking place referred to in the Order Plans as Permit Holder Only, or Permit Holder or Pay and Display parking places inclusive of vehicles of the class specified in Article 4(1):_		
		Provided that the Council or authorised agent shall not issue more than the quota of day permits that the Council may from time to time resolve to supply.		
	(3)	The Council may at any time require an applicant for day permits to produce to an officer of the Council or the authorised agent such evidence in respect of an application for day permits as they may reasonably require to verify any particulars or information given to them or in respect of any day permits issued by them as they may reasonably call for to verify that the day permits are valid.		
	(4)	A day permit shall be valid during the permitted hours from the beginning of the day on which it is first validated by the day Permit Holder until 10 a.m. on the following day.		
Surrer	ıder, wi	thdrawal and validity of day permits		
30.	 (1) An employer, hotelier or resident may surrender a day permit to Council or authorised agent at any time and shall surrender a d to the Council or authorised agent on ceasing to be either a concessionaire, health care worker, hotel guest, resident's visito tradesperson. 			

	(2)	day to t apj per Co Per aut	e Council or authorised agent may, by notice in writing served on the y Permit Holder by sending the same by the recorded delivery service the day Permit Holder at the address shown by that person on the oblication for the day permit or at any other address believed to be that rson's place of abode, withdraw all day permits if it appears to the uncil or authorised agent that the person has ceased to be a day rmit Holder and they shall surrender the permits to the Council or thorised agent within 48 hours of the receipt of the afore-mentioned ice.			
Refun	ds of c	harge	es paid for resident's permits and business permits			
31.	A resident's Permit Holder or a business Permit Holder who surrenders a resident's permit or a business permit respectively to the Council or authorised agent, shall be entitled to a refund of the charge paid or part of the charge paid, in accordance with the provisions set out in Schedule G6.					
Restri	ction o	n the	removal of permits			
32.	disp drive	Where a resident's permit, a business permit or a day permit has been displayed in accordance with the provisions of Article 5, no person not being the driver of the vehicle shall remove that permit unless authorised to do so by the driver of the vehicle:				
	polic purs	Provided that nothing in this Article shall apply to a civil enforcement officer or a police constable in uniform or any other person removing the vehicle in pursuance of an arrangement made under regulations in pursuance of powers contained in sections 99, 100 and 101 of the Road Traffic Regulation Act 1984.				
Form o	of Perm	nits				
33.	(1) A resident's permit or a business permit shall be in writing and shall include the following particulars:-					
		(a)	the registration mark of the vehicle in respect of which the permit has been issued;			
		(b)	the period during which the permit shall remain valid, subject to the provisions of Article 24(4) or 27(4), as the case may be;			
		(c)	an indication that the permit has been issued by the Council or authorised agent; and			
		(d)	an indication of the parking sub-zone or sub-zones within which the permit is valid.			
Clamp	ing, mo	oving	and removal of a vehicle			

34.	(a)	When a persistent evader is identified in a parking place, a person authorised on behalf of the Council may clamp the vehicle. The owner is responsible for the payment of the clamping fees before their vehicle will be released. If the vehicle is in contravention at the time it is identified and a PCN is issued, this must also be paid before the vehicle is released.
	(b)	When a contravention of this Order has occurred or a persistent evader is identified, a person authorised on behalf of the Council may move the vehicle to a different position within that parking place so that it complies with the provisions of this Order, or remove the vehicle completely from the parking place.
	(c)	Any person authorised by the Council for moving or removal of vehicles in a parking place may do so by any manner they think necessary and when removing a vehicle from a parking place, will make sure the vehicle is stored securely until such time as the owner claims the vehicle. The owner is responsible for the payment of any removal and storage charges before their car will be released.

The East Sussex (Rother District)

(Parking Places, Waiting, No Stopping, and Loading Restrictions) Traffic Regulation Order 2020

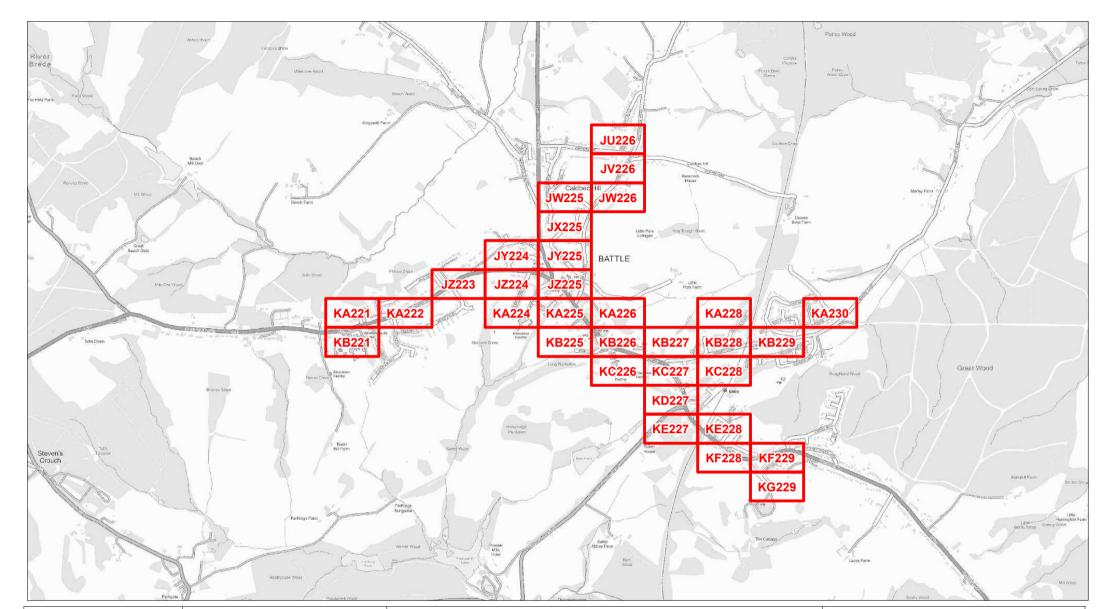
The Order Plans

List of Order Plans

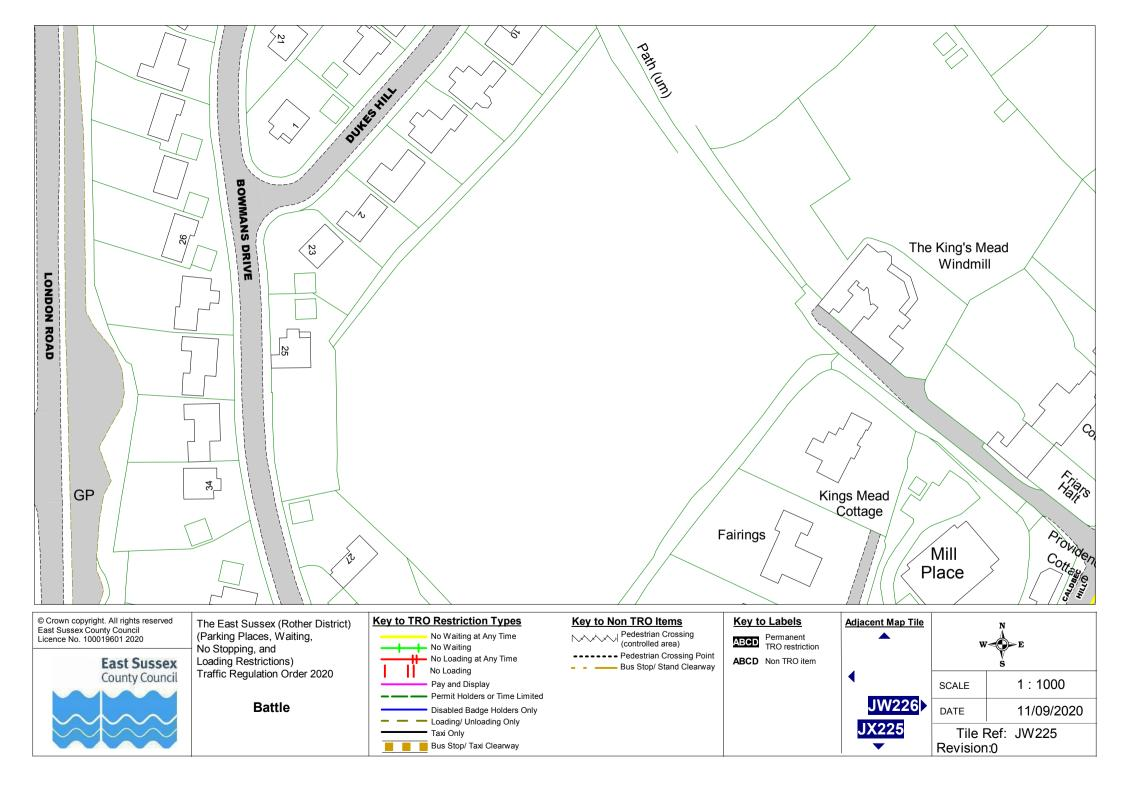
- Battle Overview
- Battle map tiles
- Battle Permit Zone
- Battle Changing Areas
- Bexhill Outer Overview
- Bexhill Outer map tiles
- Bexhill Central Overview
- Bexhill Central map tiles
- Bexhill Permit Zones
- Bexhill Outer Changing Areas
- Bodiam Overview
- Bodiam map tiles
- Broad Oak Overview
- Broad Oak map tiles
- Burwash Overview
- Burwash map tiles
- Camber Overview
- Camber map tiles
- Catsfield Overview
- Catsfield map tiles
- Crowhurst Overview
- Crowhurst map tiles
- Dallington Overview

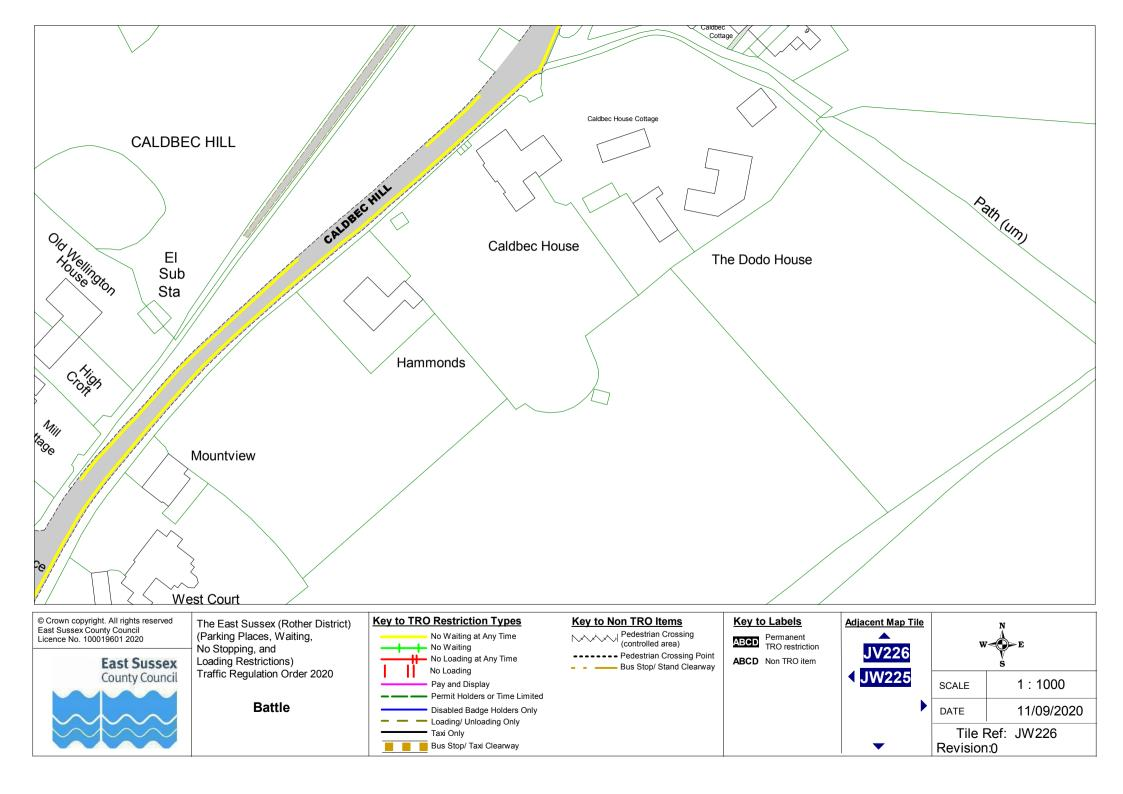
- Dallington map tiles
- Etchingham Overview
- Etchingham map tile
- Flimwell Overview
- Flimwell map tiles
- Houghton Green
- Houghton Green map tiles
- Icklesham Overview
- Icklesham map tiles
- Netherfield Overview
- Netherfield map tiles
- Northiam Overview
- Northiam map tiles
- Peasmarsh Overview
- Peasmarsh map tiles
- Robertsbridge Overview
- Robertsbridge map tiles
- Rye & Rye Harbour Overview
- Rye & Rye Harbour map tiles
- Rye & Rye Harbour Permit Zones
- Rye & Rye Harbour Changing Areas
- Rye & Rye Harbour No Loading/ Unloading Mon to Sun 11am – 3pm by Heavy Commercial Vehicles

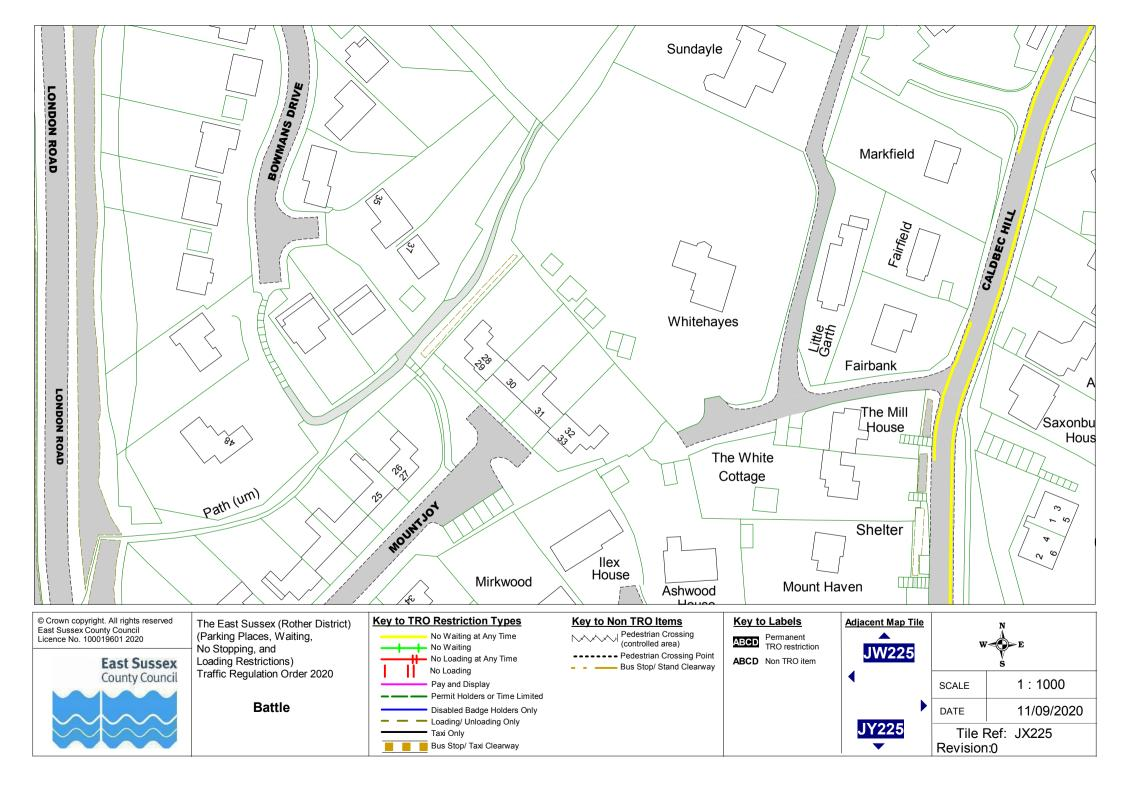
- Sedlescombe Overview
- Sedlescombe map tiles
- Westfield Overview
- Westfield map tiles
- Winchelsea and Winchelsea Beach Overview
- Winchelsea and Winchelsea Beach Westfield map tiles
- Index of roads within titles

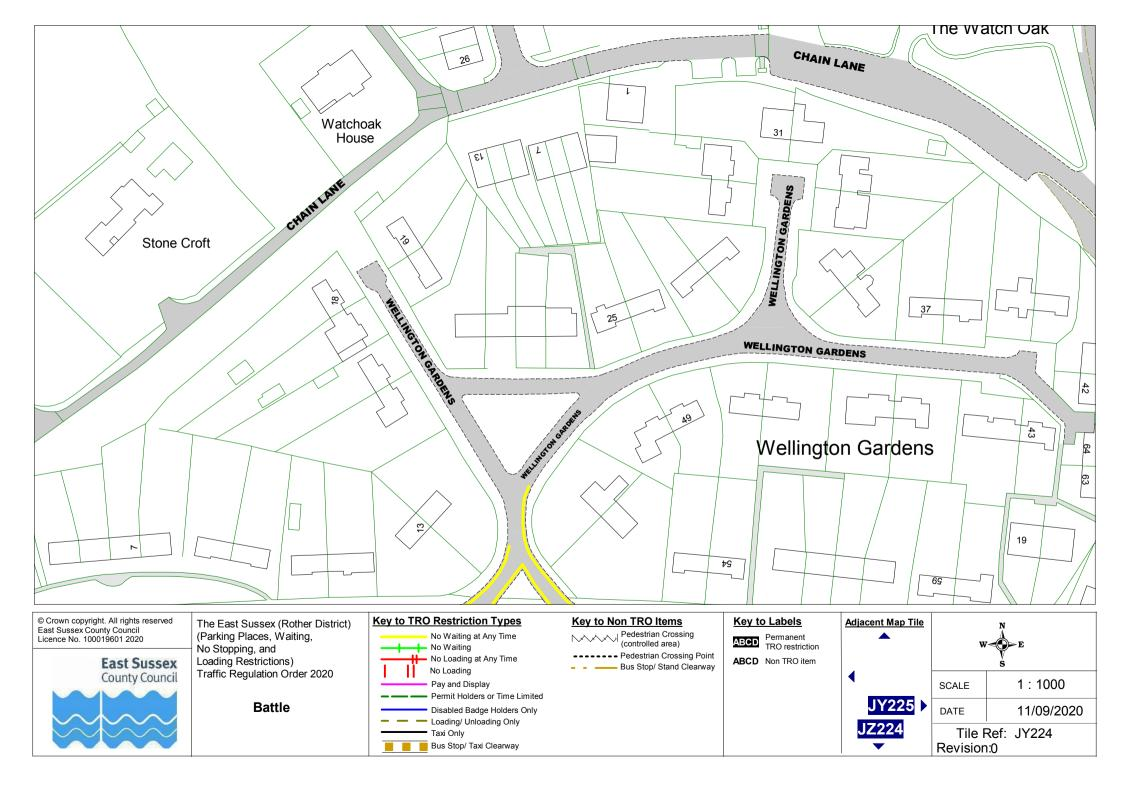


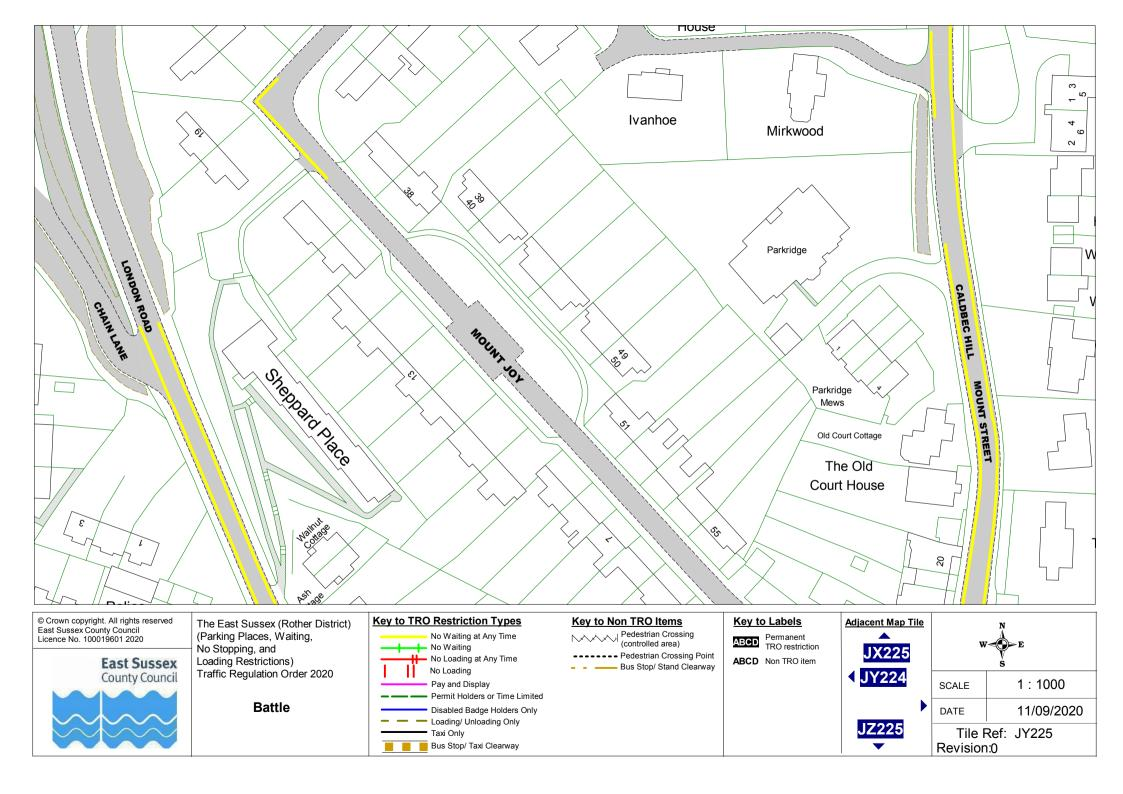
East Sussex County Council	The East Sussex (Rother District) (Parking Places, Waiting, No Stopping, and Loading Restrictions) Traffic Regulation Order 2020	Locations of Parking and Waiting	W E S		
		LR000 Tile Ref		SCALE	1:20000
	Battle			DATE	11/09/2020
	Overview		© Crown copyright. All rights reserved East Sussex County Council Licence No. 100019601 2020	Tile Ref: Overviev	v Revision: 0

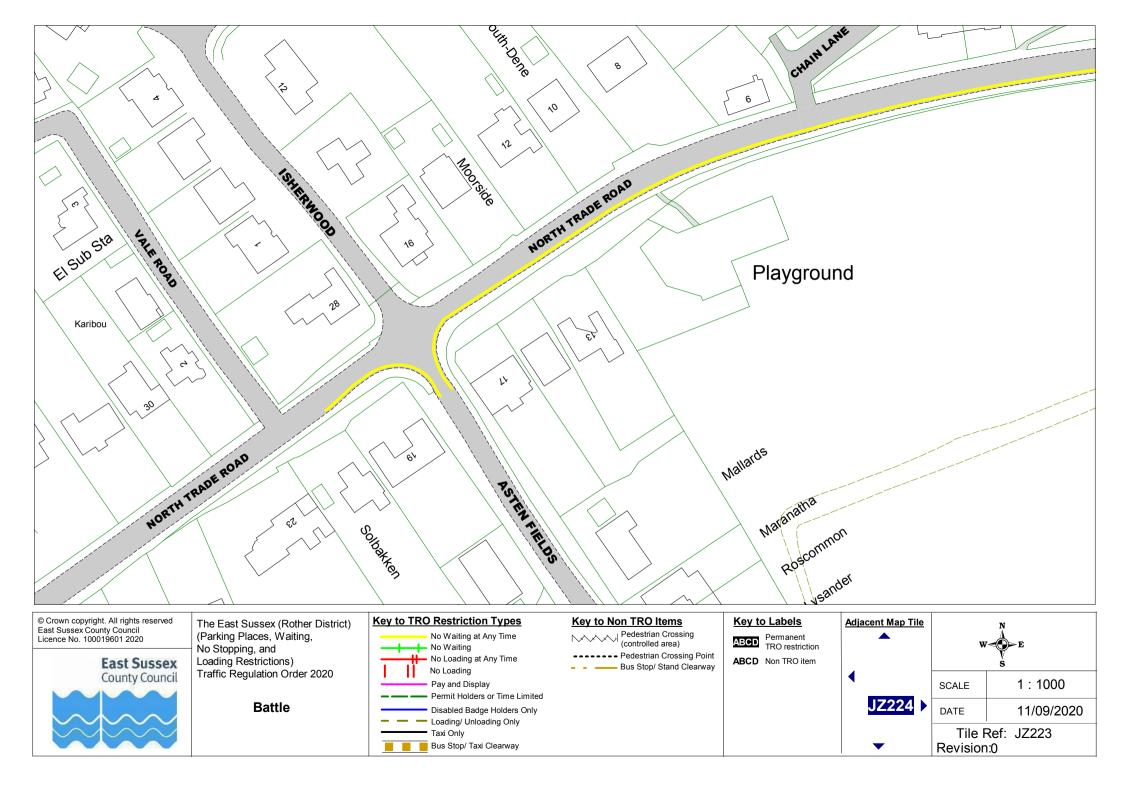


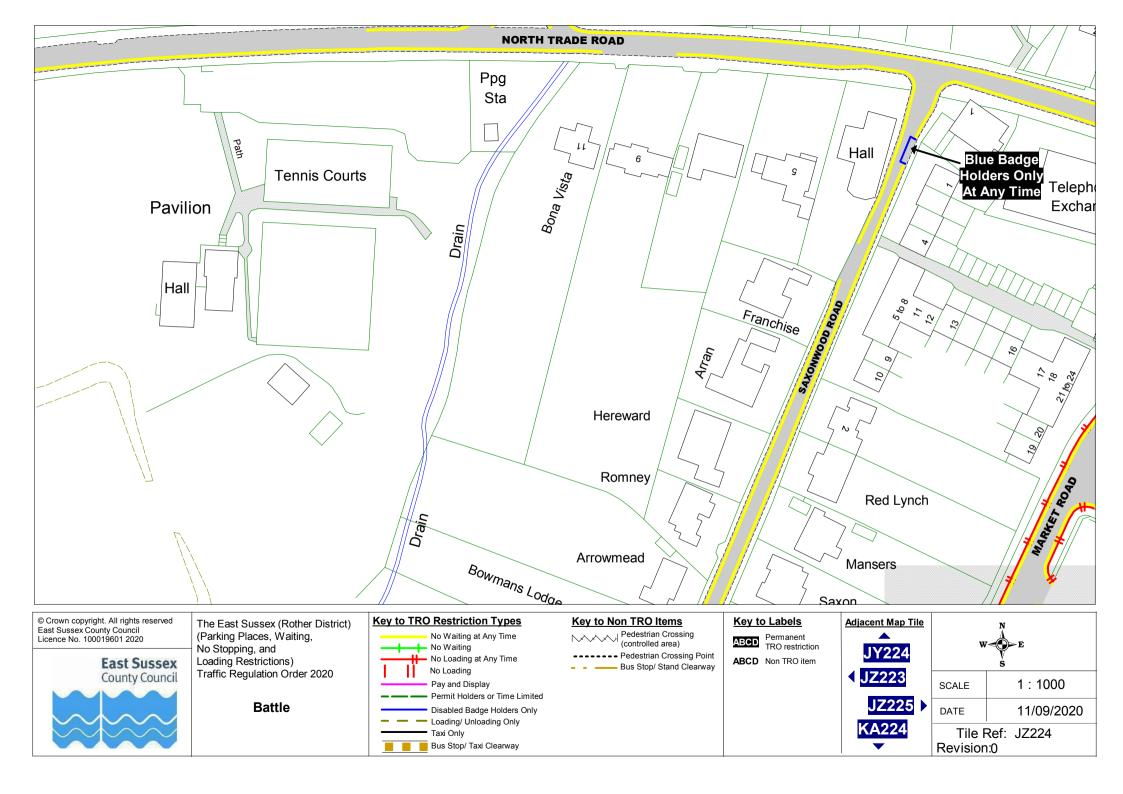


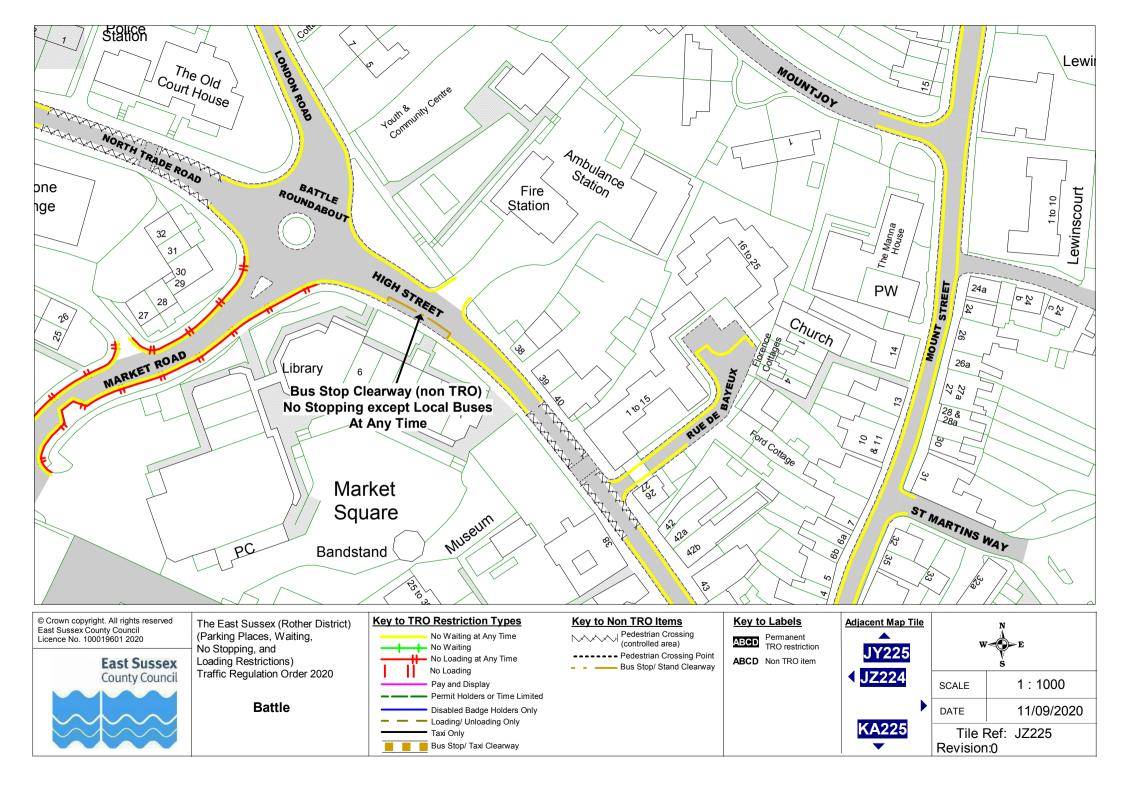


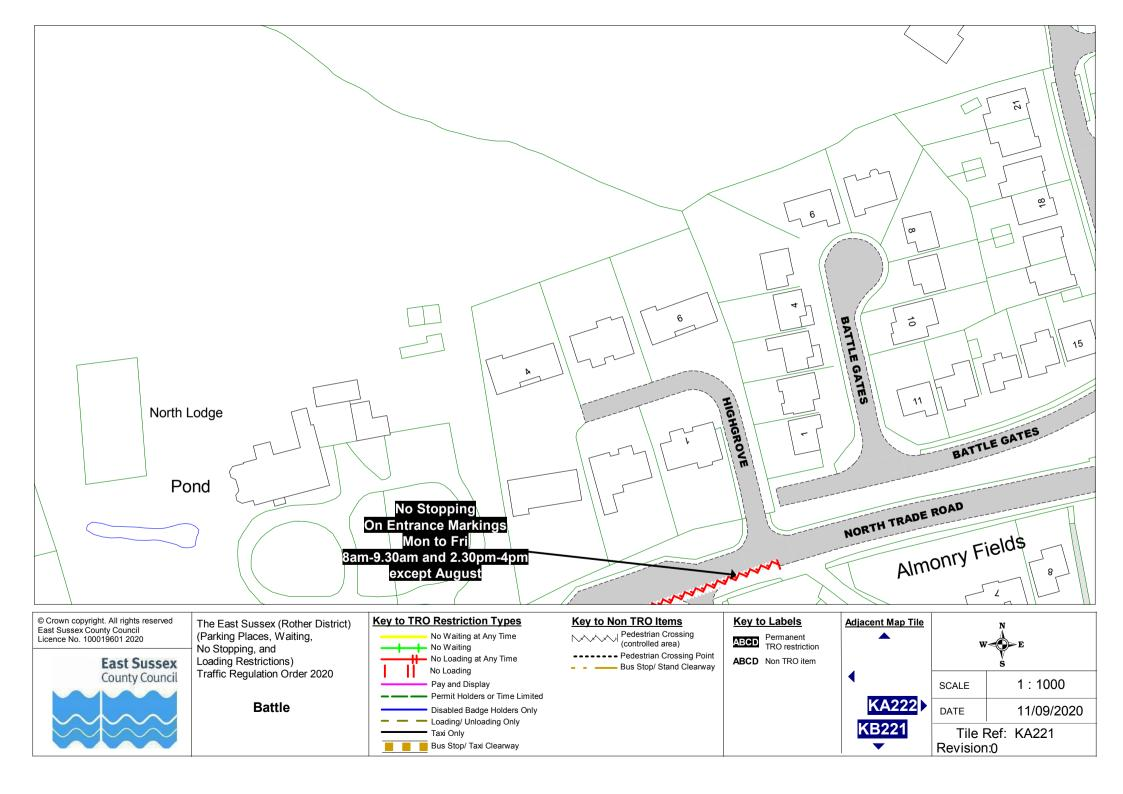


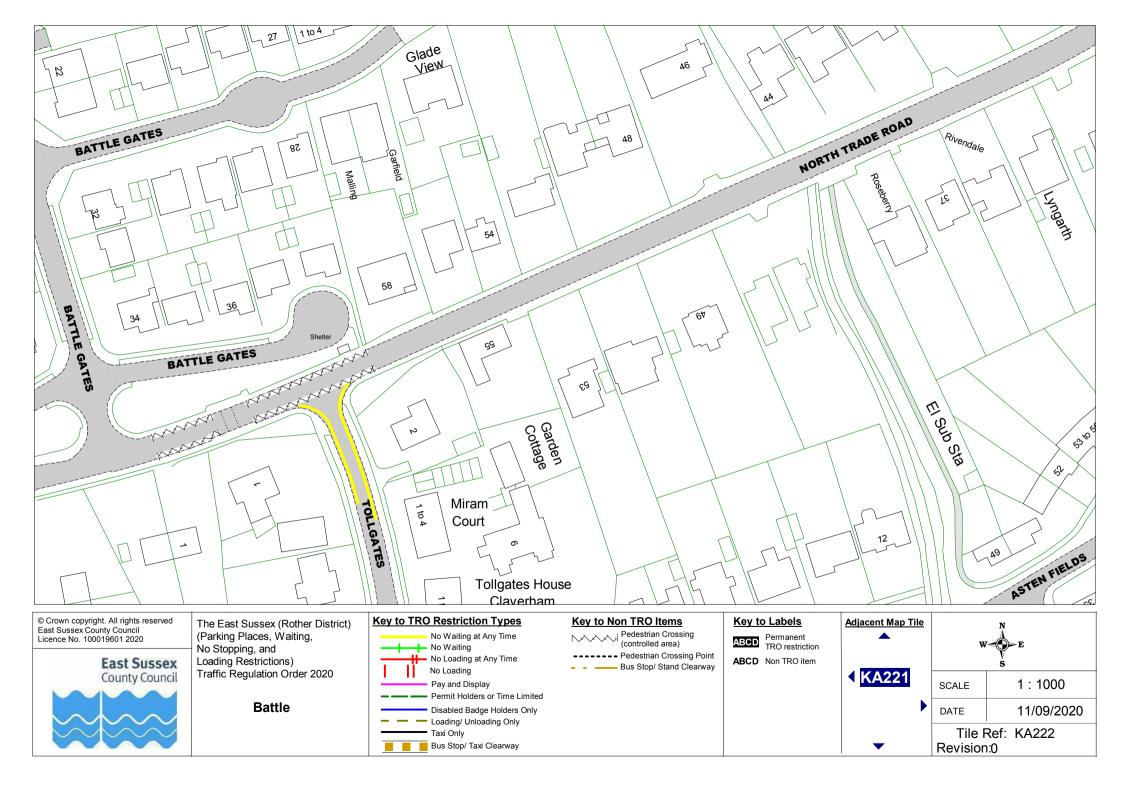


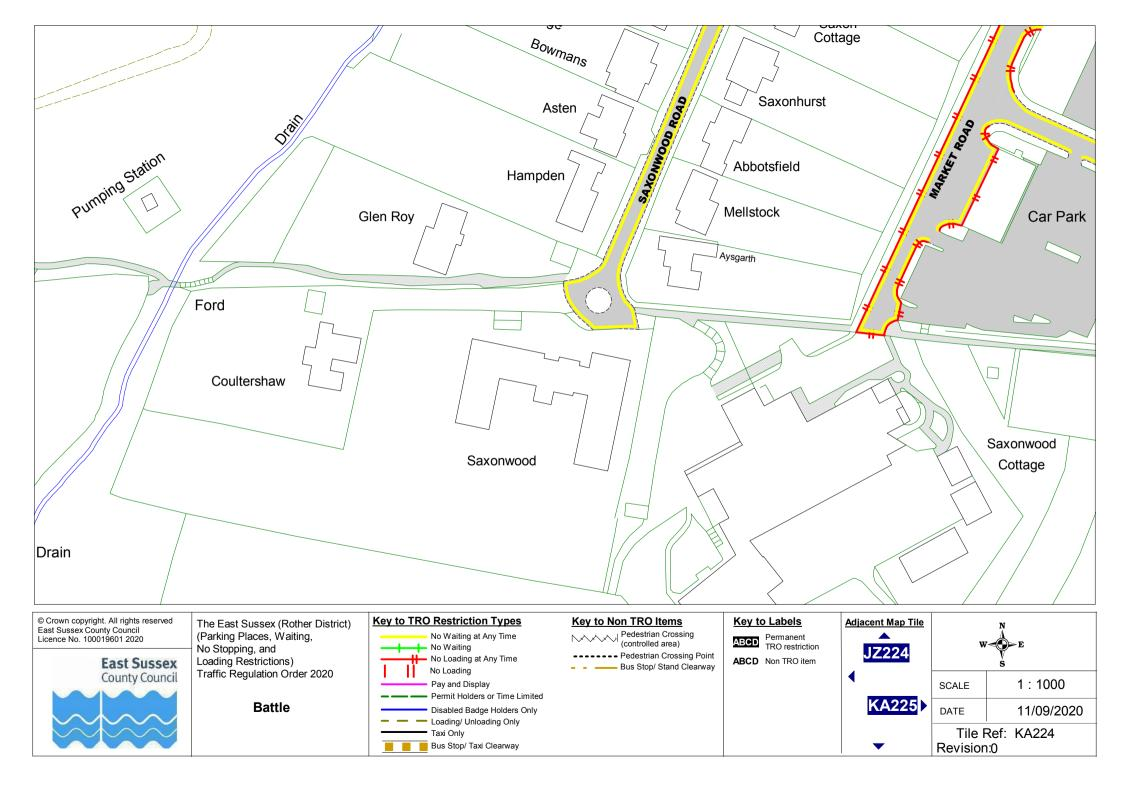


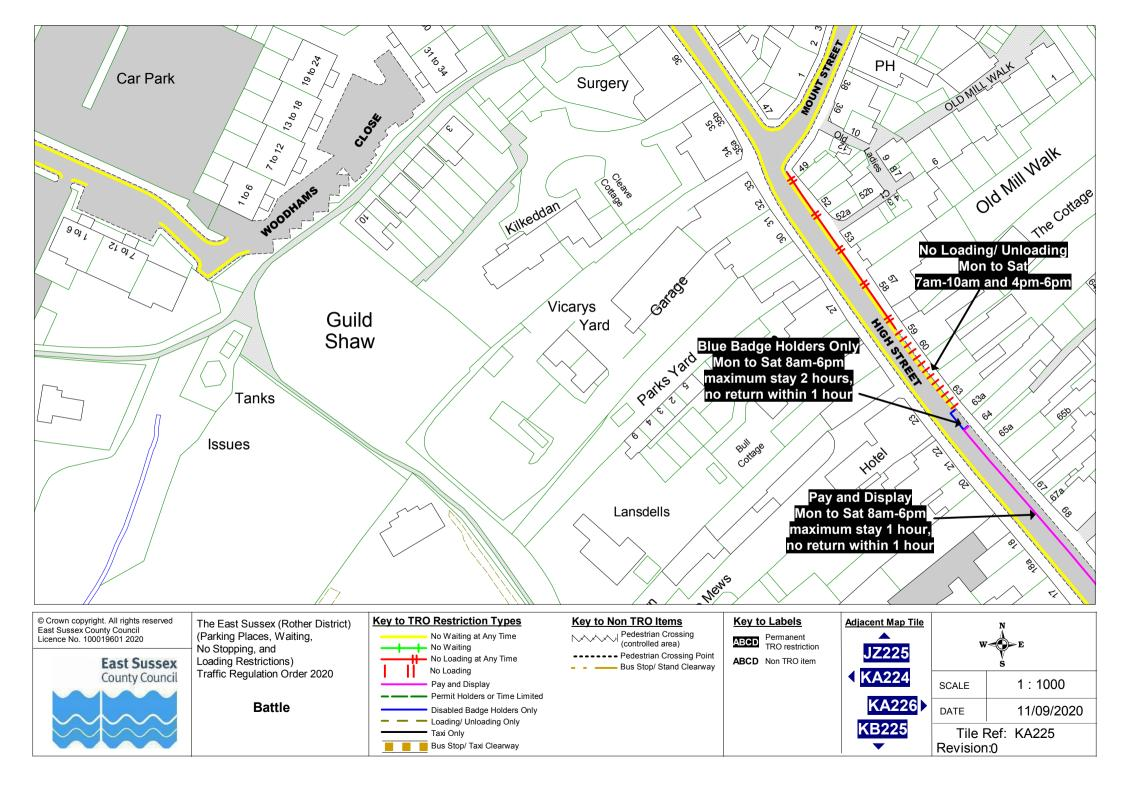


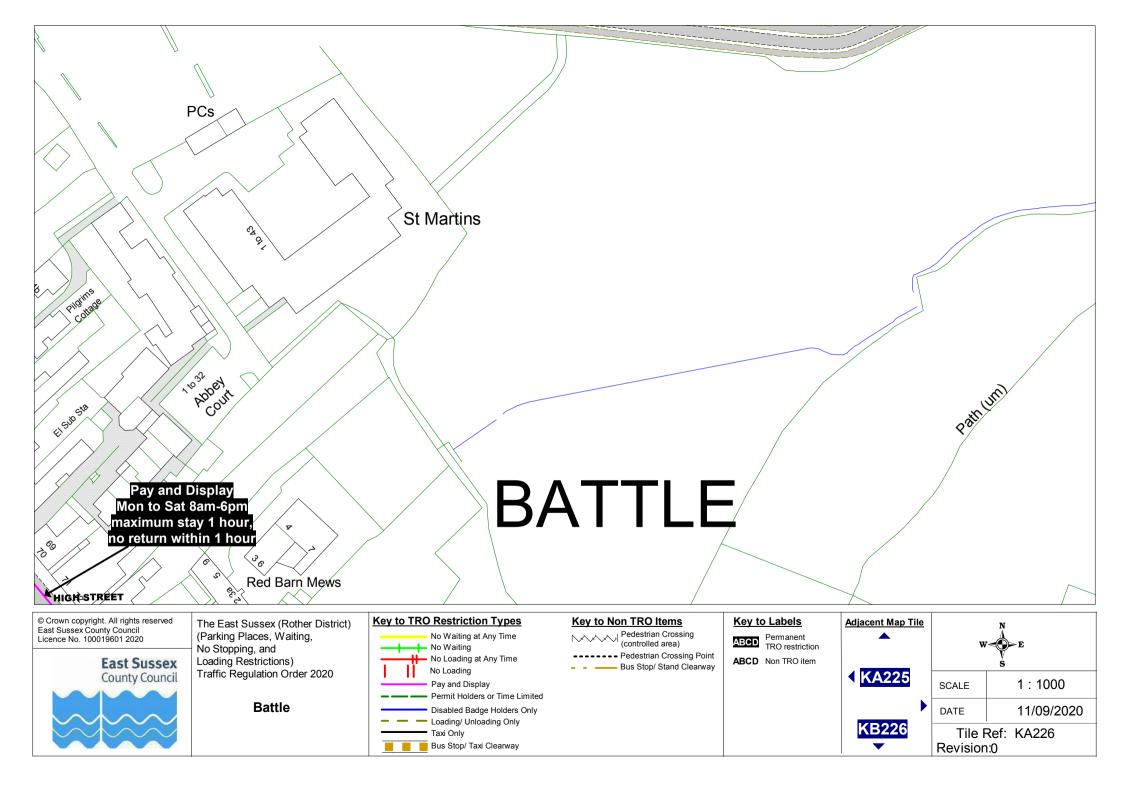


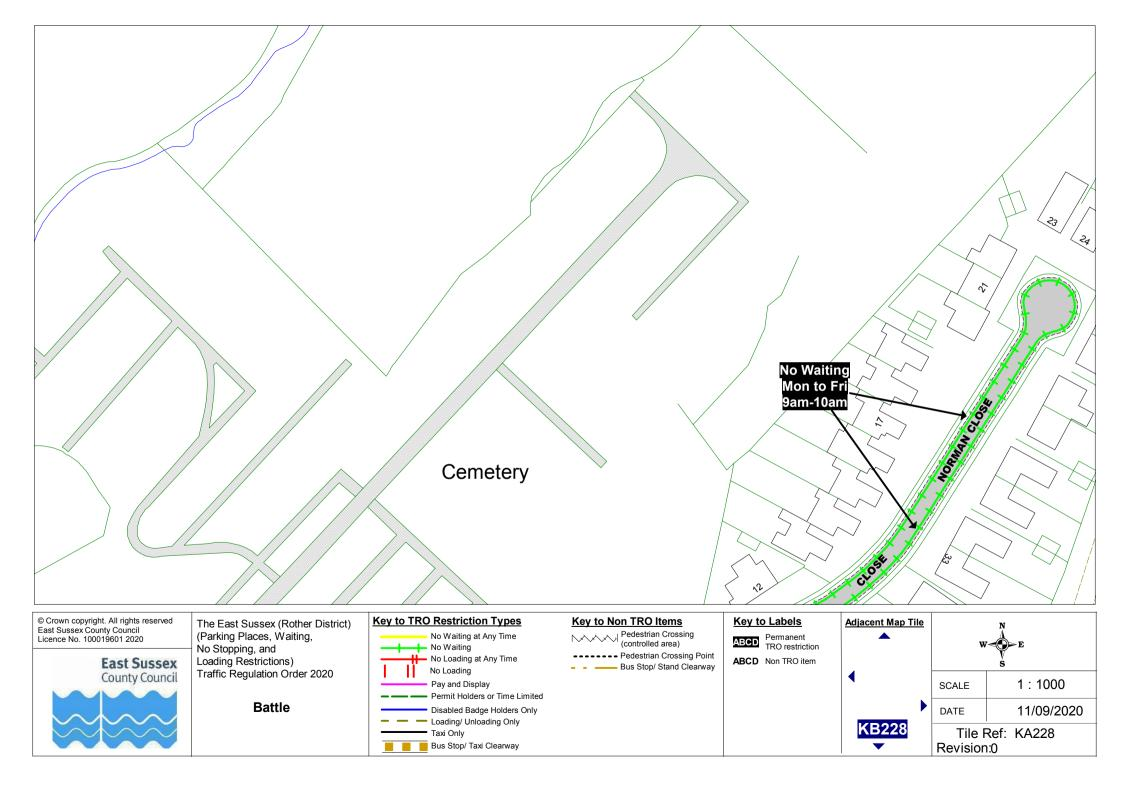


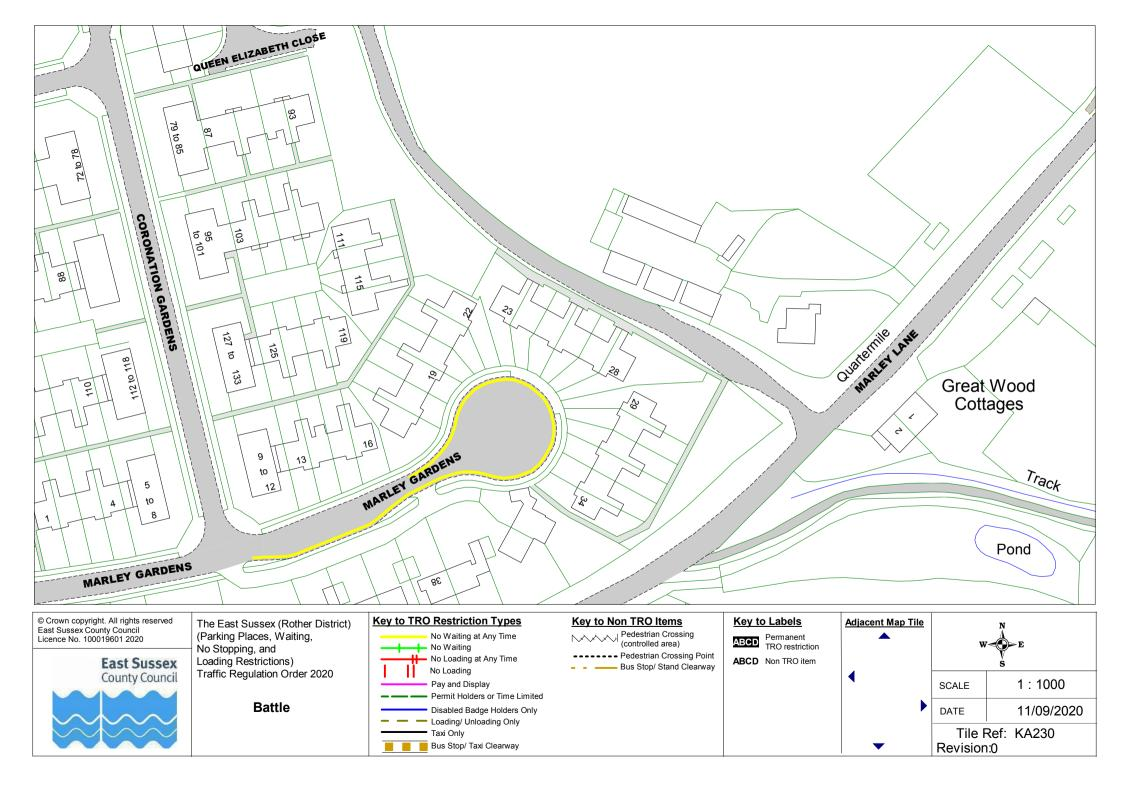


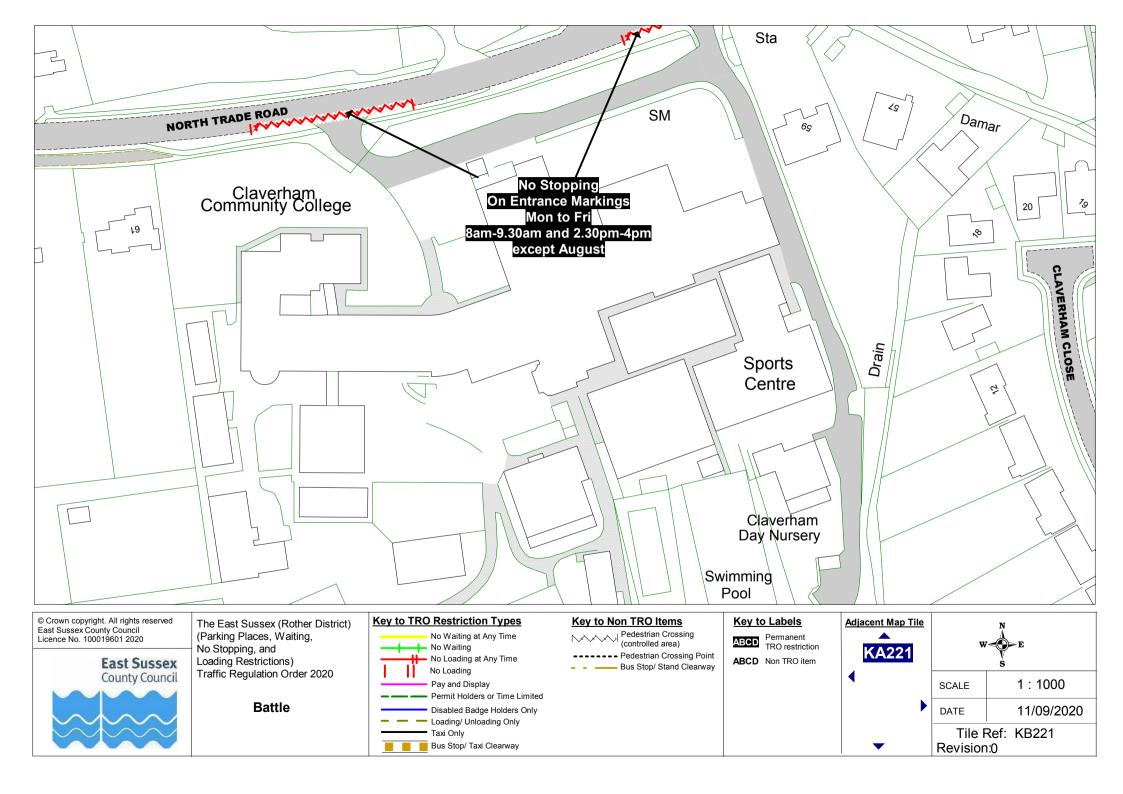


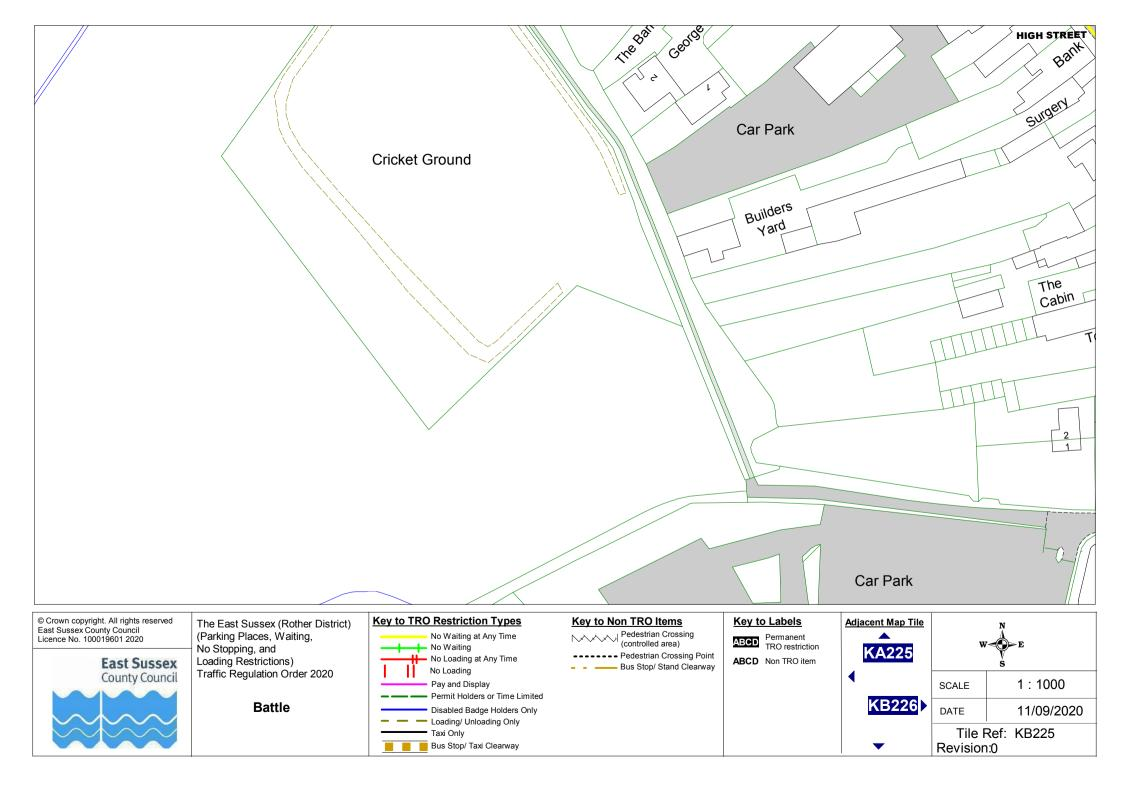


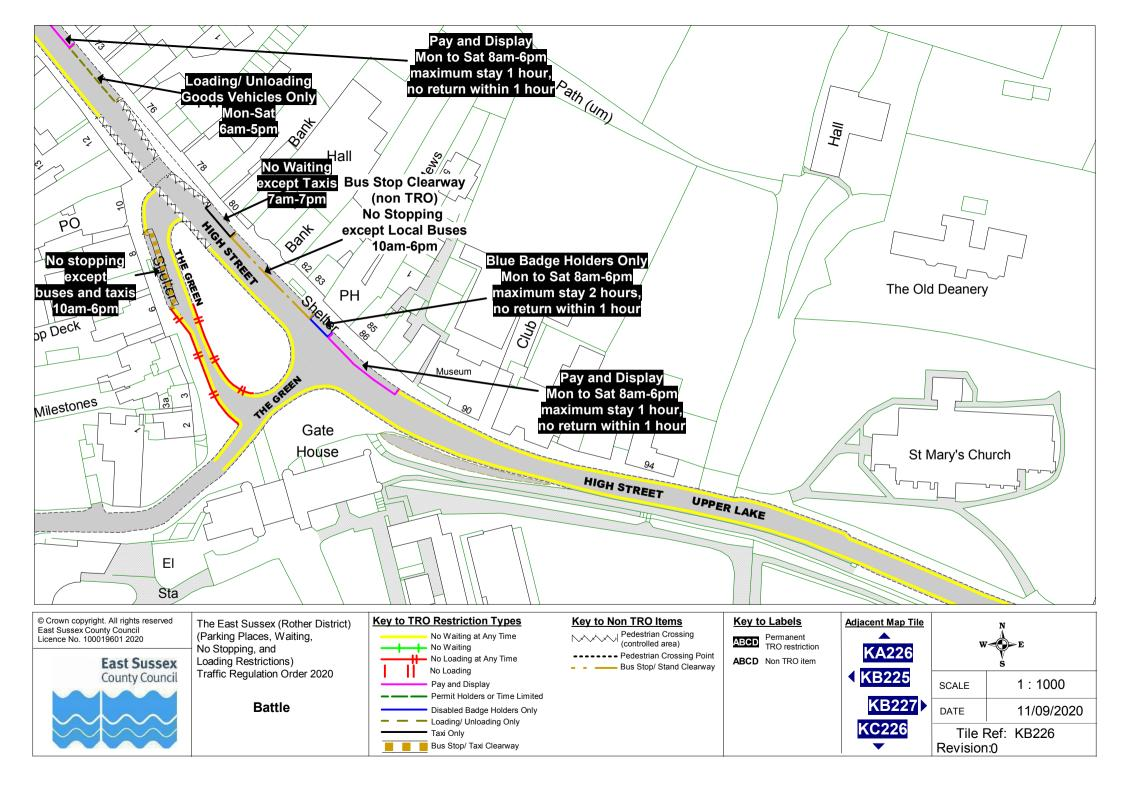


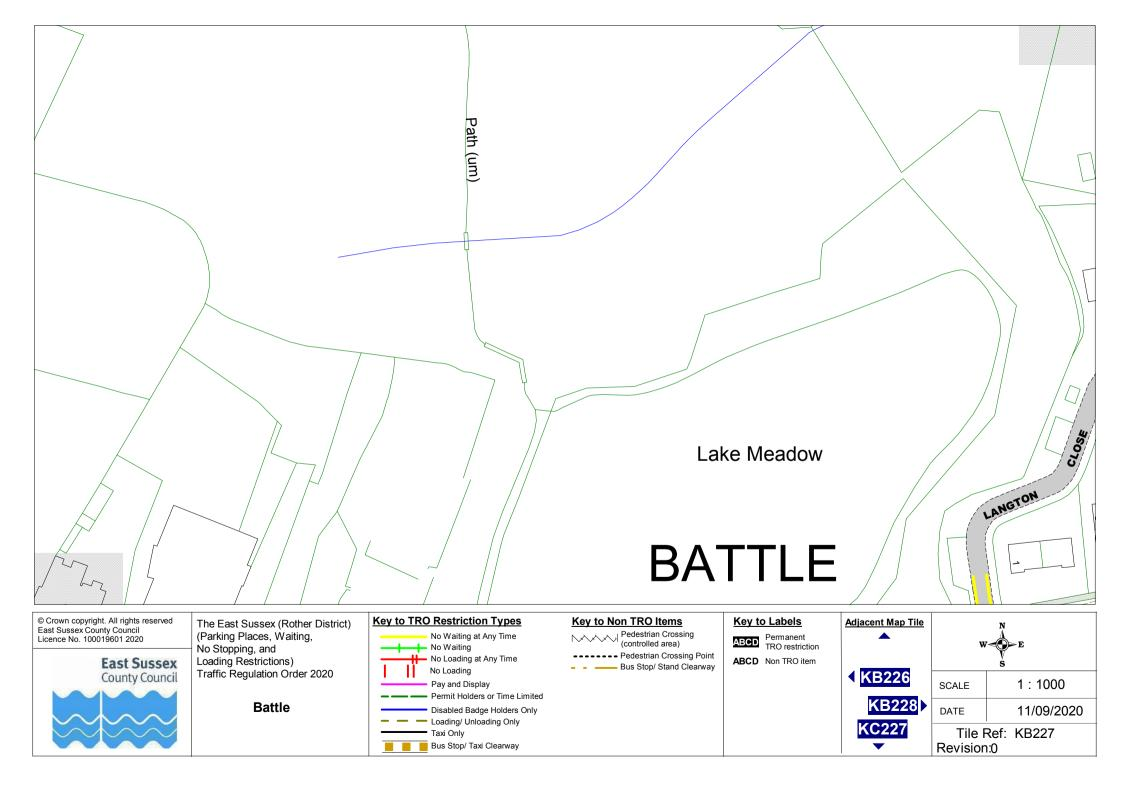


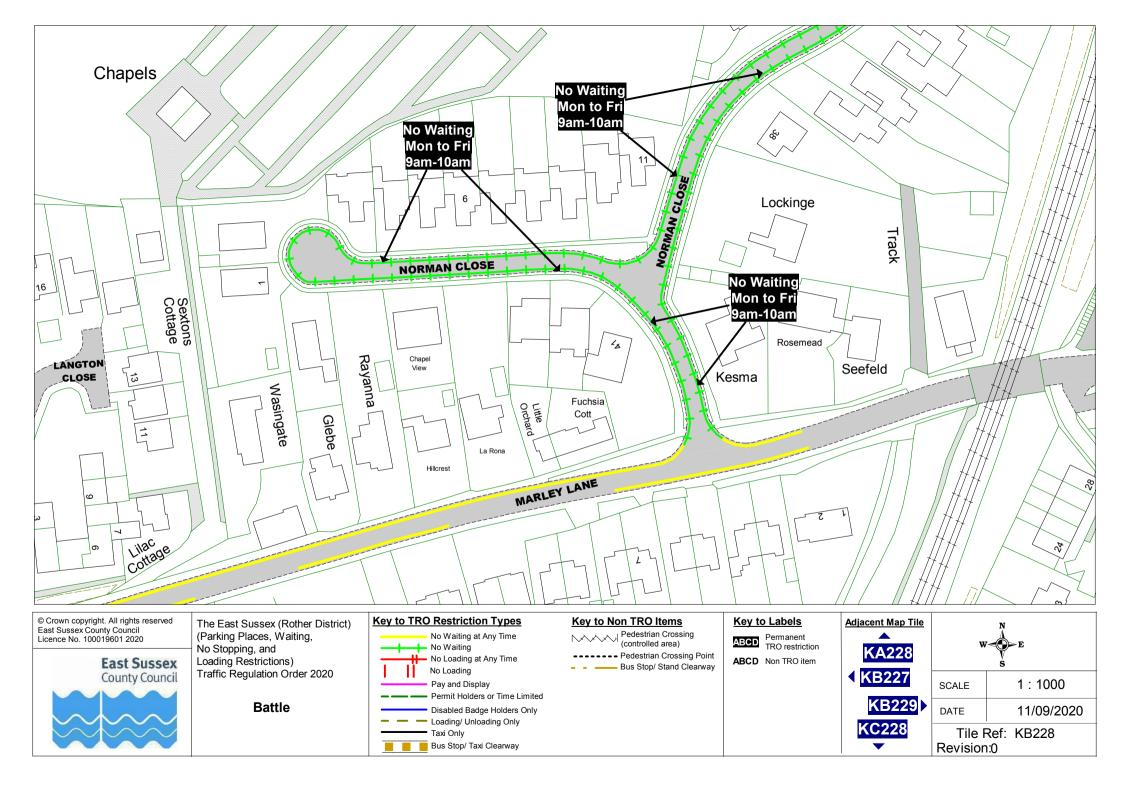


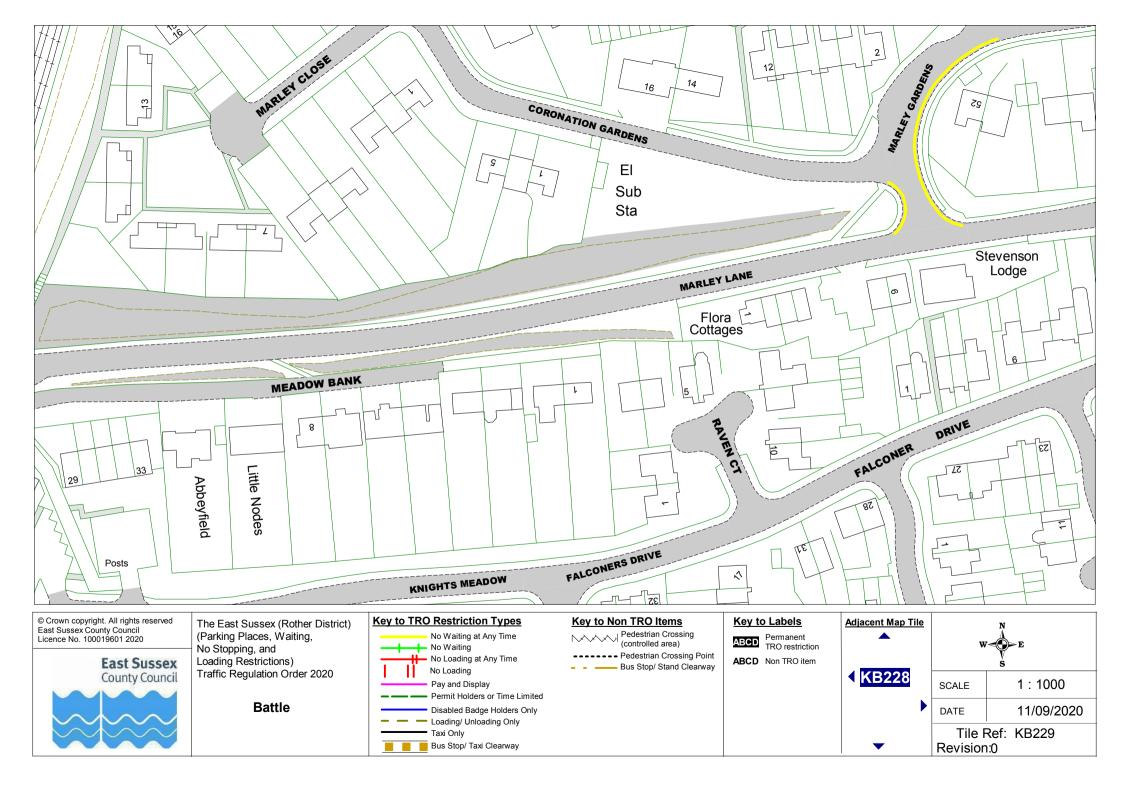


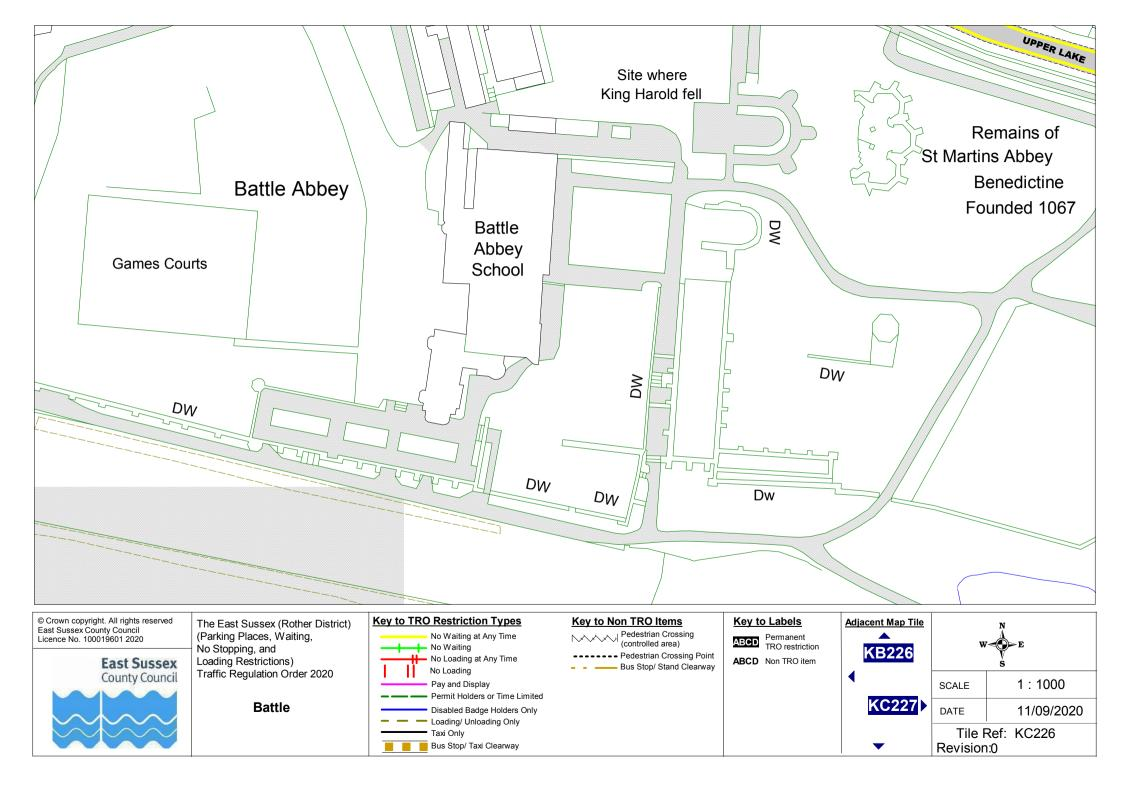


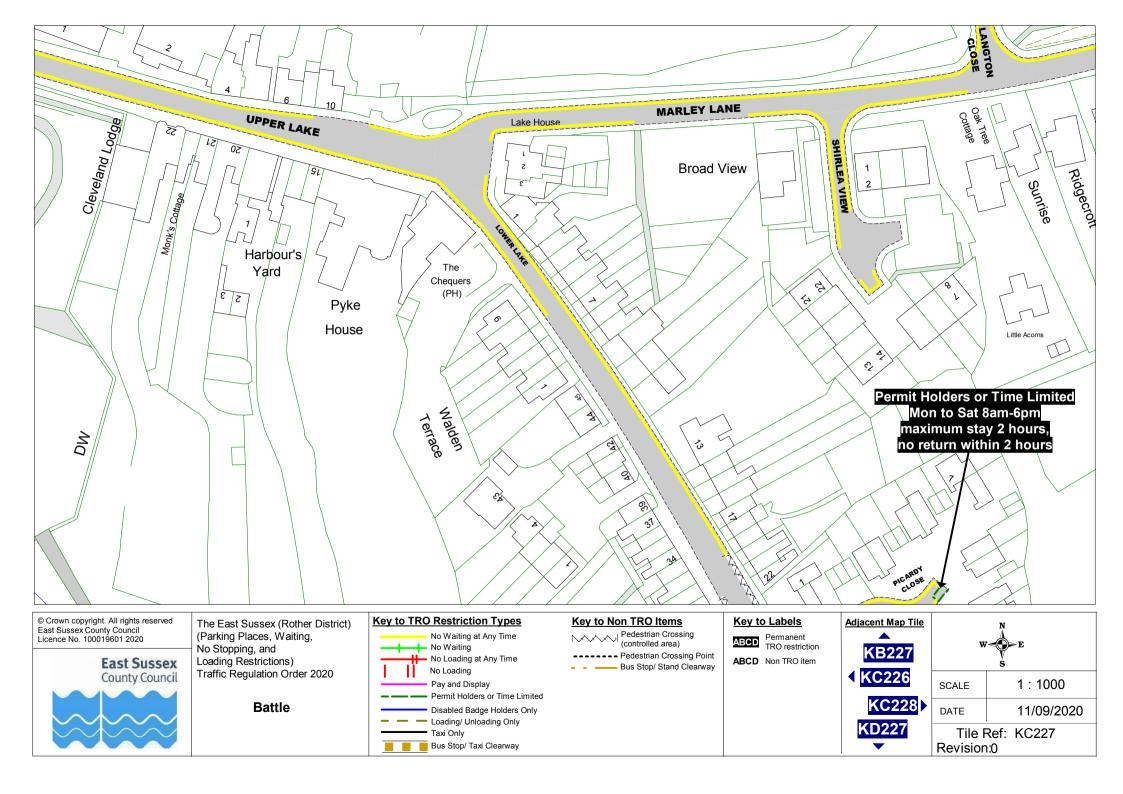


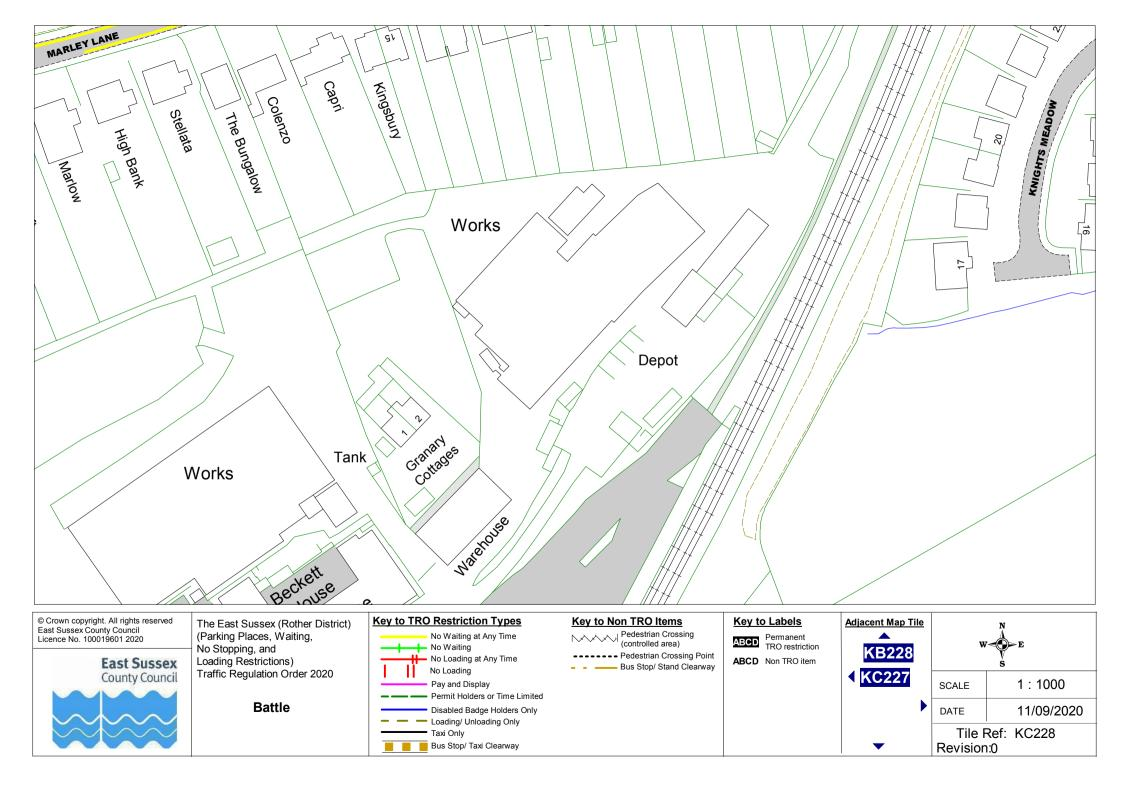


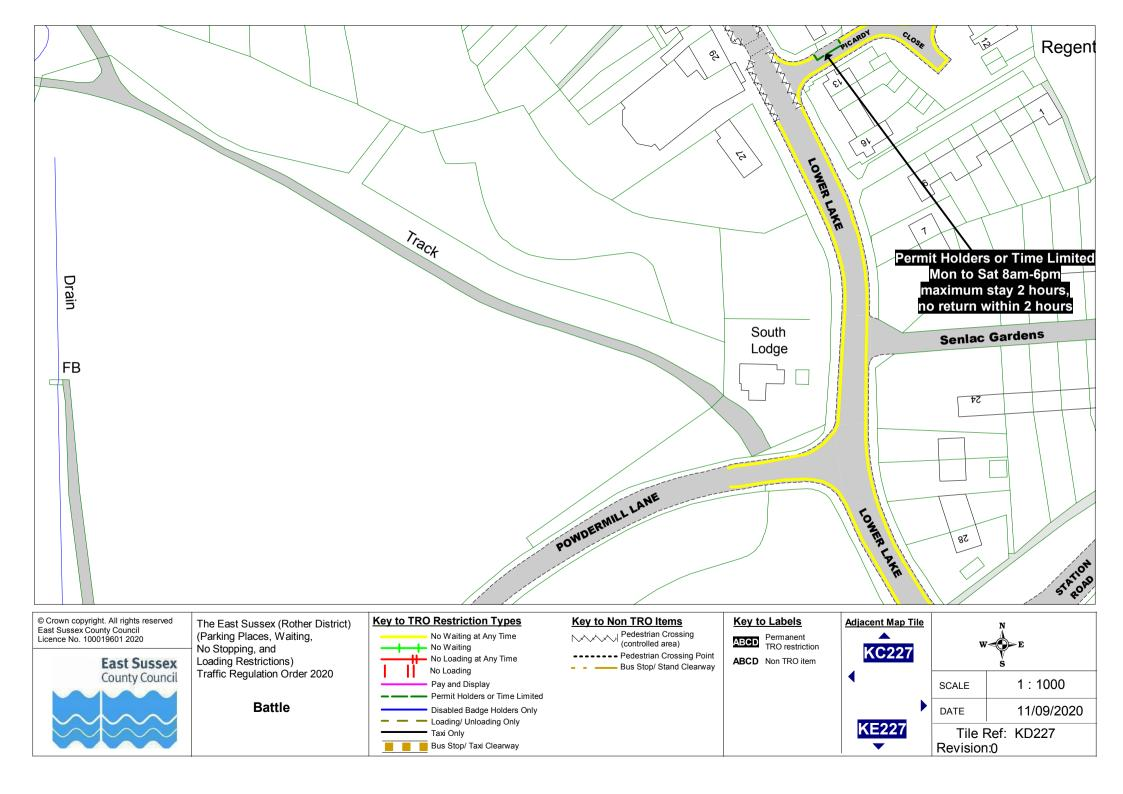


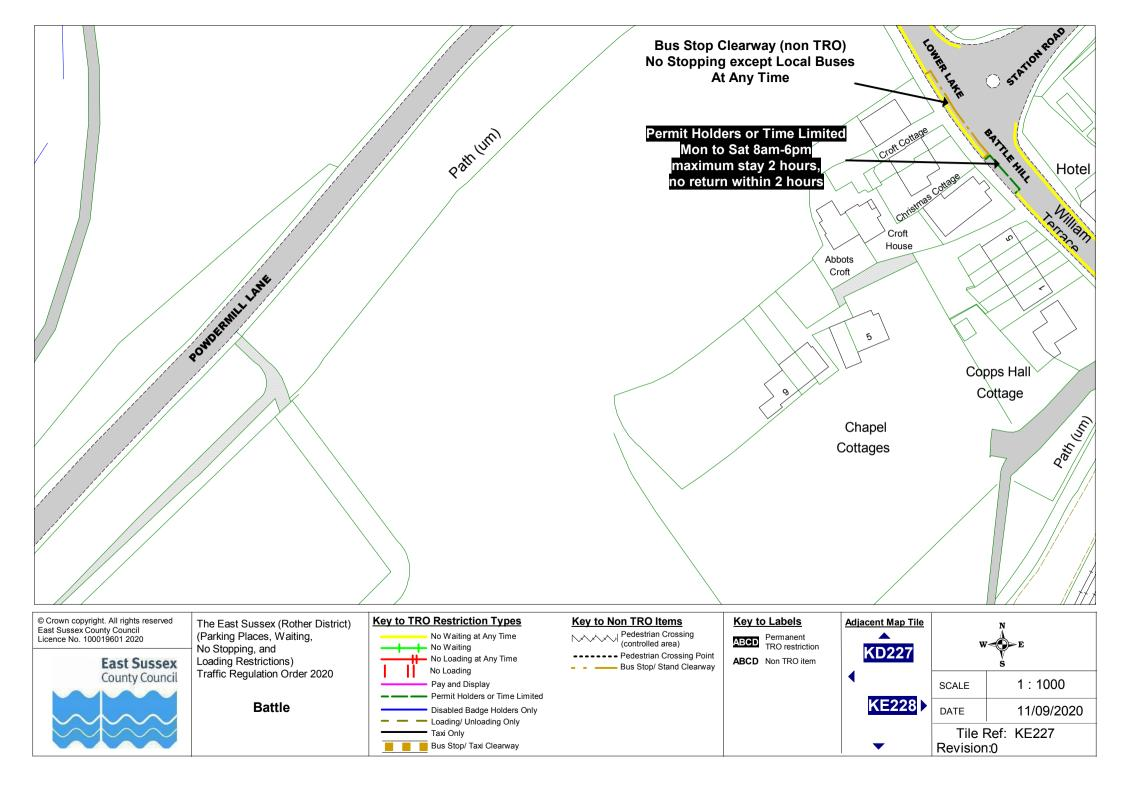


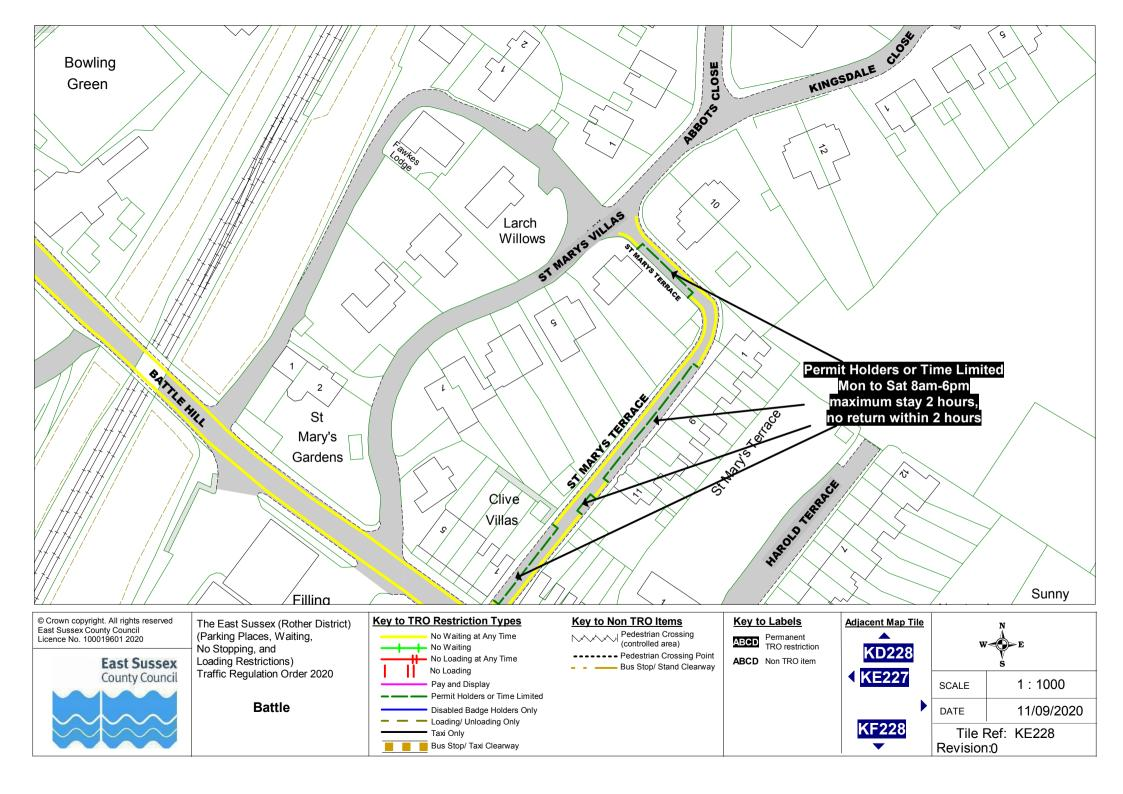


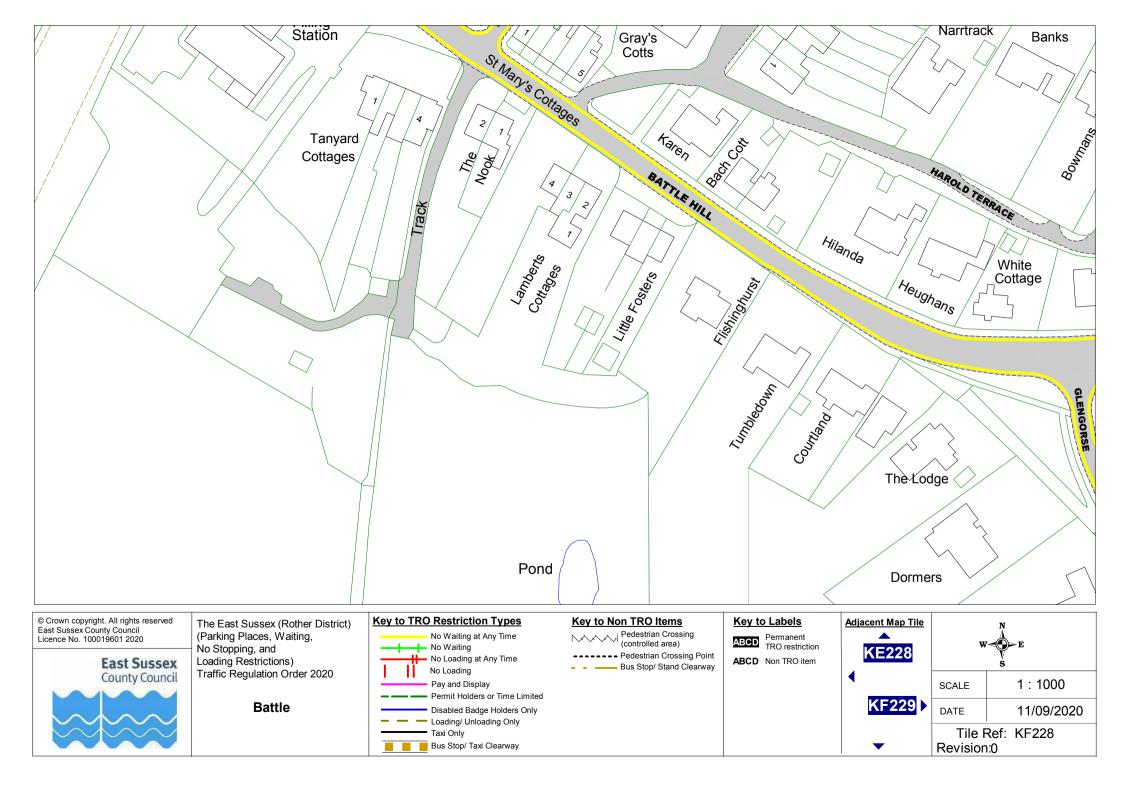


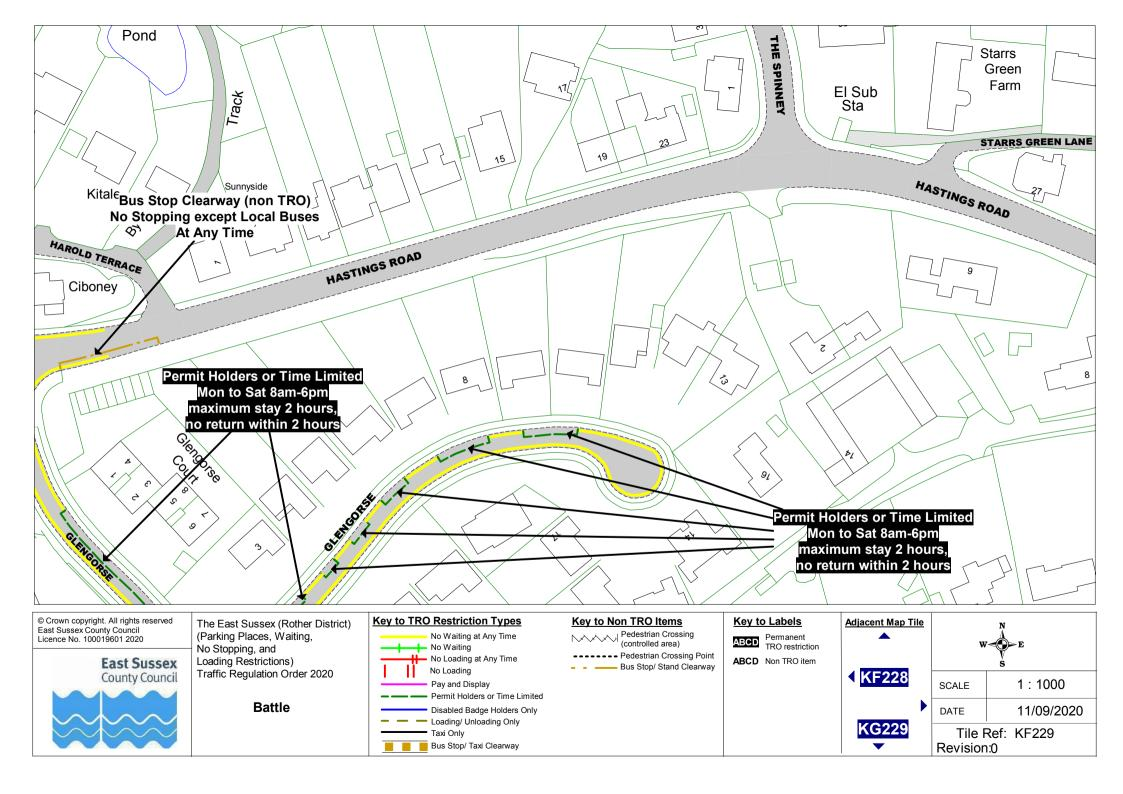


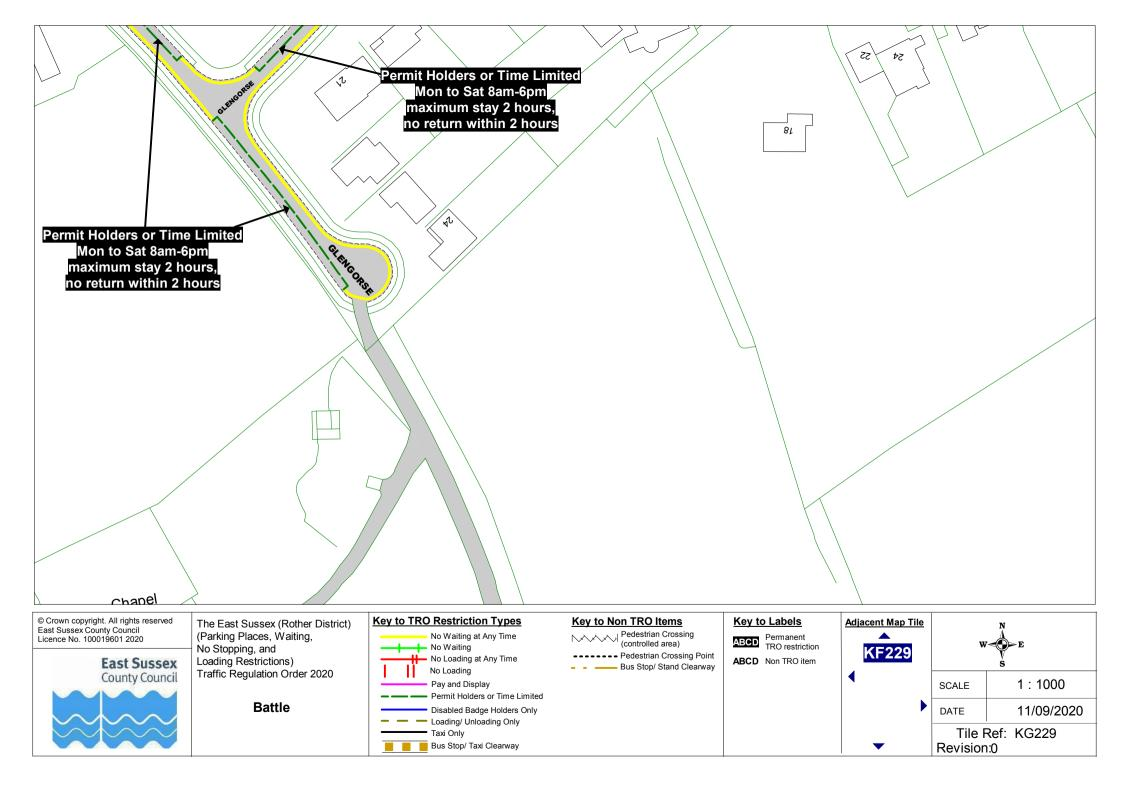


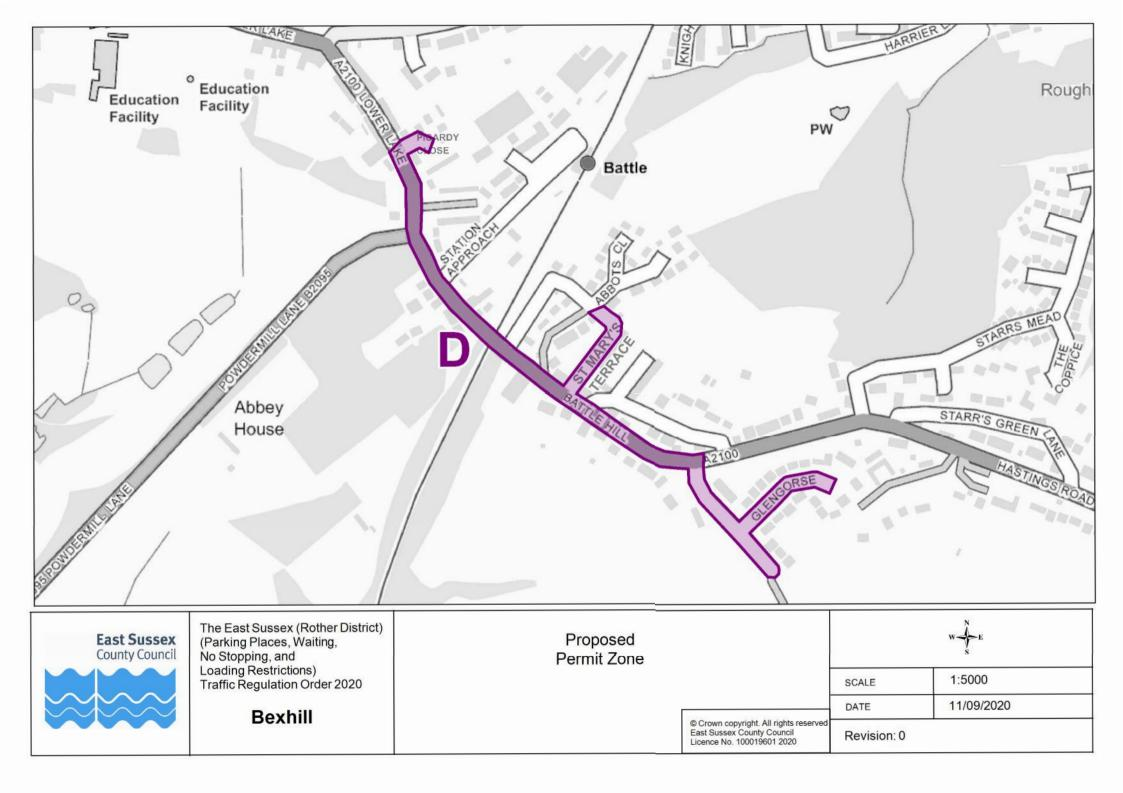


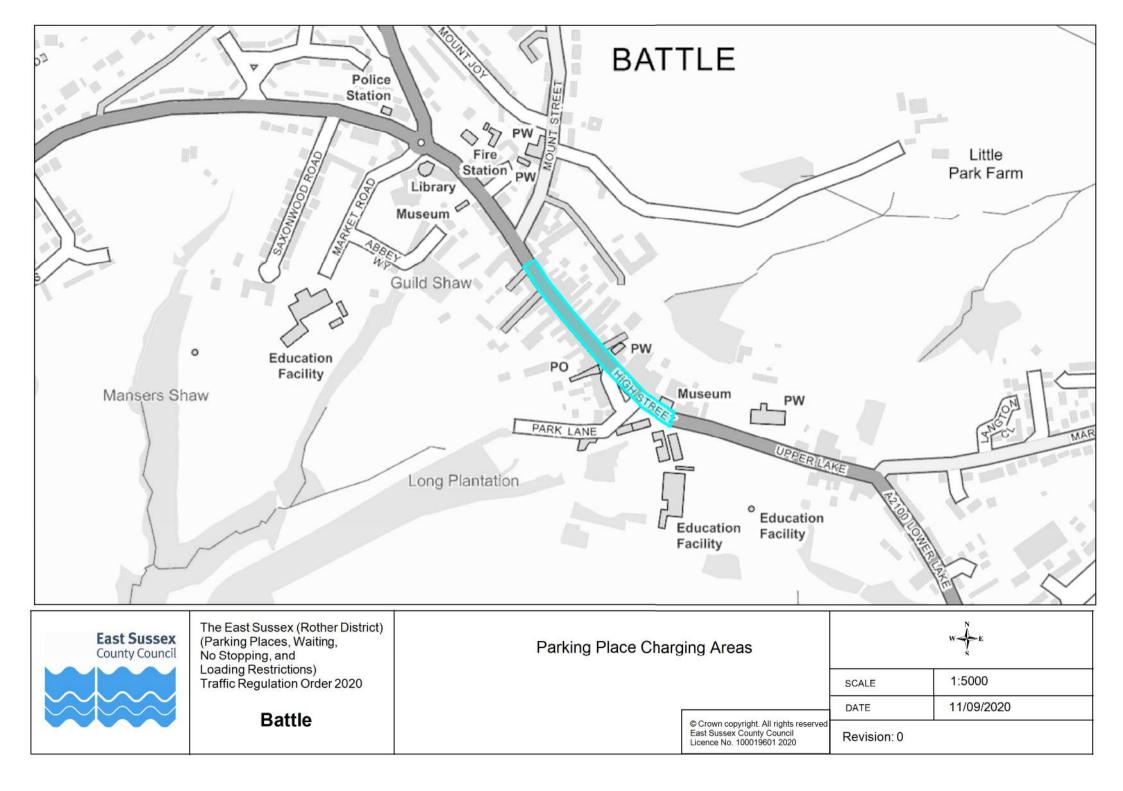


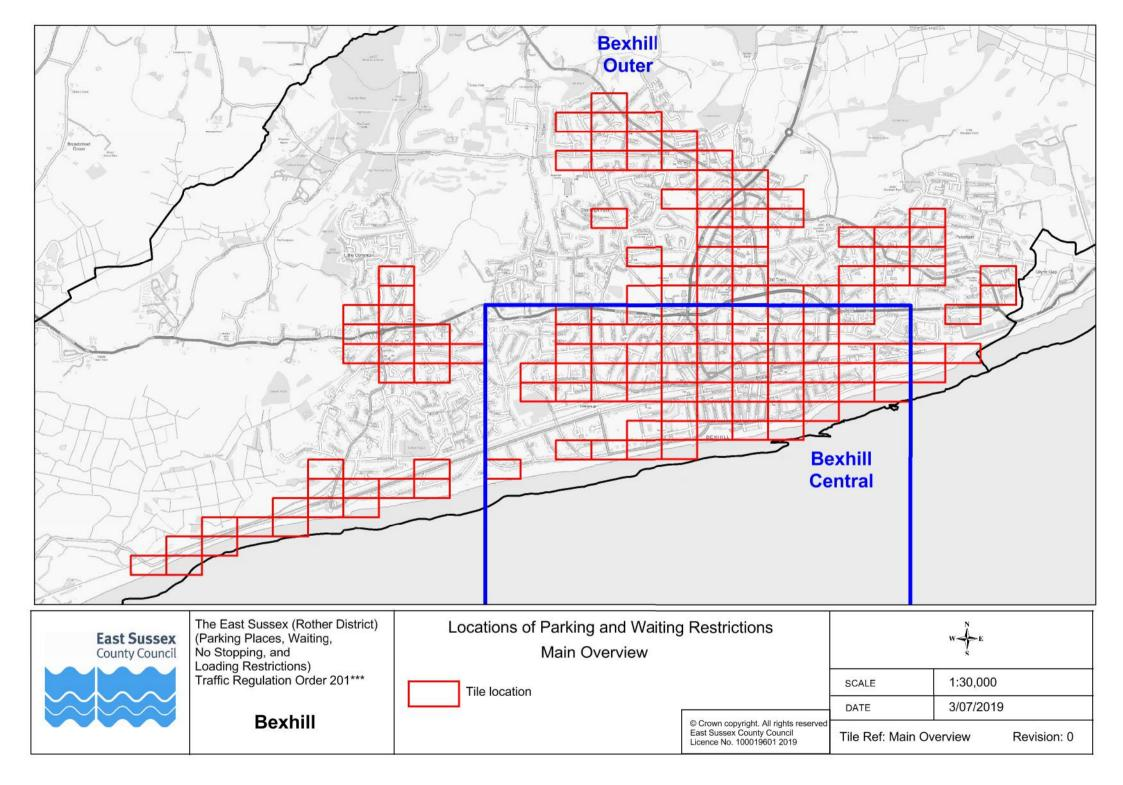


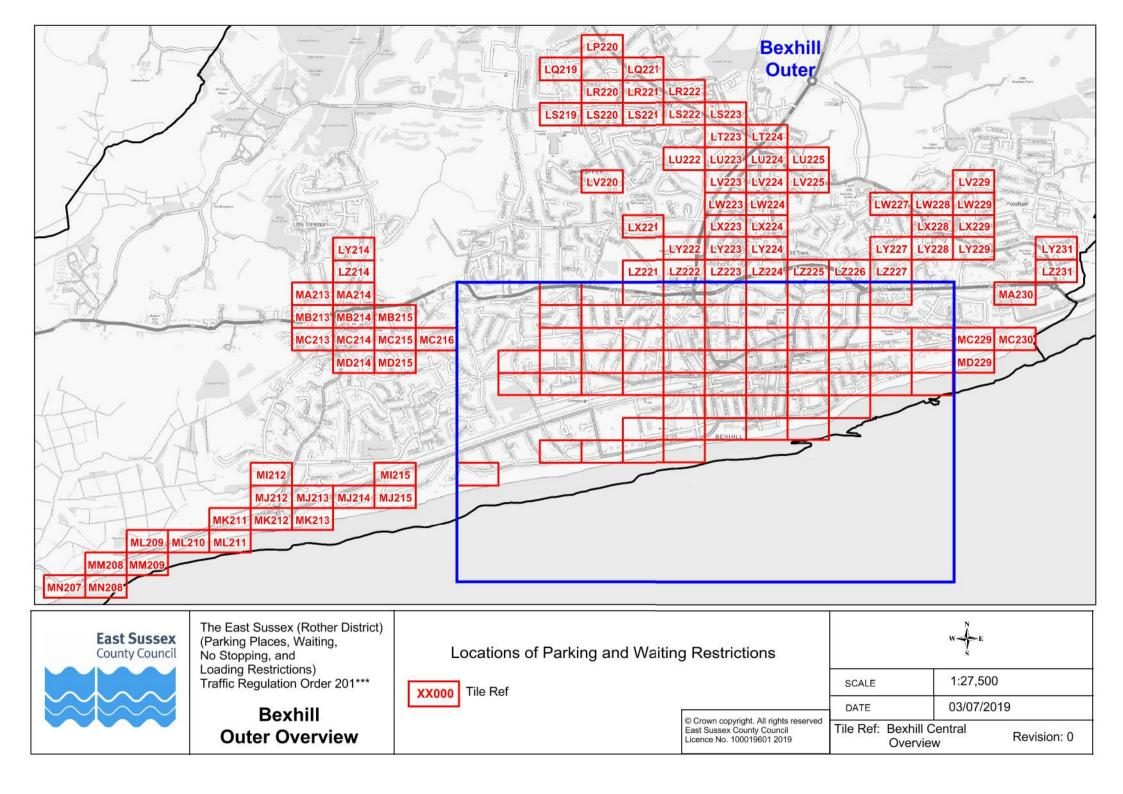














© Crown copyright. All rights reserved East Sussex County Council Licence No. 100019601 2020

> Loading Restrictions) **East Sussex** Traffic Regulation Order 2020 **County Council**

(Parking Places, Waiting,

Key to Non TRO Items

Bexhill - Central

✓ Pedestrian Crossing (controlled area)

Bus Stop/ Stand Clearway

---- Pedestrian Crossing Point


No Stopping, and

 $\sim\sim\sim\sim$

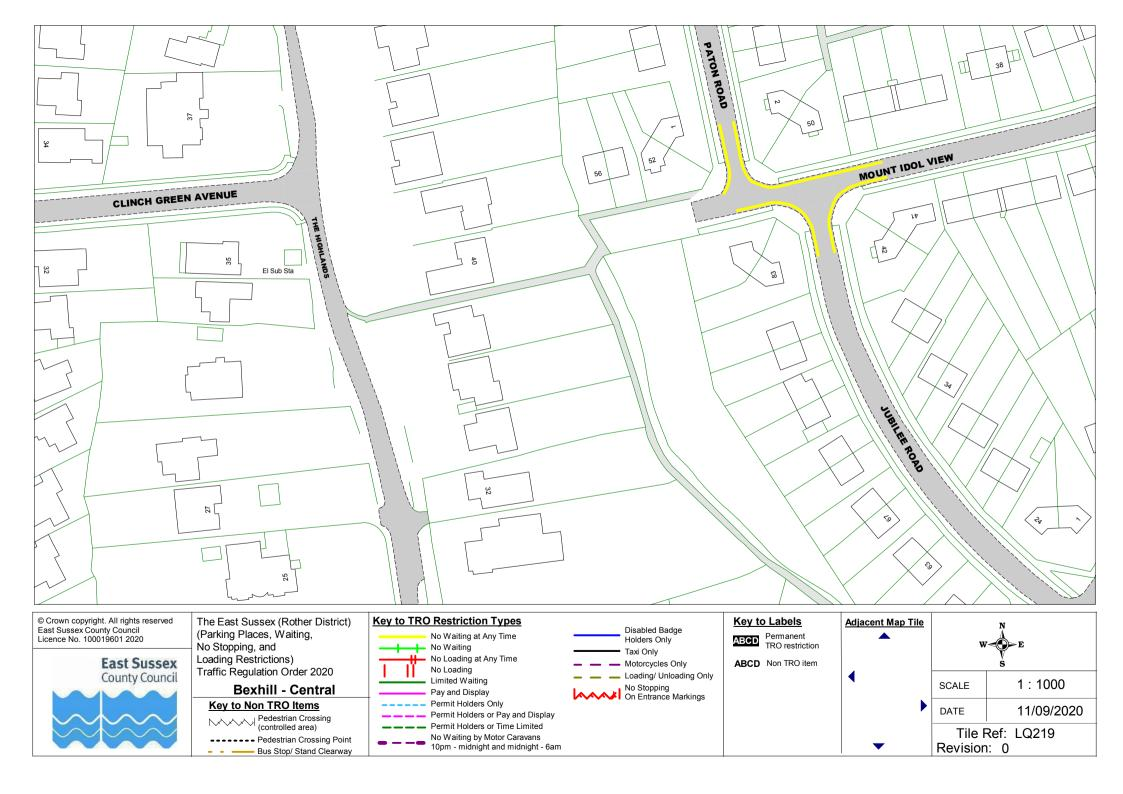
- - ____

Key to TRO Restriction Types





els	Adjacent Map Tile		N
nent estriction		W S E	
RO item			
	•	SCALE	1 : 1000
		DATE	11/09/2020
	Tile Ref: LP ▼ Revision: 0		





© Crown copyright. All rights reserved East Sussex County Council Licence No. 100019601 2020

> East Sussex County Council

The East Sussex (Rother District) (Parking Places, Waiting, No Stopping, and Loading Restrictions) Traffic Regulation Order 2020

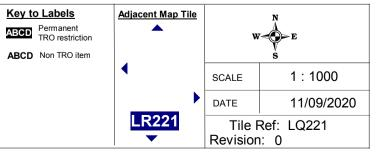
Bexhill - Central Key to Non TRO Items

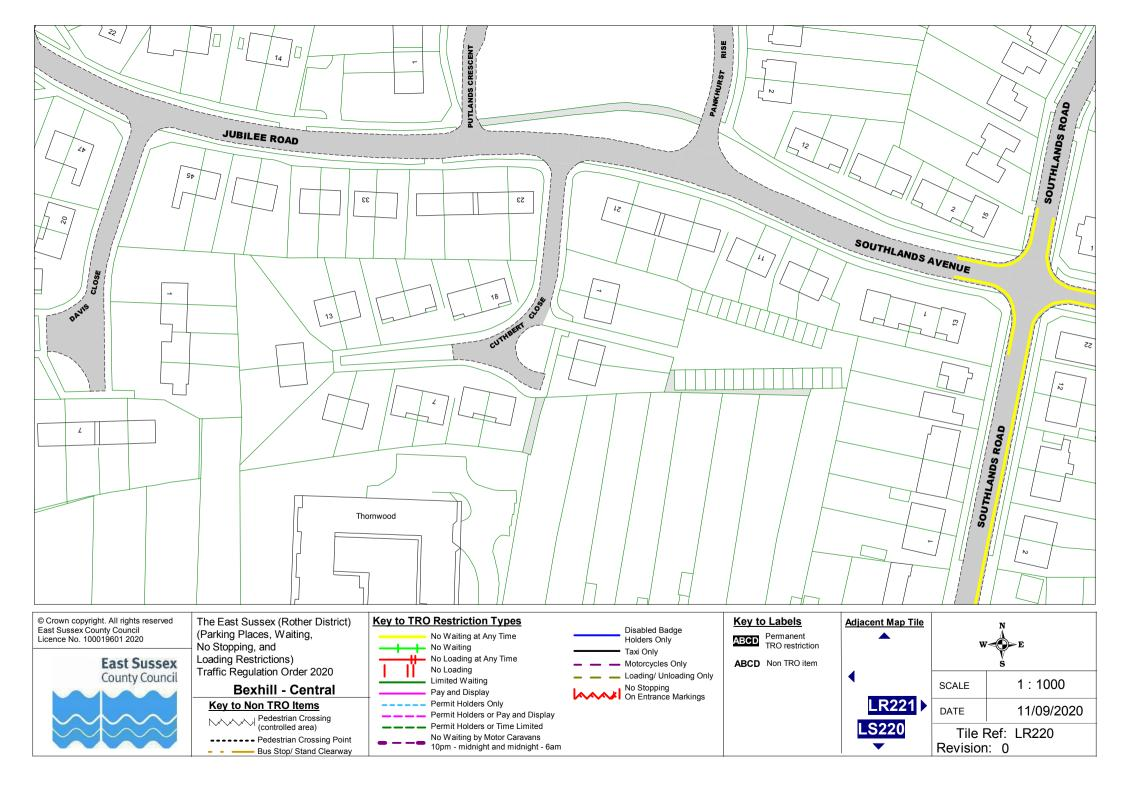
Pedestrian Crossing (controlled area) Pedestrian Crossing Point Bus Stop/ Stand Clearway

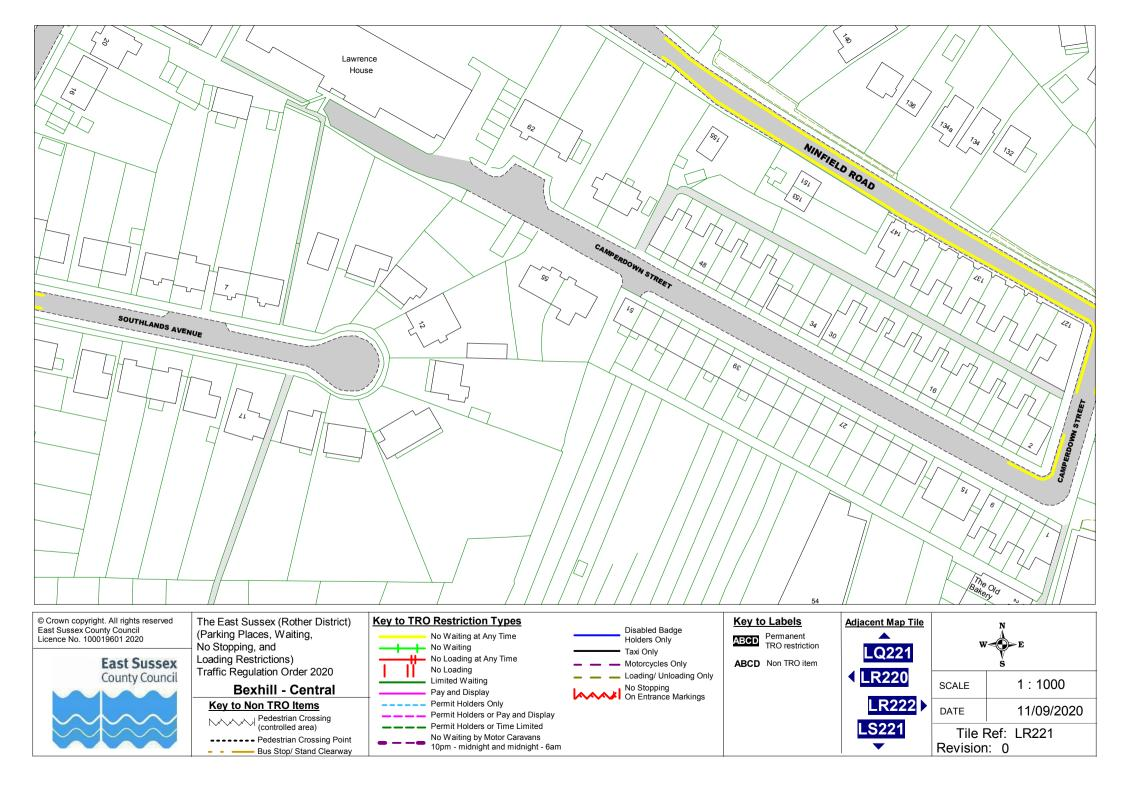
Key to TRO Restriction Types

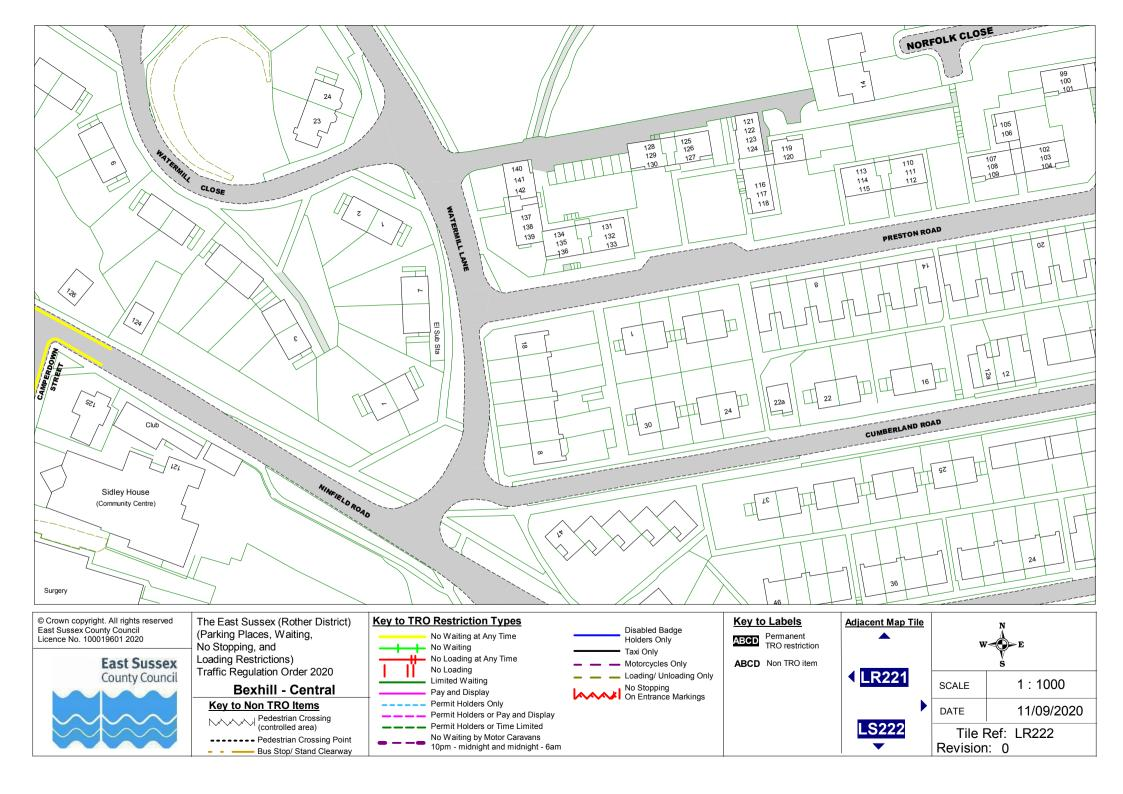


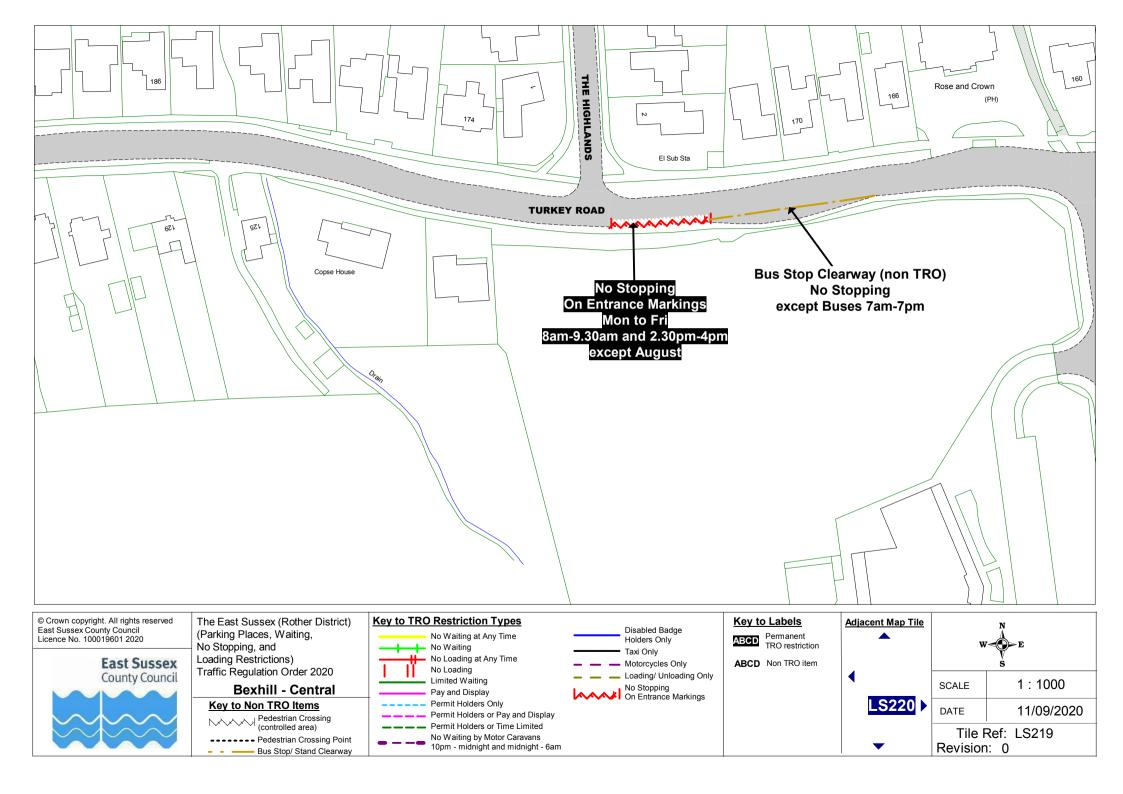
Disabled Badge Holders Only Taxi Only Motorcycles Only Loading/ Unloading Only No Stopping On Entrance Markings

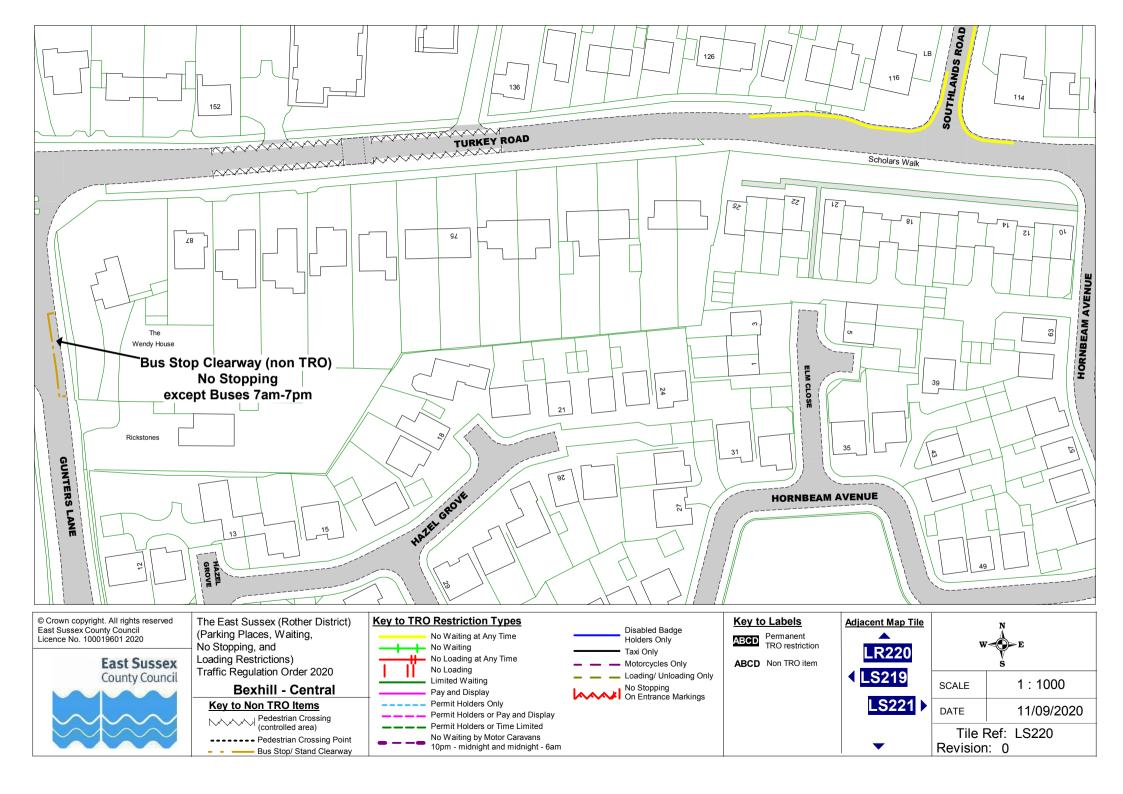


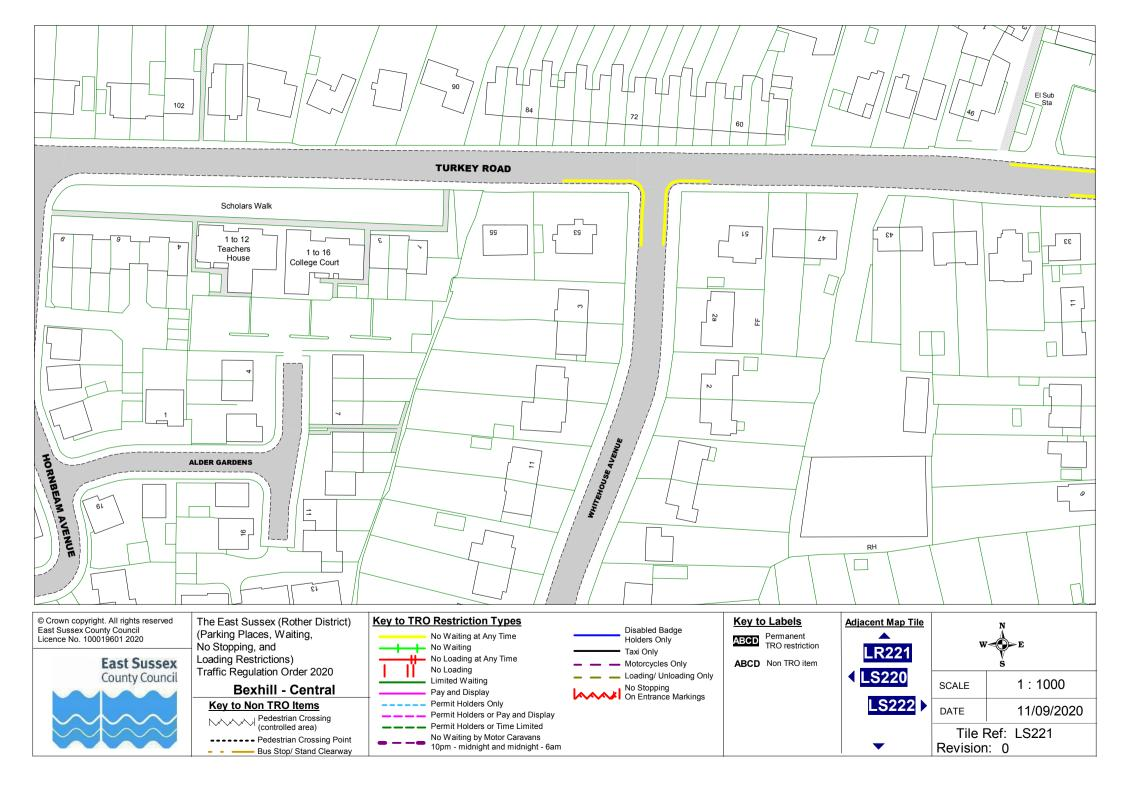


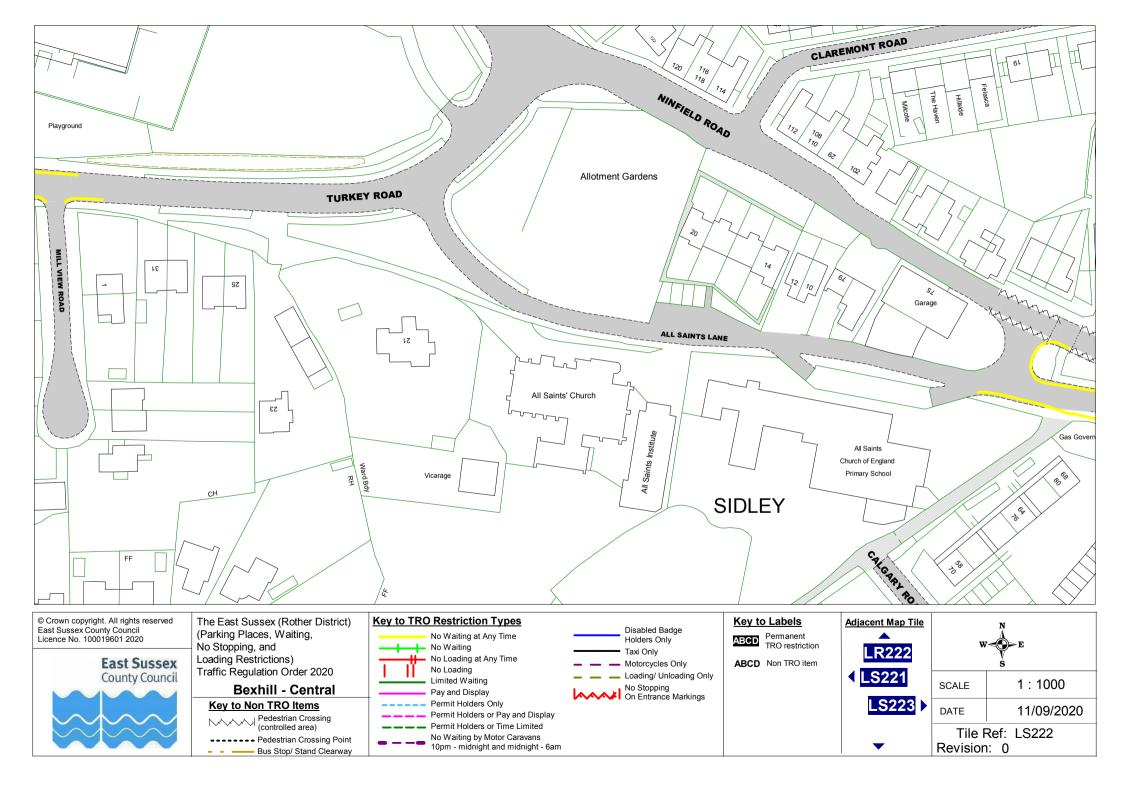


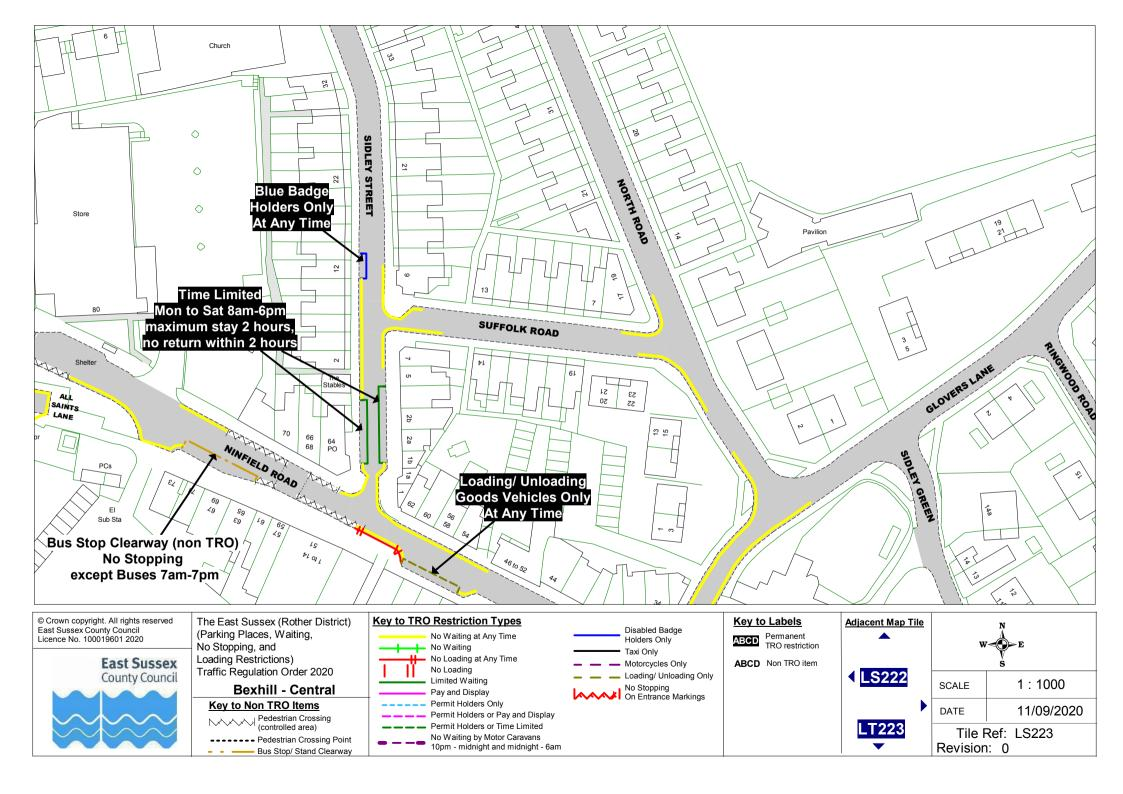


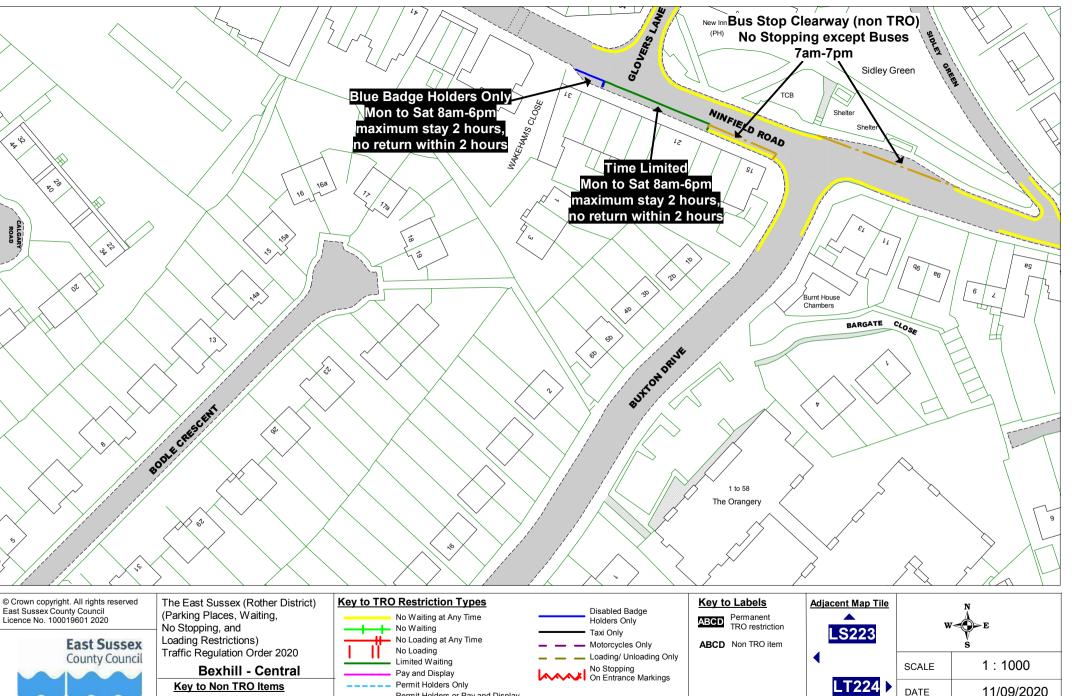












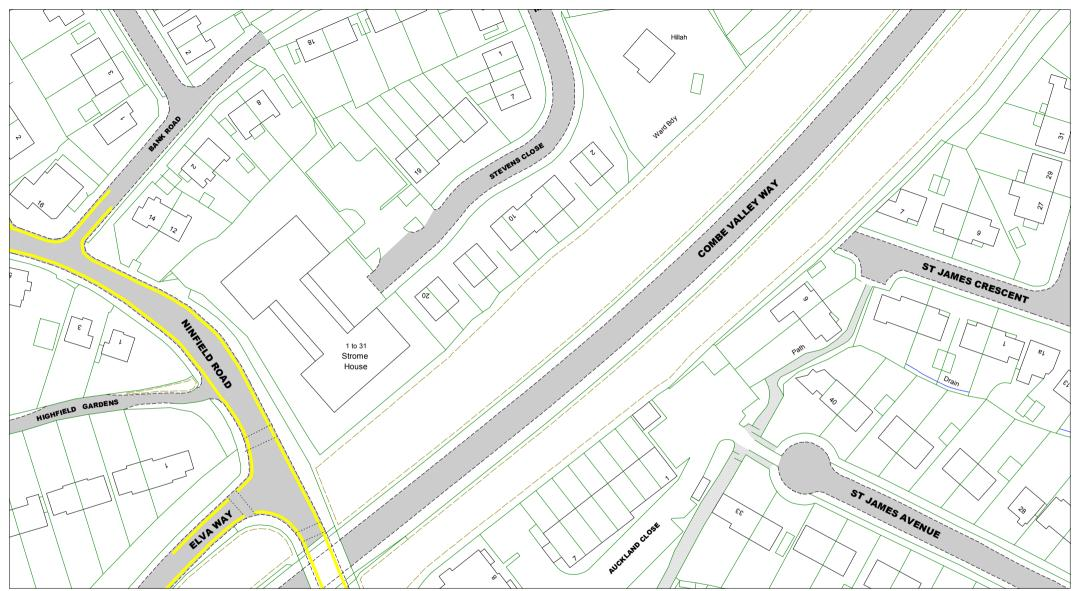
_U223

Tile Ref: LT223

Revision: 0

Pedestrian Crossing (controlled area) ---- Pedestrian Crossing Point Bus Stop/ Stand Clearway





© Crown copyright. All rights reserved East Sussex County Council Licence No. 100019601 2020

> **East Sussex County Council**

The East Sussex (Rother District) (Parking Places, Waiting, No Stopping, and Loading Restrictions) Traffic Regulation Order 2020

Bexhill - Central Key to Non TRO Items

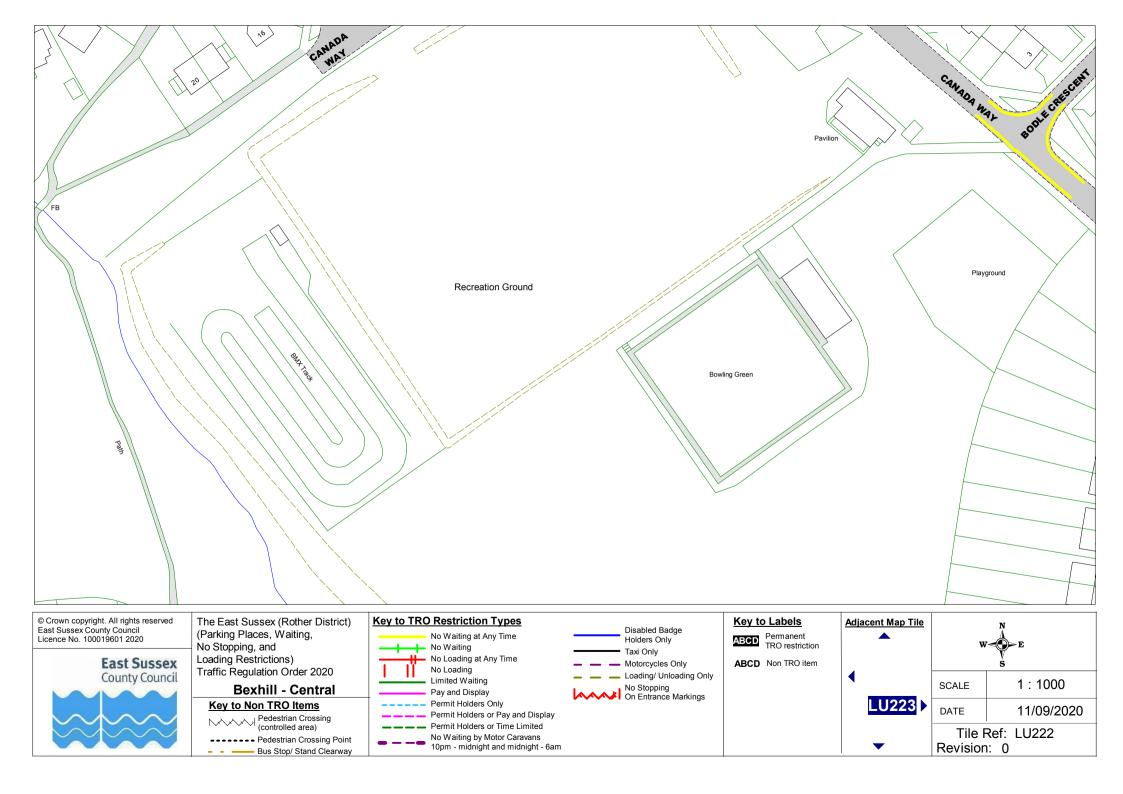
Pedestrian Crossing (controlled area) ---- Pedestrian Crossing Point Bus Stop/ Stand Clearway - - ____

Key to TRO Restriction Types





Key to Labels		Adjacent Map Tile		N	
	anent restriction			W - E	
ABCD Non	TRO item				Ś
		 ▲ LT223 		SCALE	1 : 1000
				DATE	11/09/2020
		LU224		Tile Ref: LT224 Revision: 0	





© Crown copyright. All rights reserved East Sussex County Council Licence No. 100019601 2020

> East Sussex County Council

The East Sussex (Rother District) (Parking Places, Waiting, No Stopping, and Loading Restrictions) Traffic Regulation Order 2020

Bexhill - Central Key to Non TRO Items

Pedestrian Crossing (controlled area) Pedestrian Crossing Point Bus Stop/ Stand Clearway

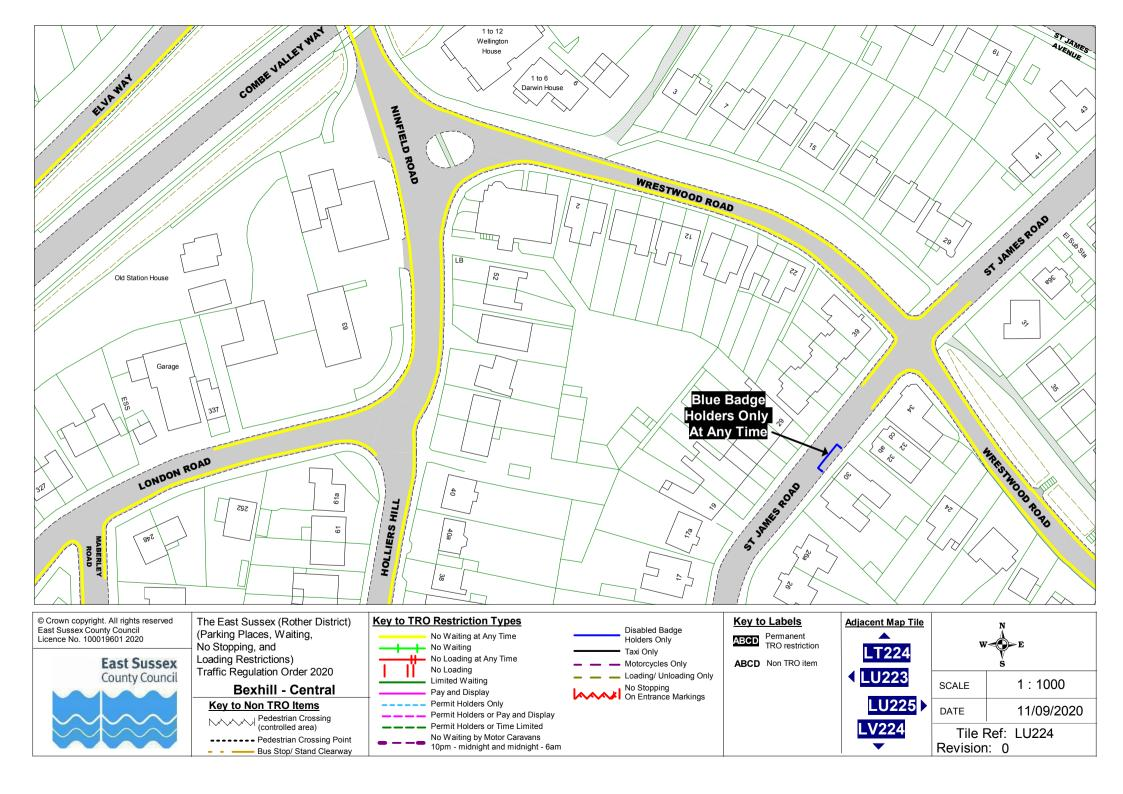
Key to TRO Restriction Types

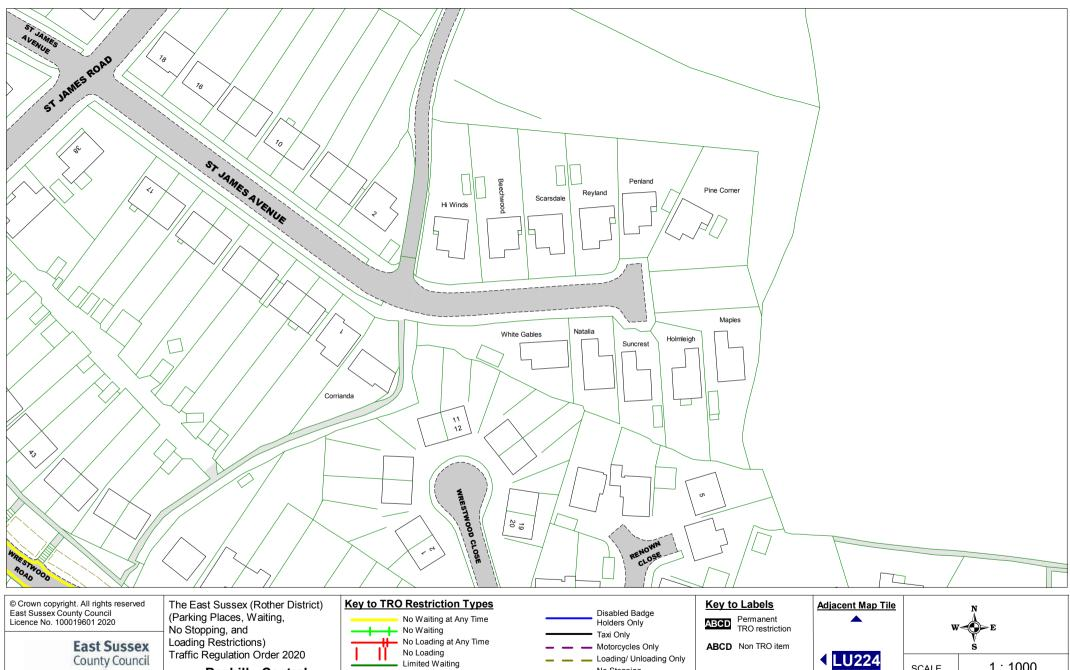




Key to Labels	Adjacent Ma
ABCD Permanent	
ABCD Non TRO item	LT22
ABCD NON TRO LIENT	▲ LU22
	LU2
	LV22
	1

Acent Map Tile	W S N E		
LU222	SCALE	1 : 1000	
LU224	DATE	11/09/2020	
_V223	Tile Ref: LU223 Revision: 0		







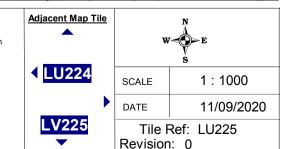
Bexhill - Central

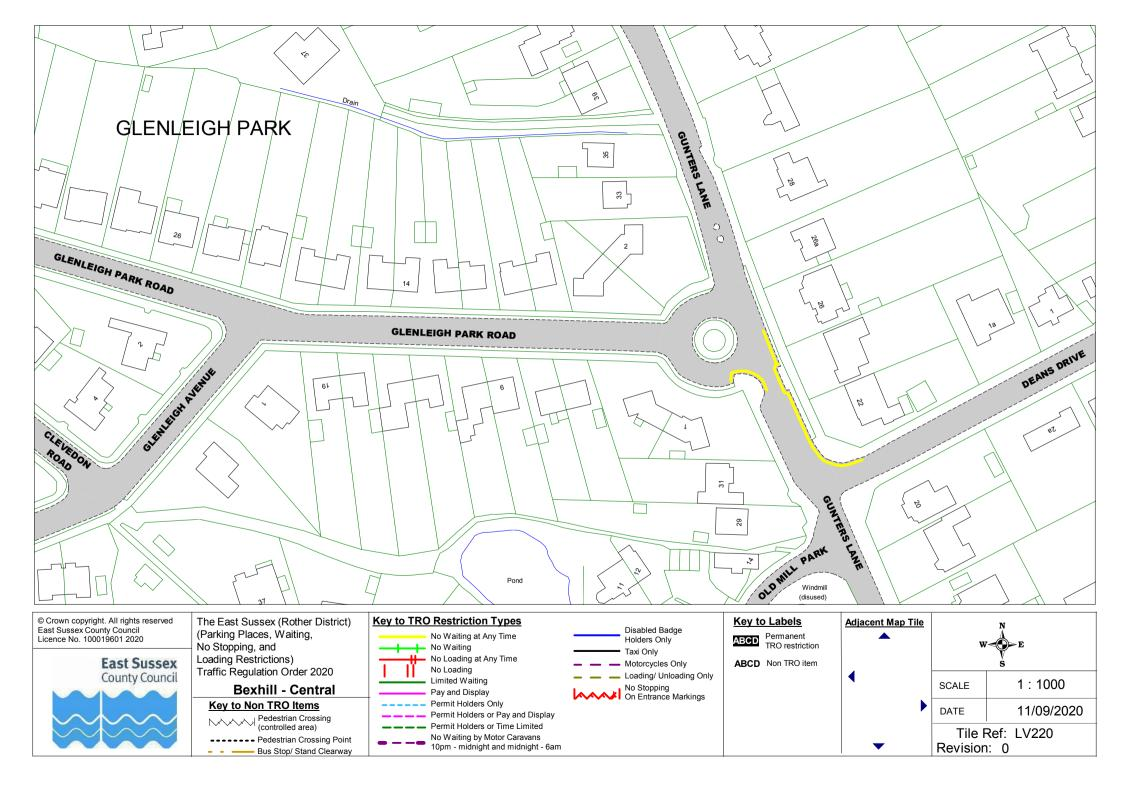
Key to Non TRO Items

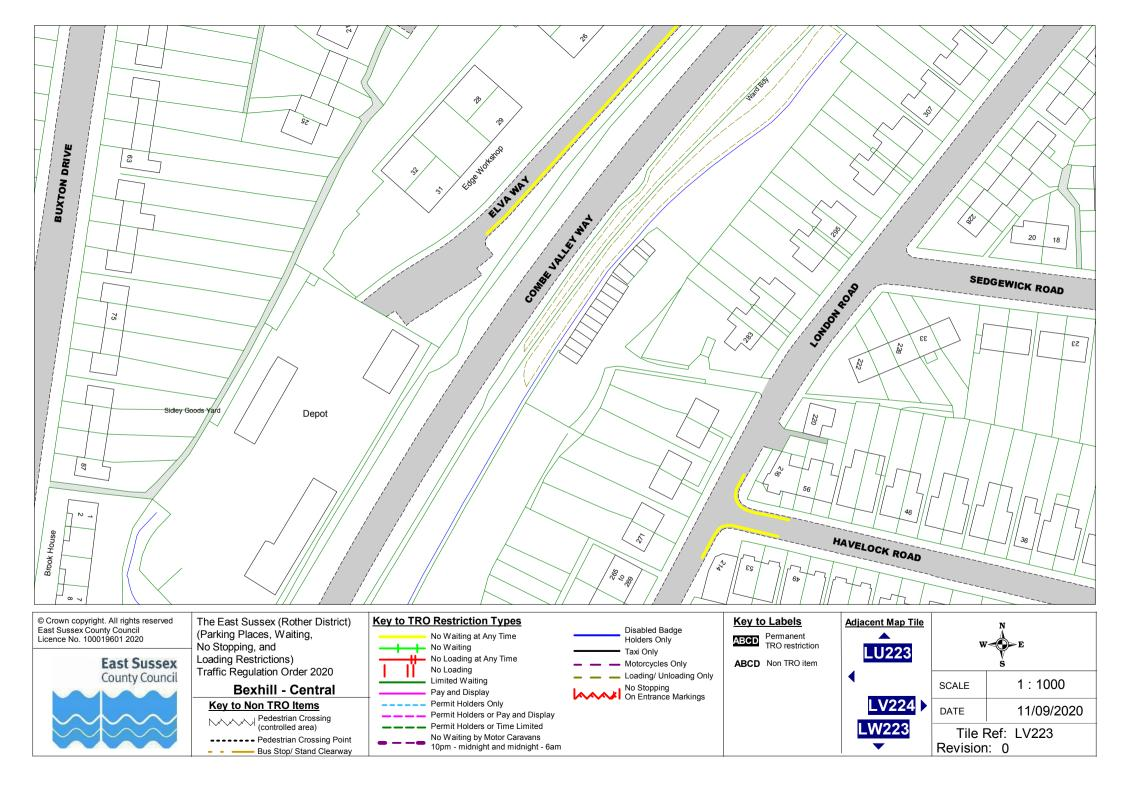
Pedestrian Crossing (controlled area) \sim ---- Pedestrian Crossing Point Bus Stop/ Stand Clearway - - -

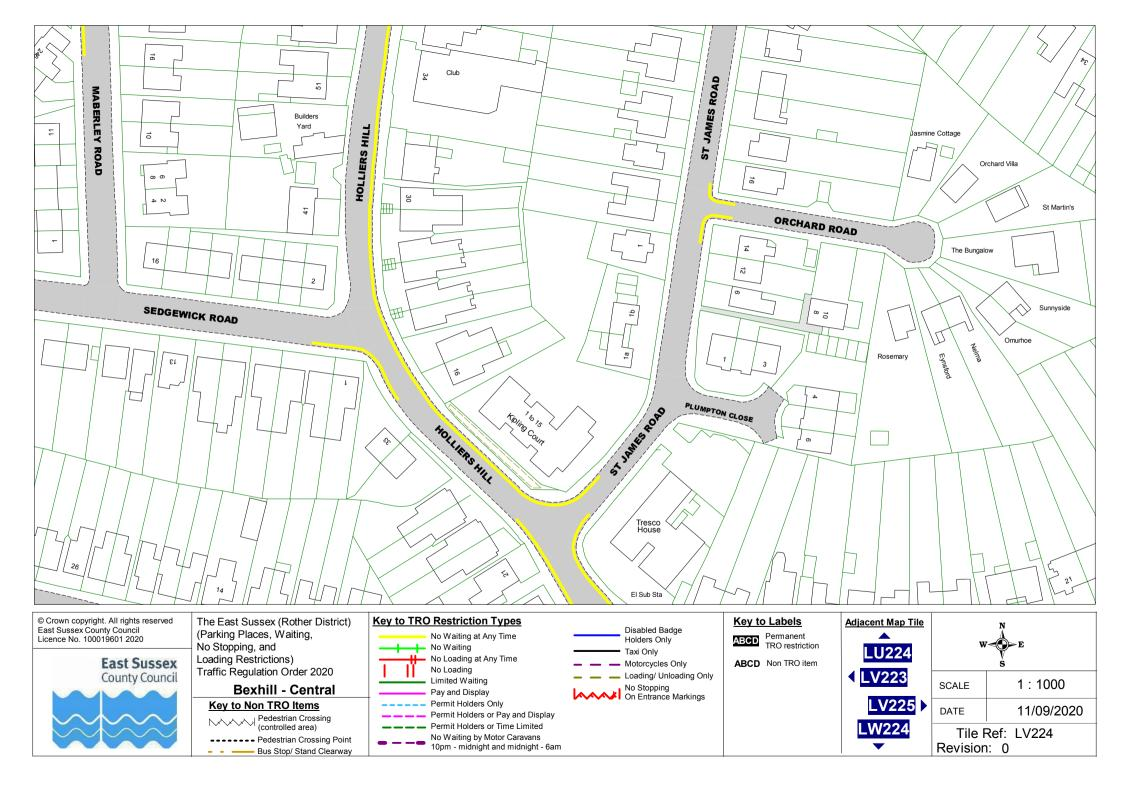


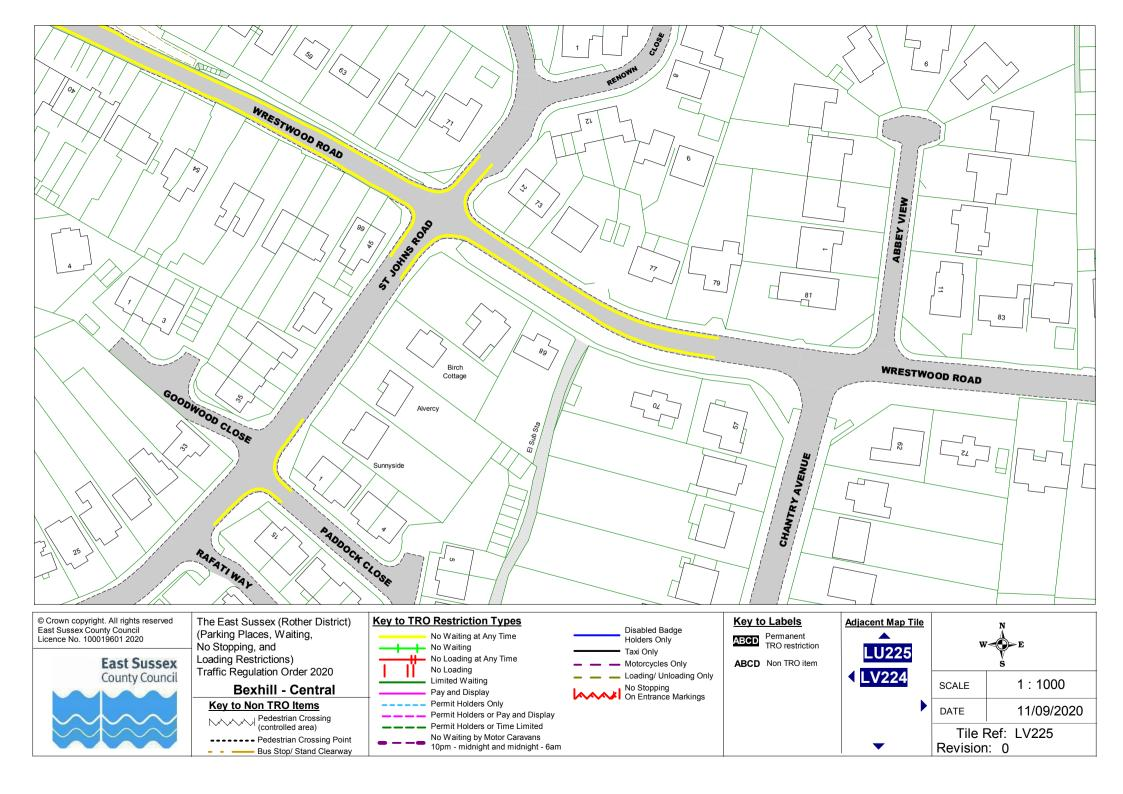


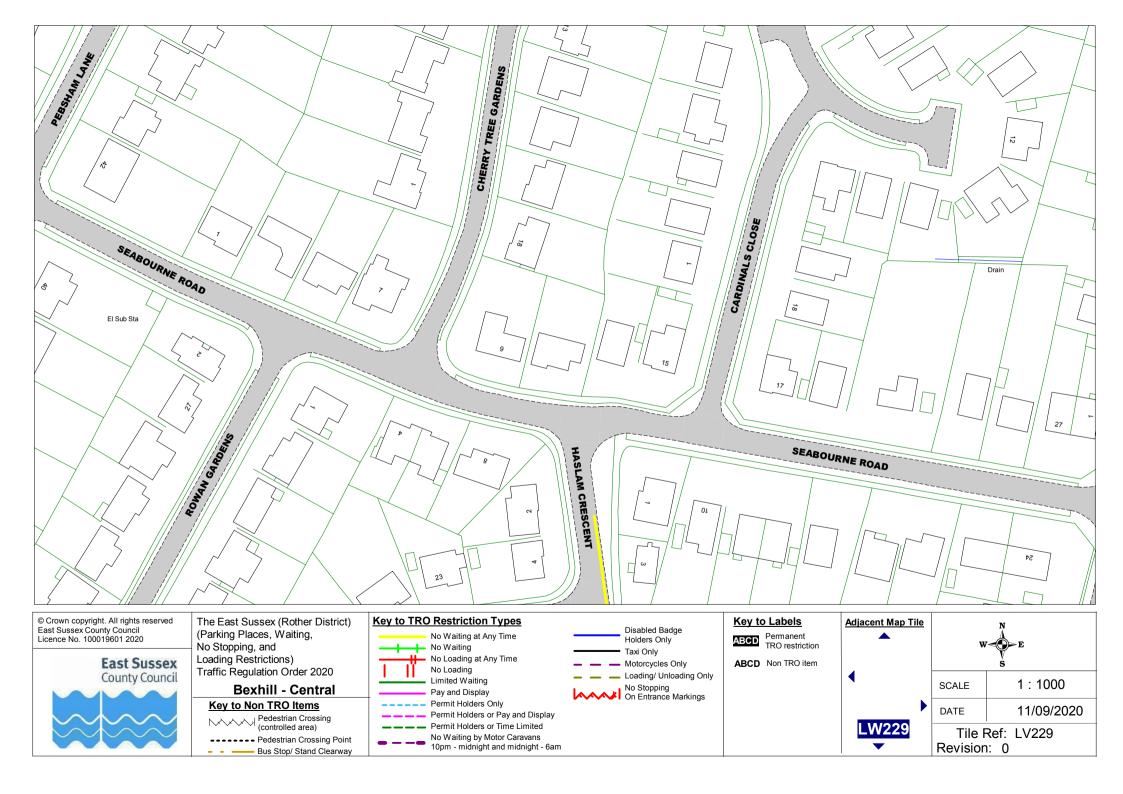


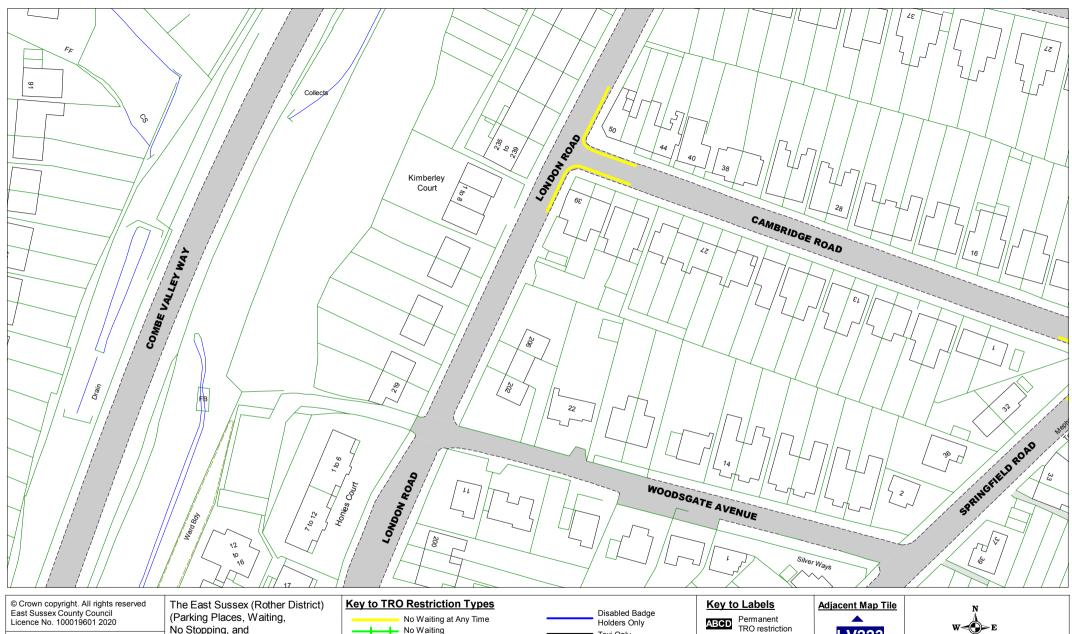












Licence No. 100019601 2020 **East Sussex County Council**



(Parking Places, Waiting, No Stopping, and Loading Restrictions) Traffic Regulation Order 2020

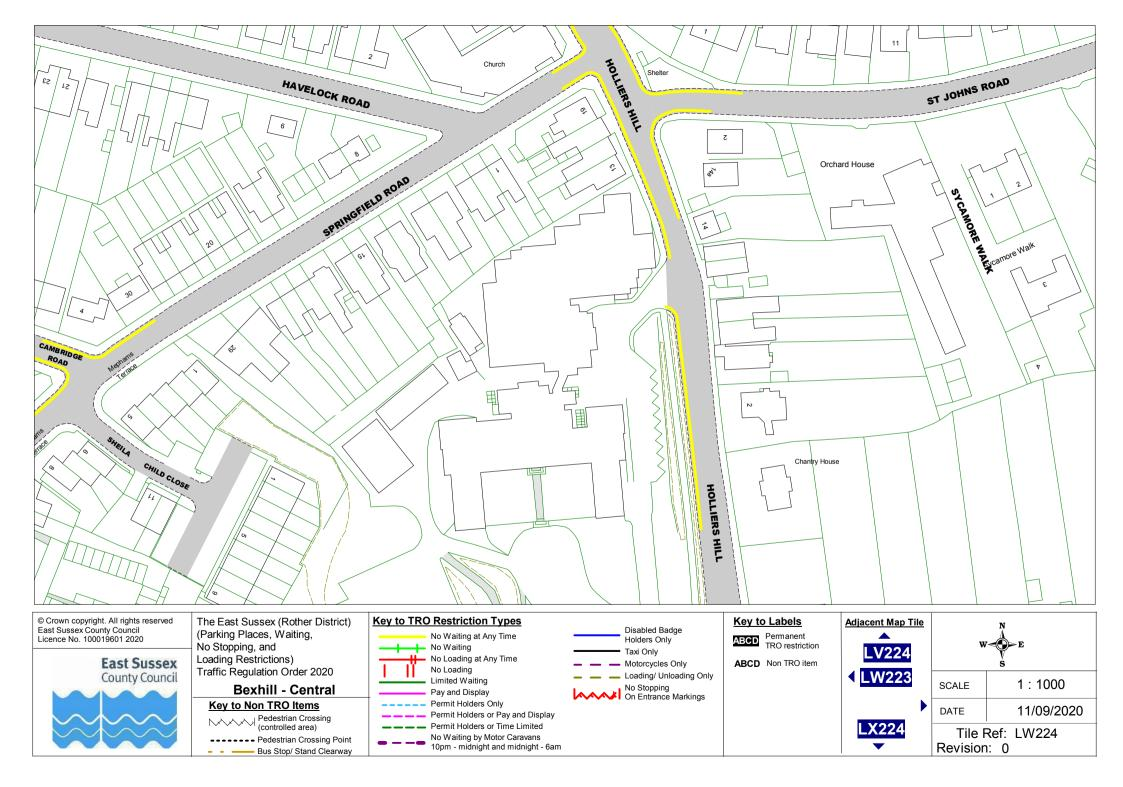
Bexhill - Central Key to Non TRO Items

Pedestrian Crossing (controlled area) $\sim\sim\sim\sim$ ---- Pedestrian Crossing Point Bus Stop/ Stand Clearway - - ____





Key to Labels	Adjacent Map Tile	N	
ABCD Permanent TRO restriction	LV223	W-Q-E	
ABCD Non TRO item	S		Ś
	•	SCALE	1 : 1000
	LW224	DATE	11/09/2020
	LX223	Tile Ref: LW223 Revision: 0	






East Sussex County Council

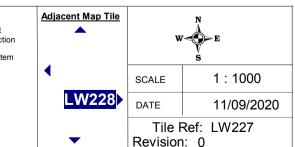
(Parking Places, Waiting, No Stopping, and Loading Restrictions) Traffic Regulation Order 2020

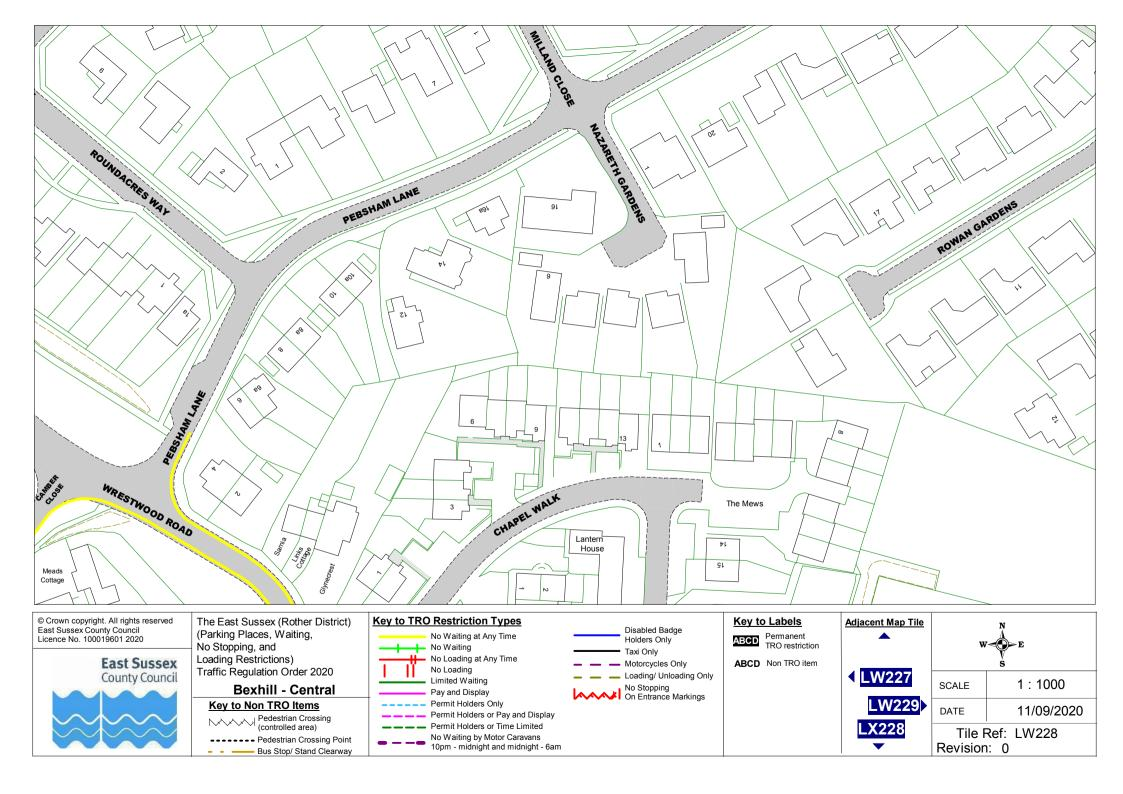
Bexhill - Central Key to Non TRO Items

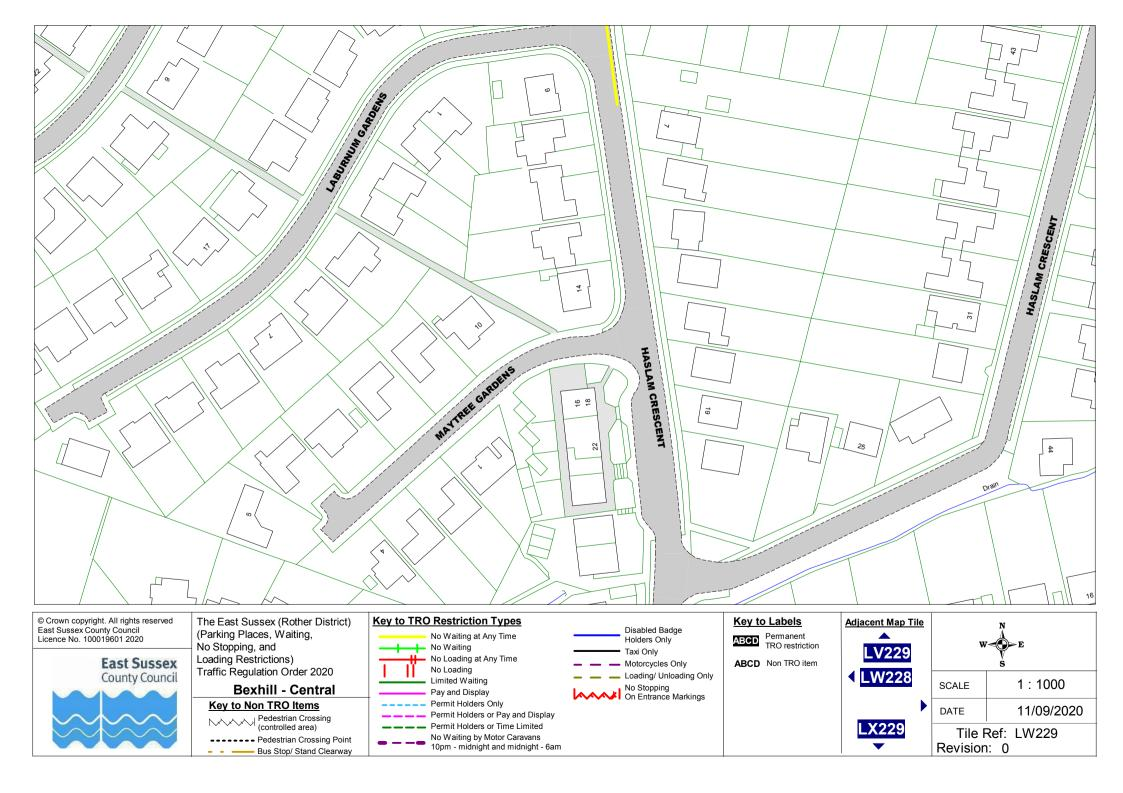
Pedestrian Crossing (controlled area) NA. ---- Pedestrian Crossing Point Bus Stop/ Stand Clearway - - ---

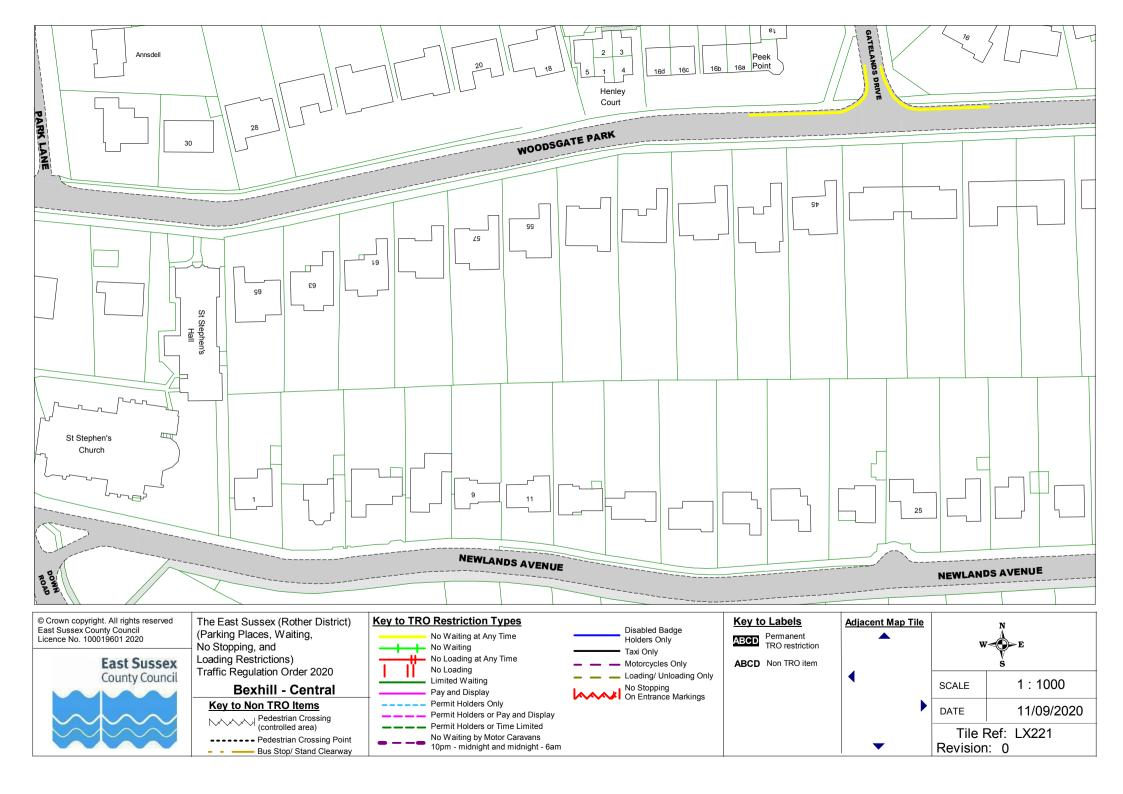


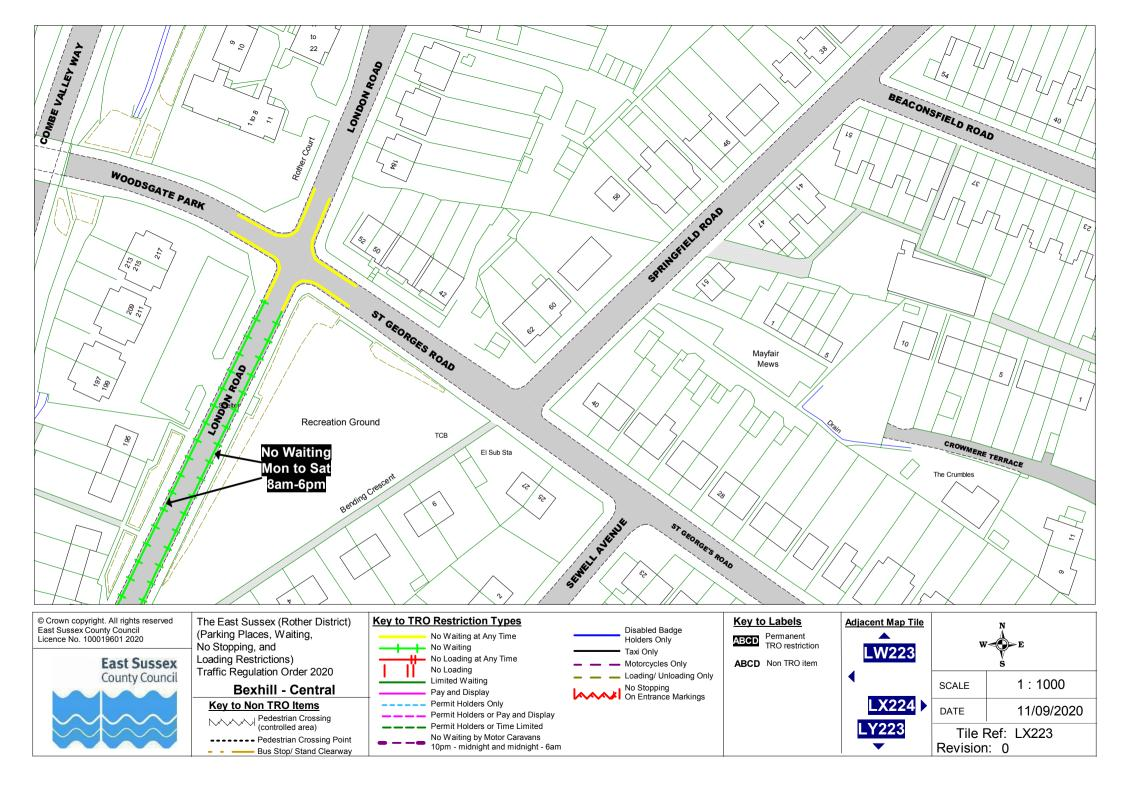


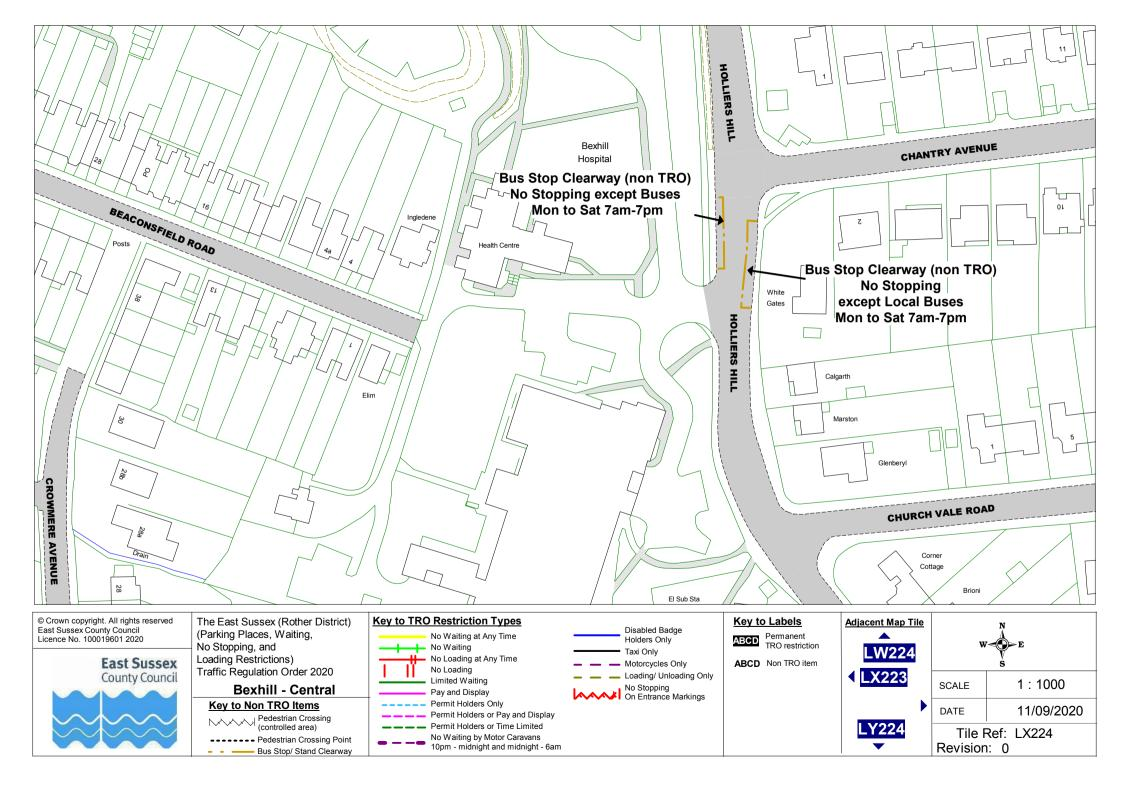


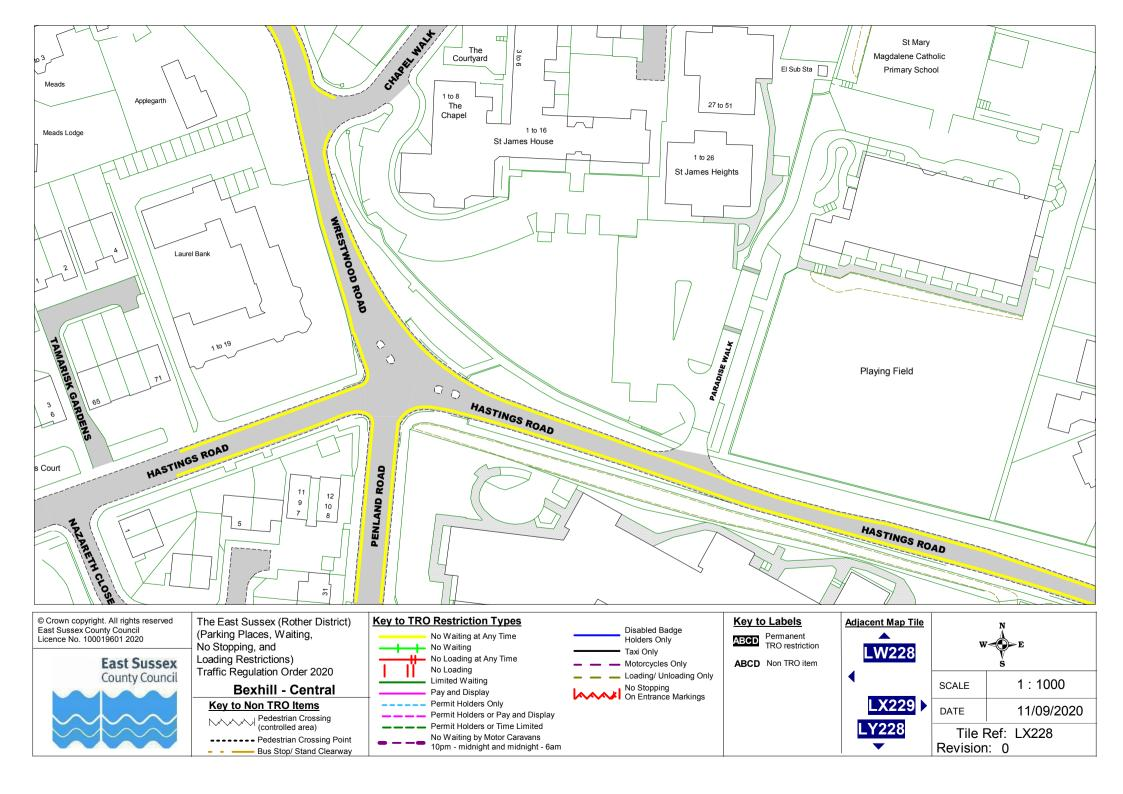


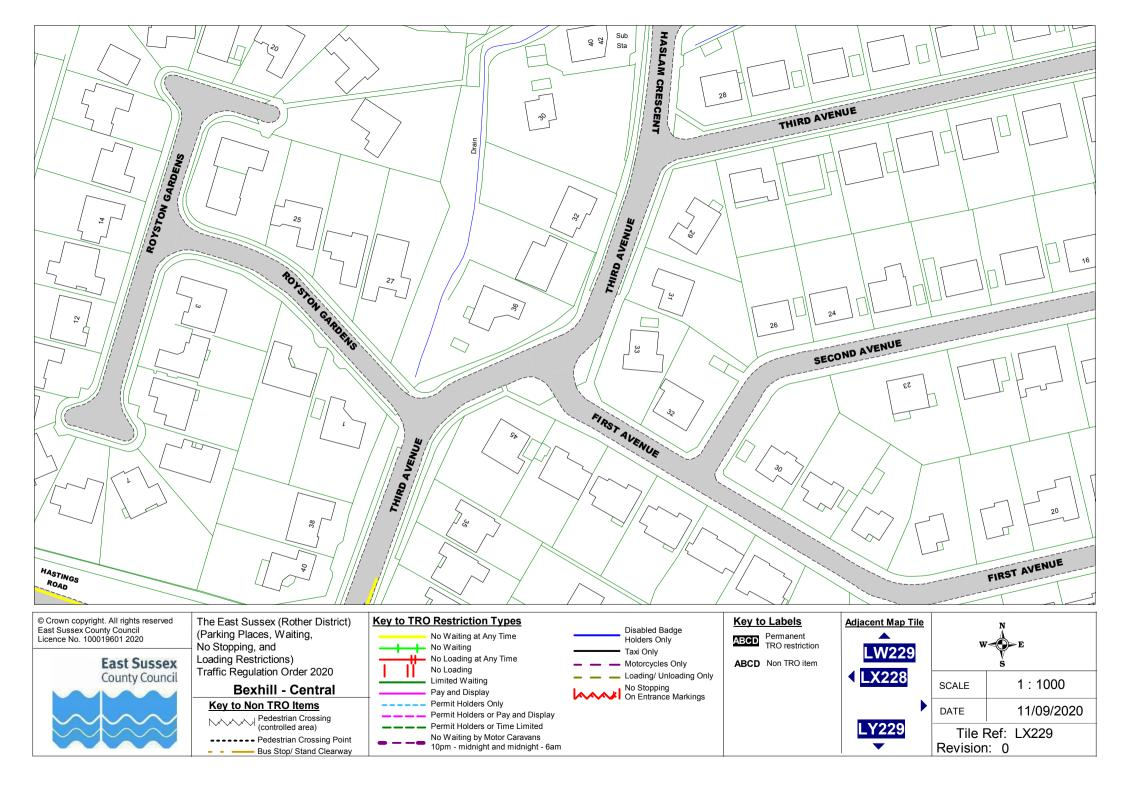


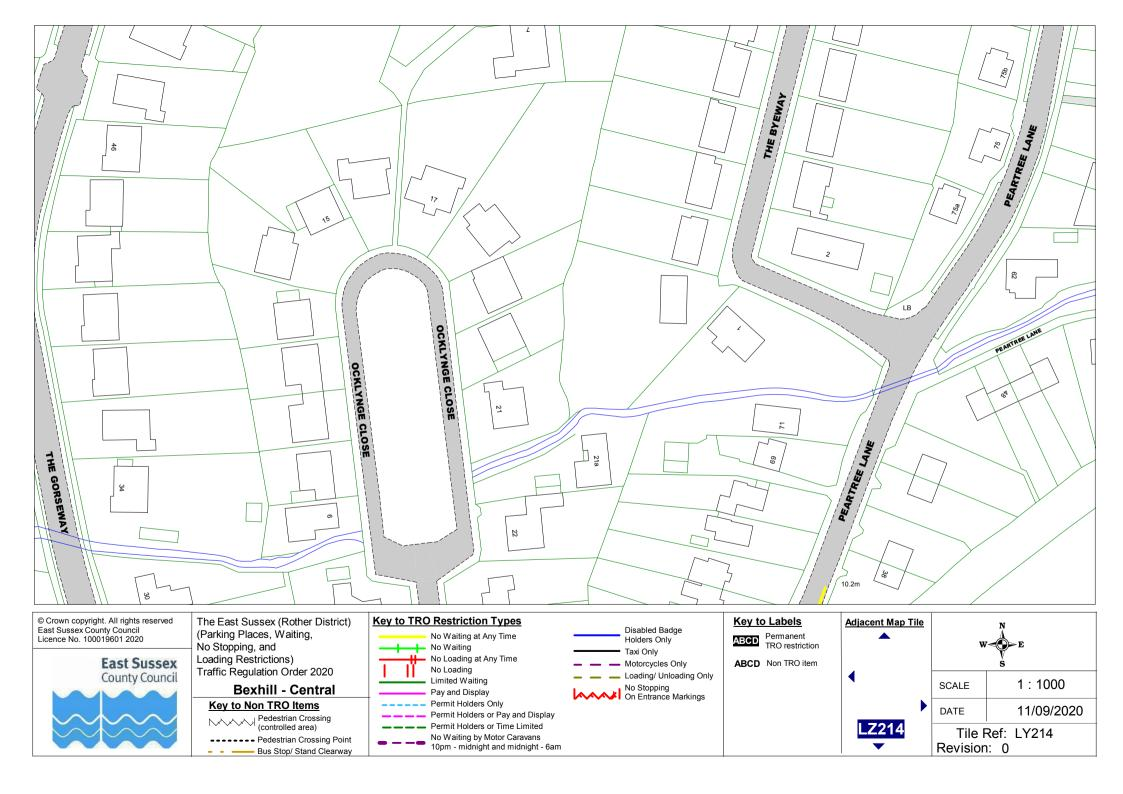


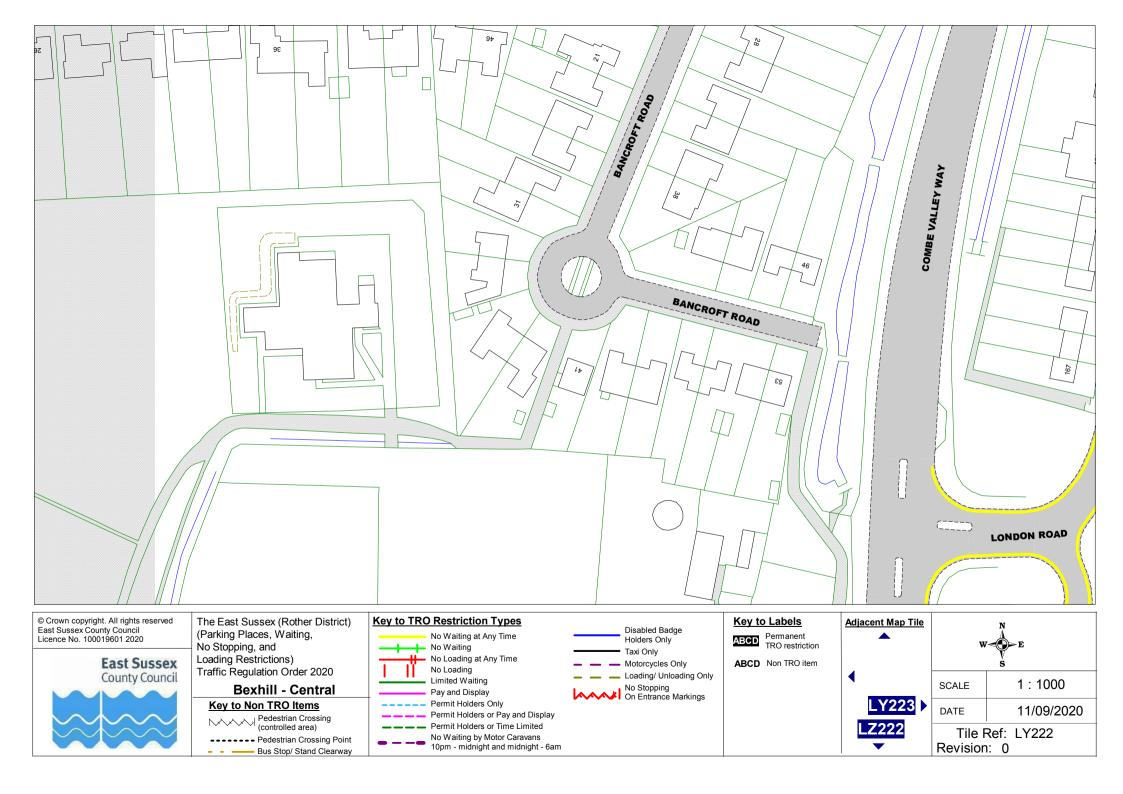


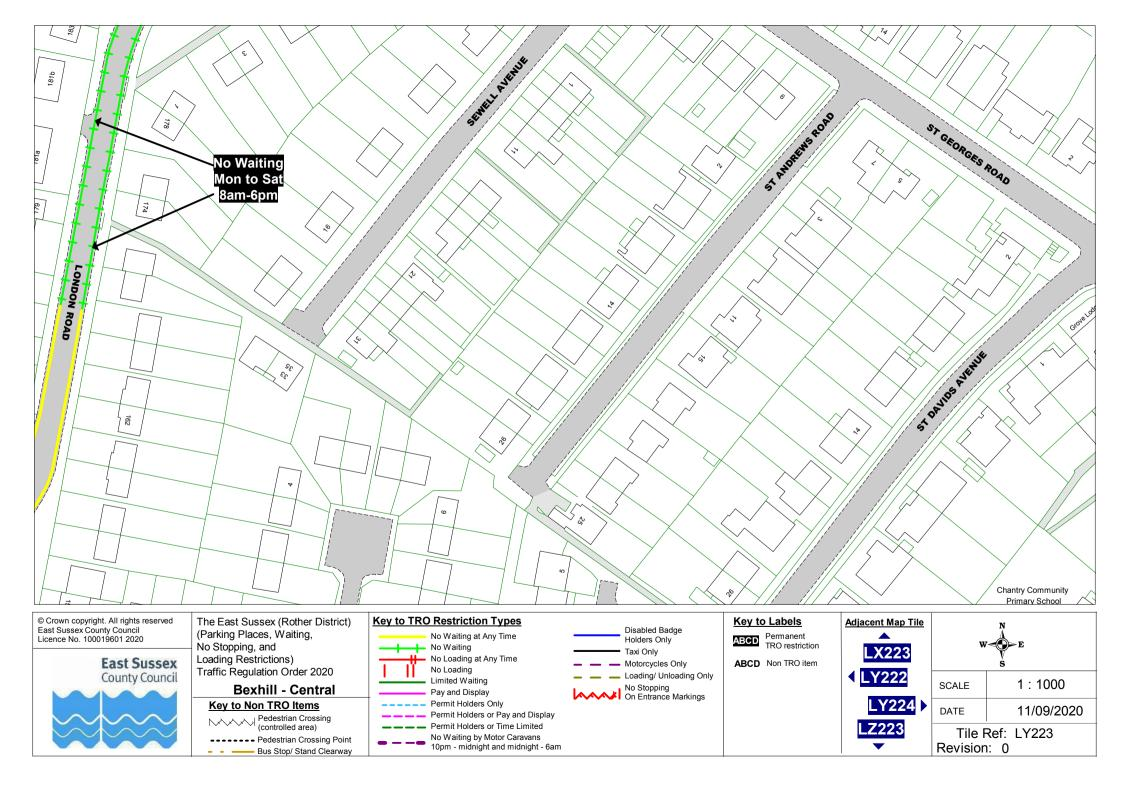


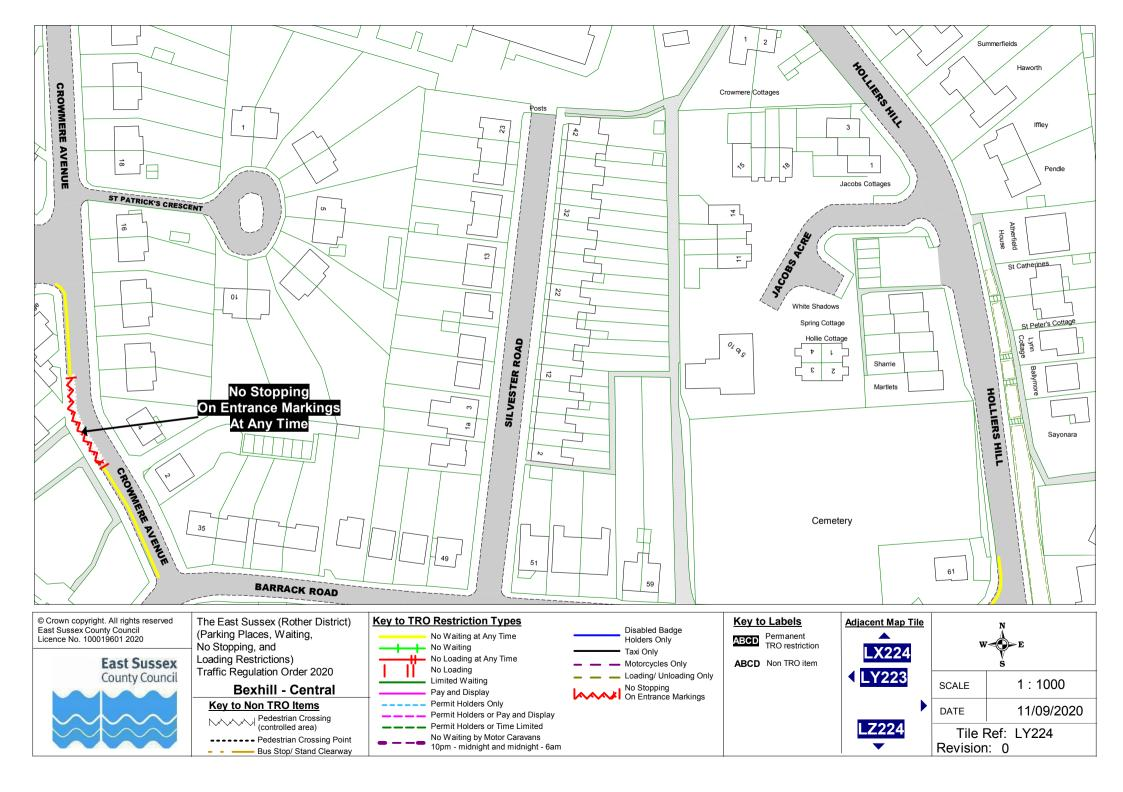


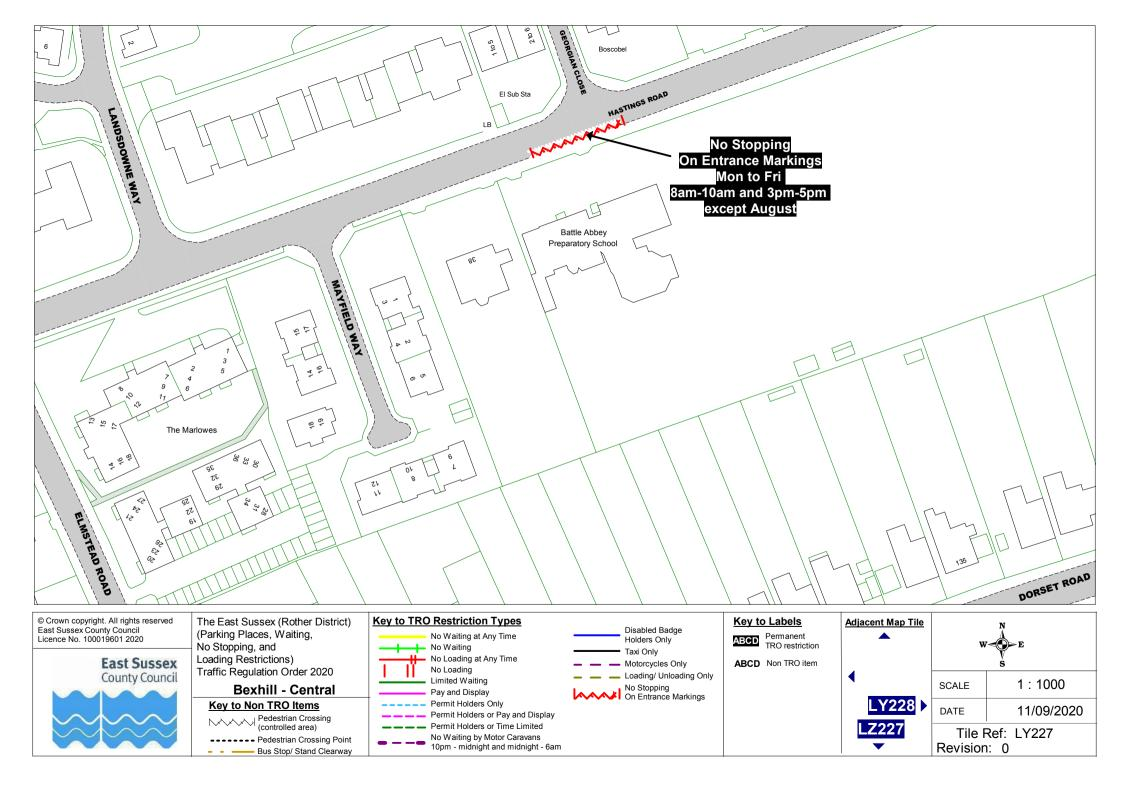


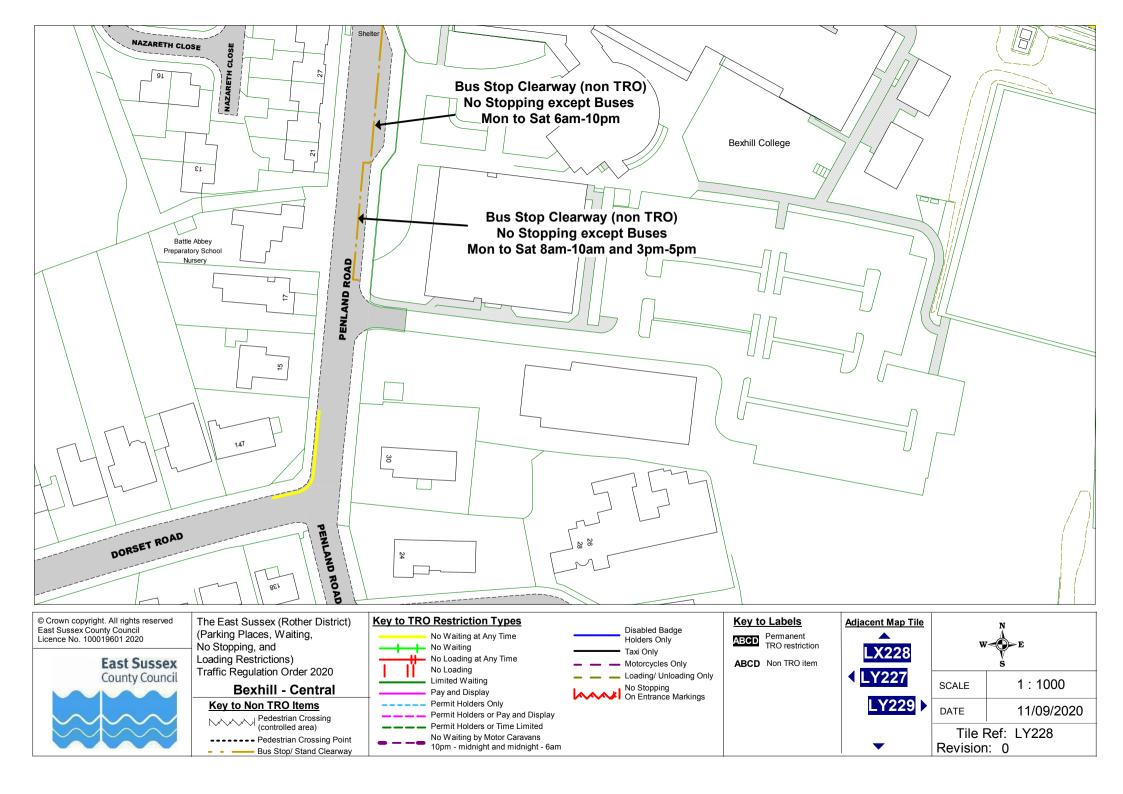


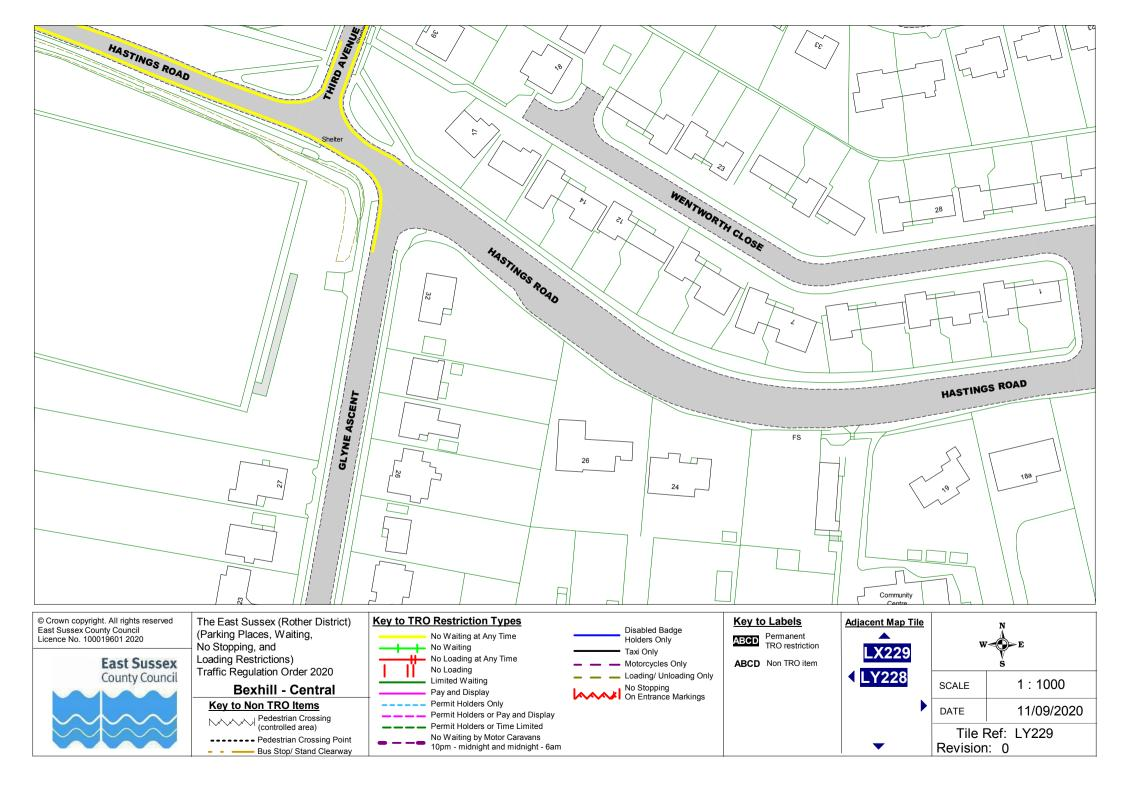


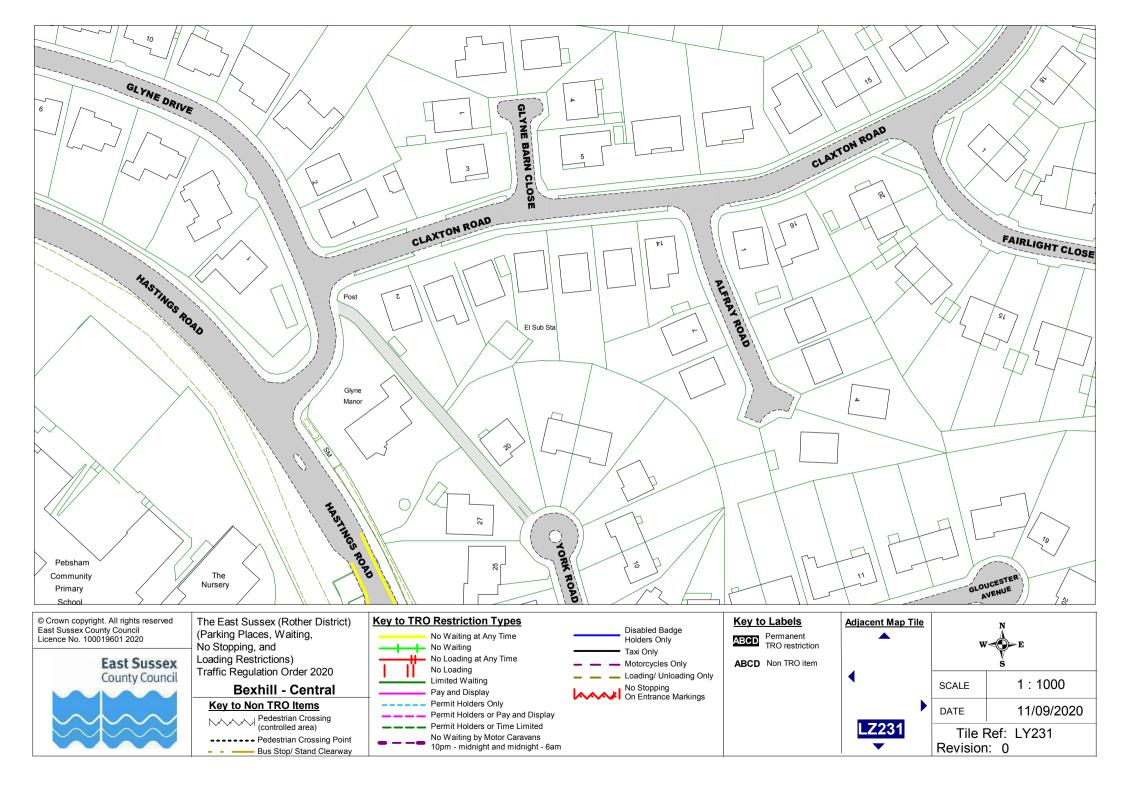


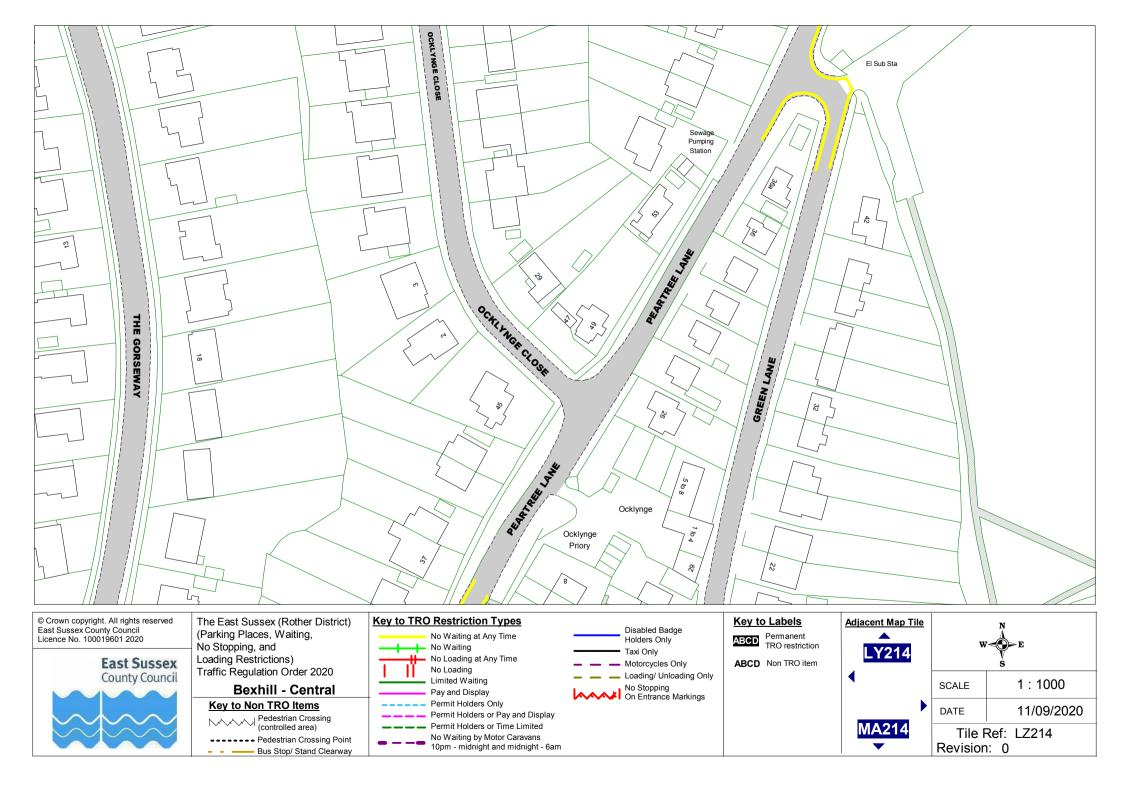


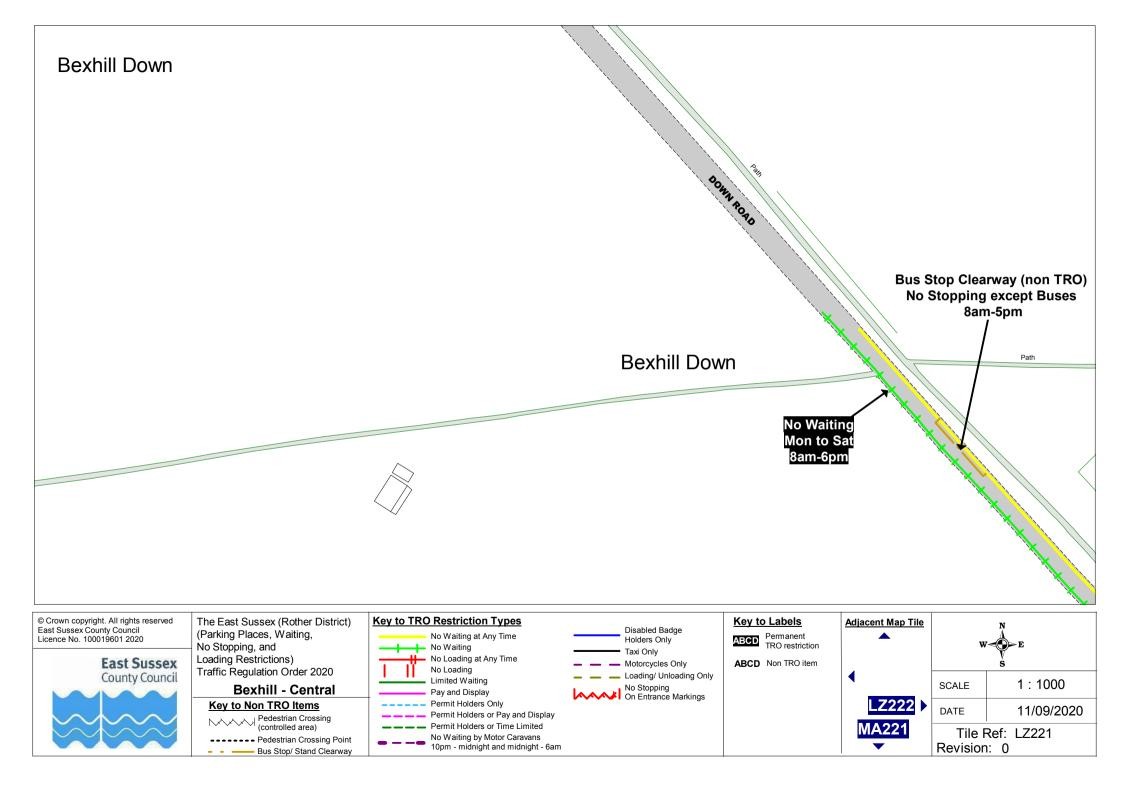


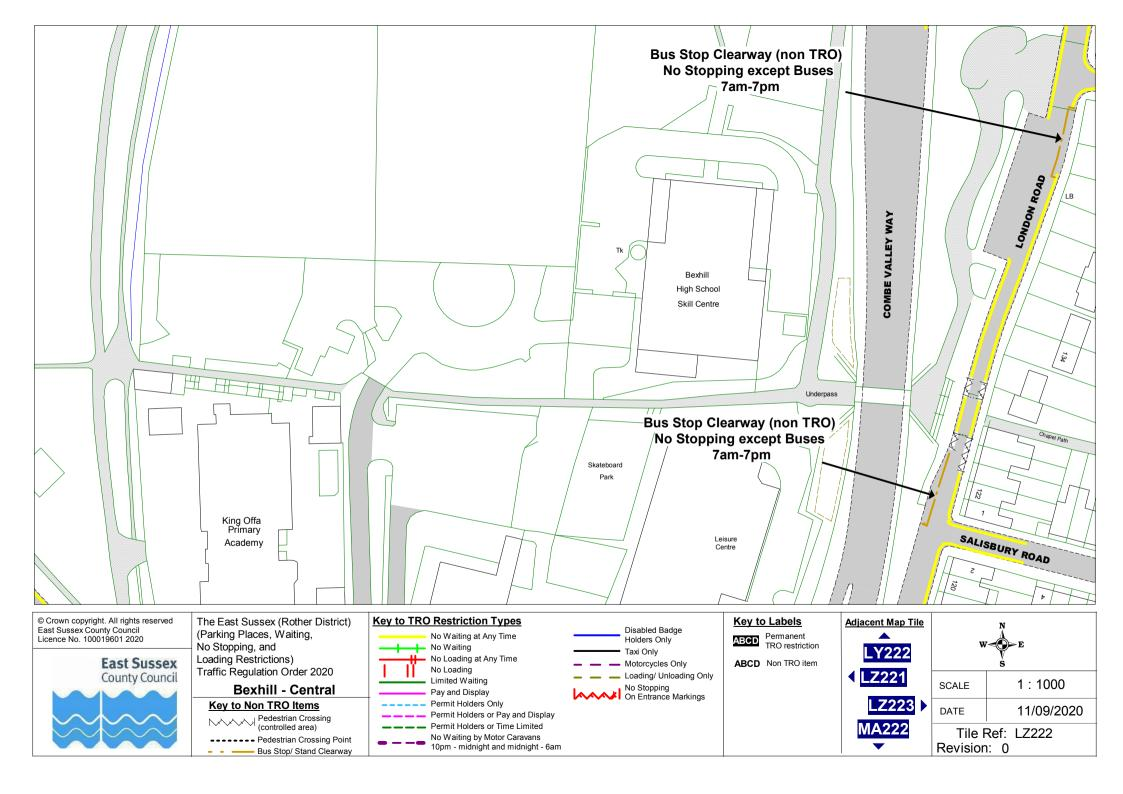


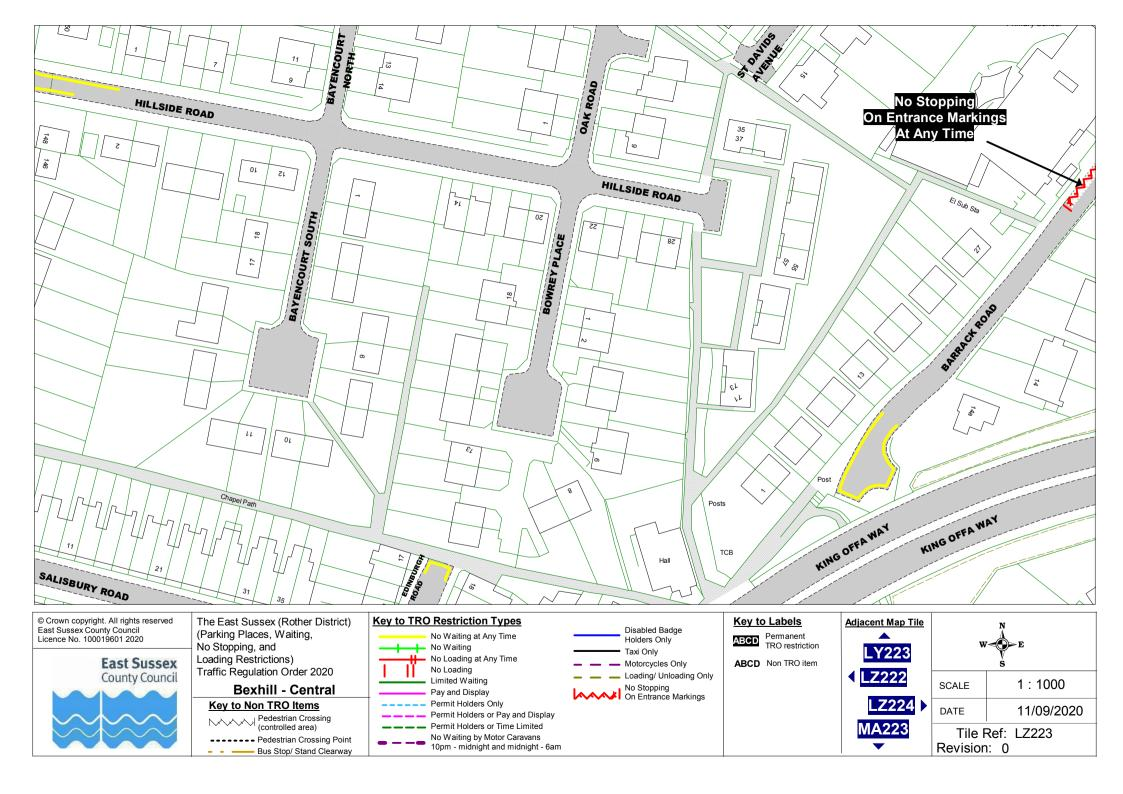


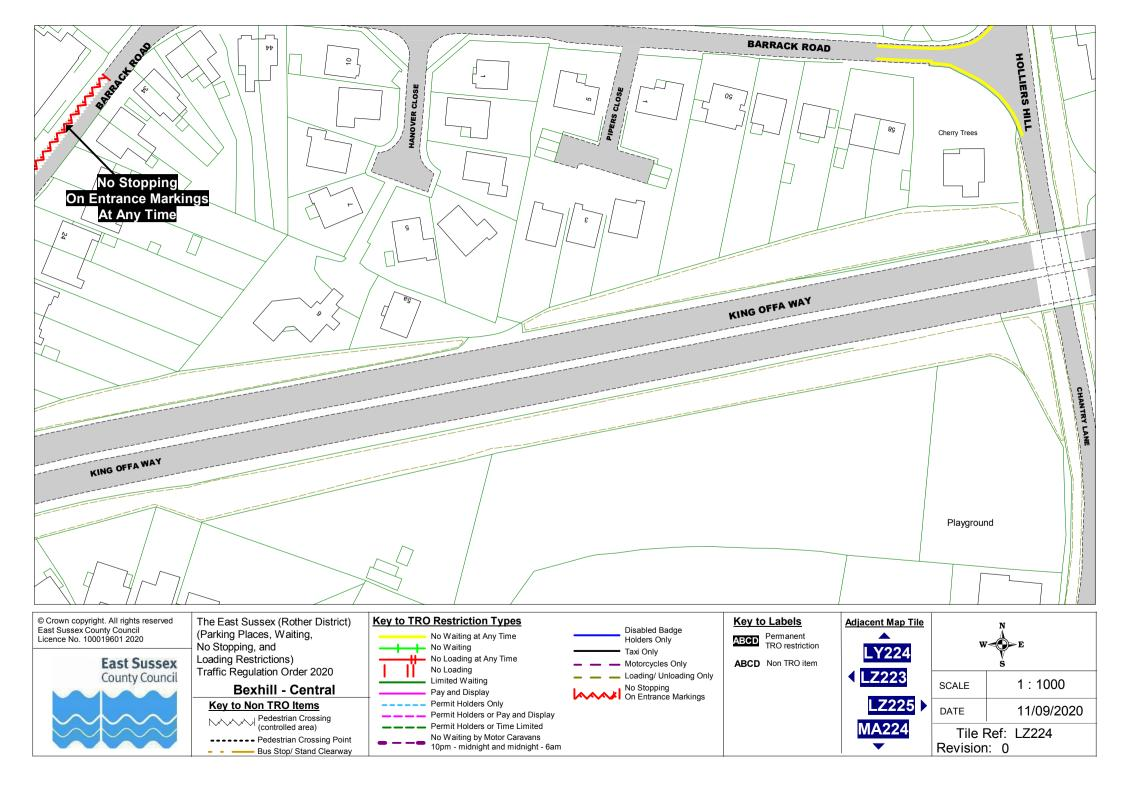


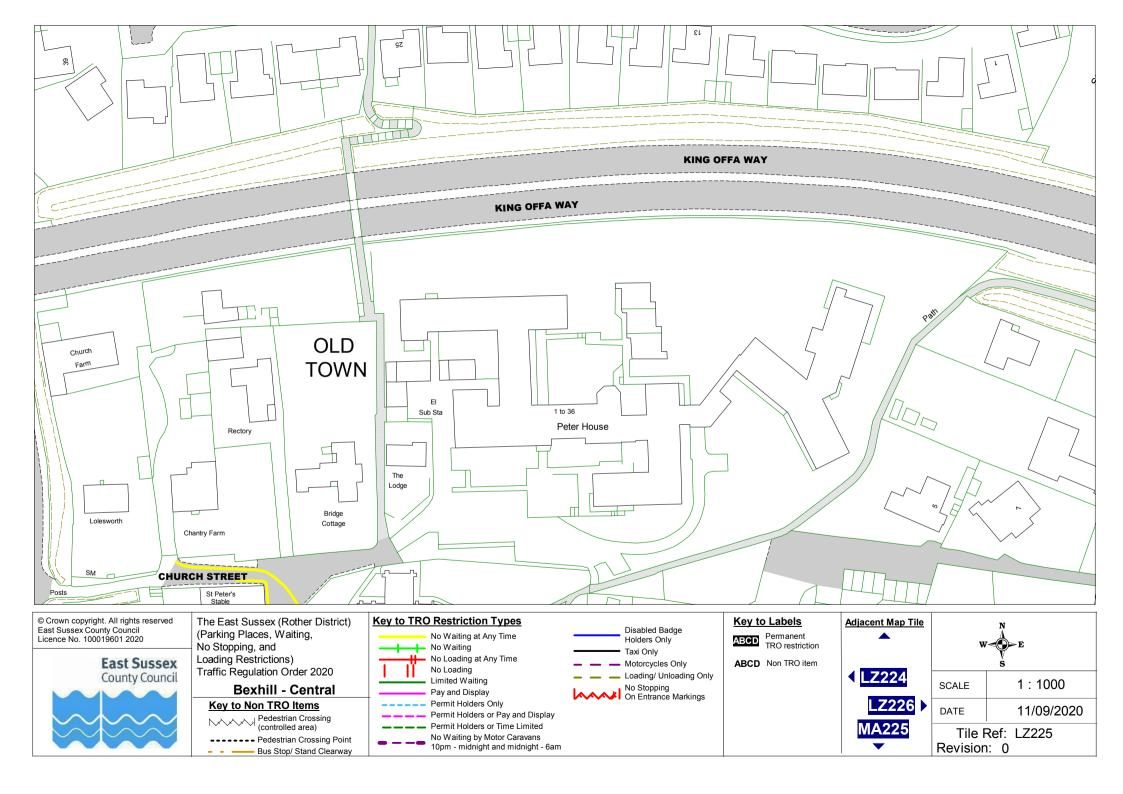


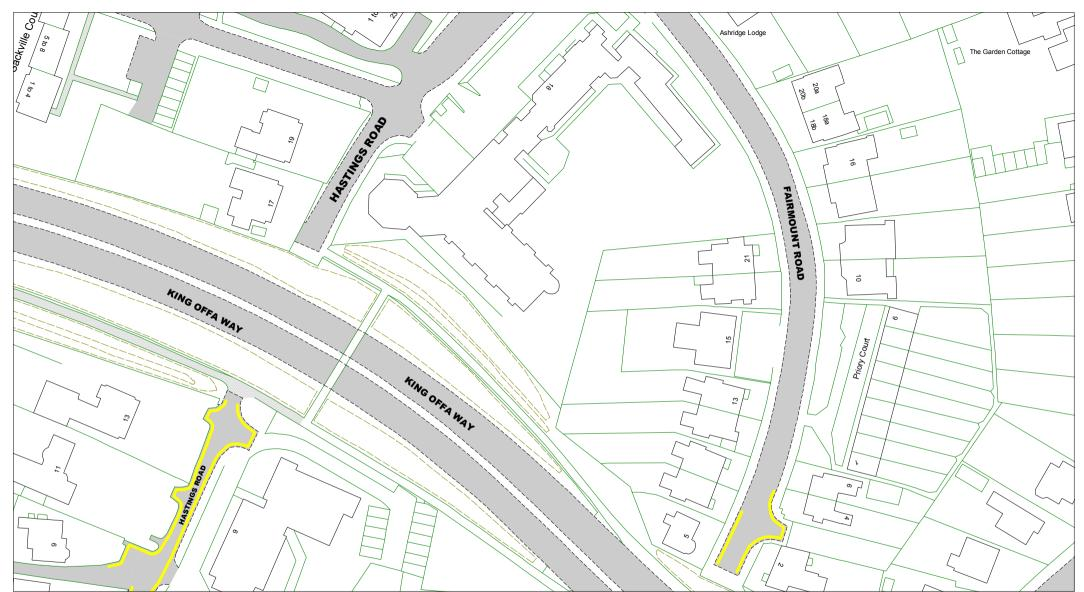












© Crown copyright. All rights reserved East Sussex County Council Licence No. 100019601 2020

> East Sussex County Council

The East Sussex (Rother District) (Parking Places, Waiting, No Stopping, and Loading Restrictions) Traffic Regulation Order 2020

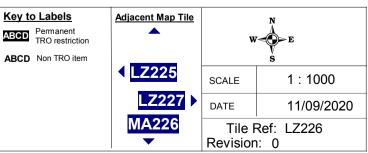
Bexhill - Central Key to Non TRO Items

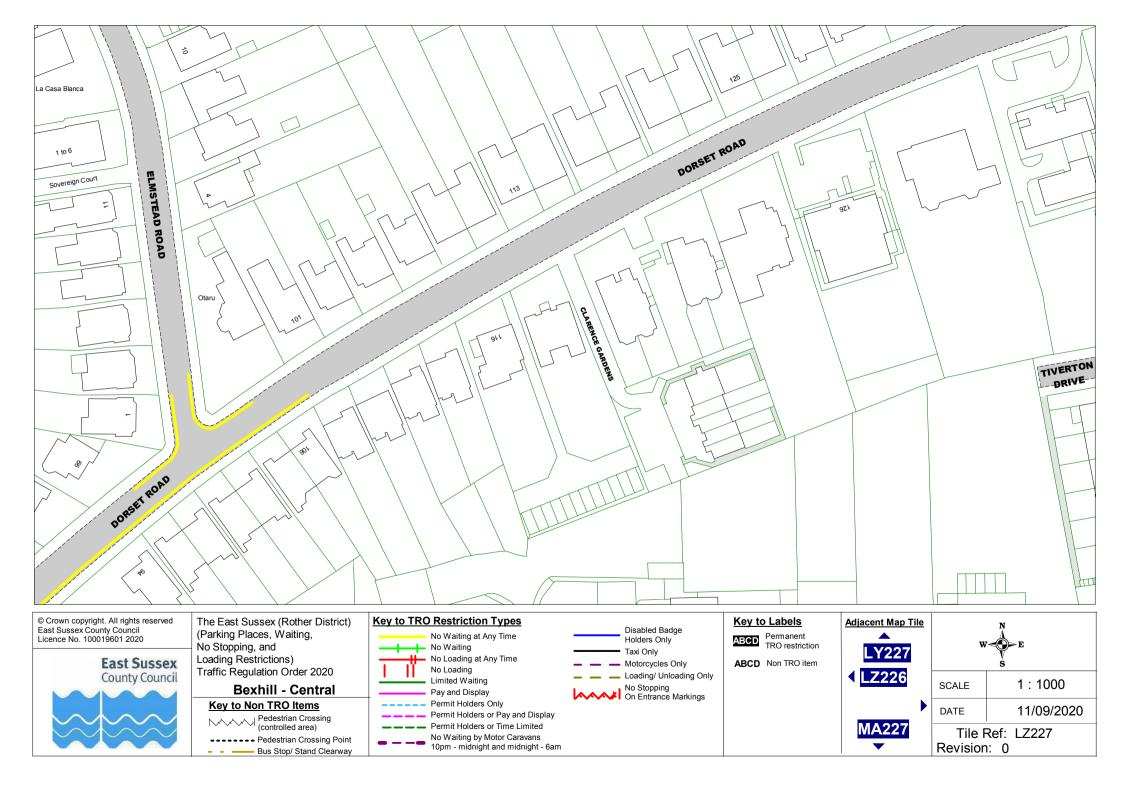
Pedestrian Crossing (controlled area) Pedestrian Crossing Point Bus Stop/ Stand Clearway

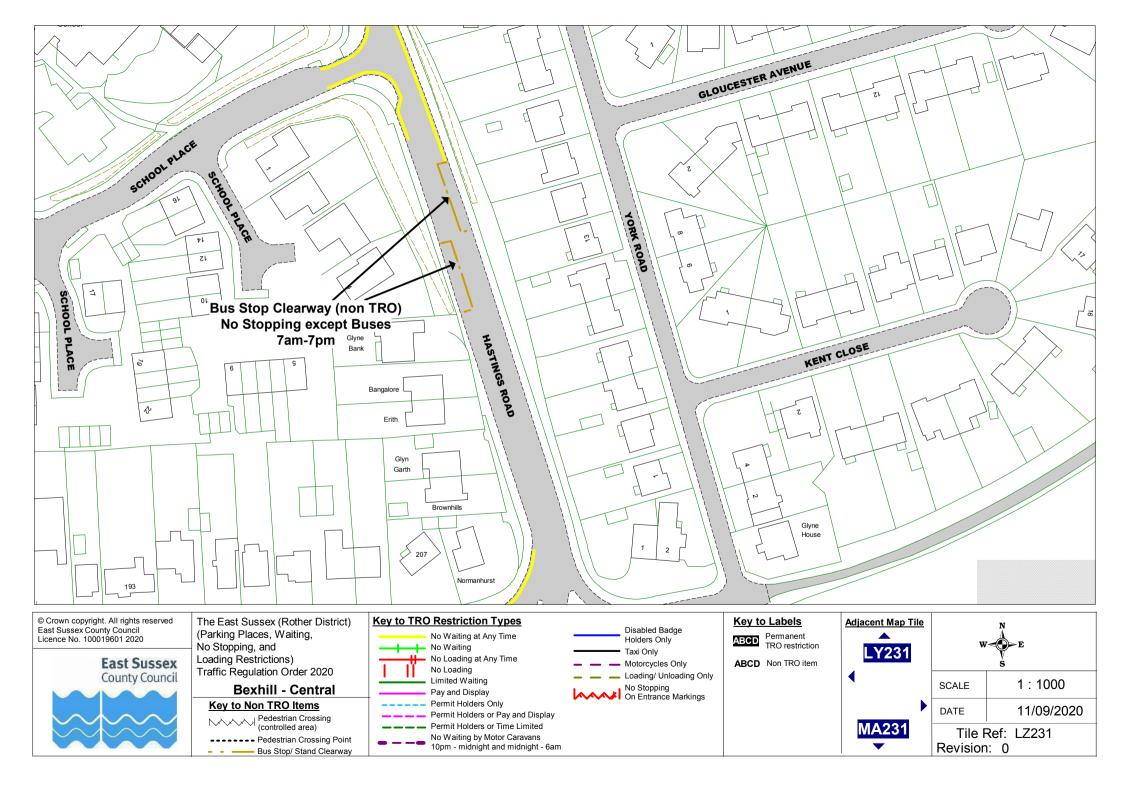
Key to TRO Restriction Types

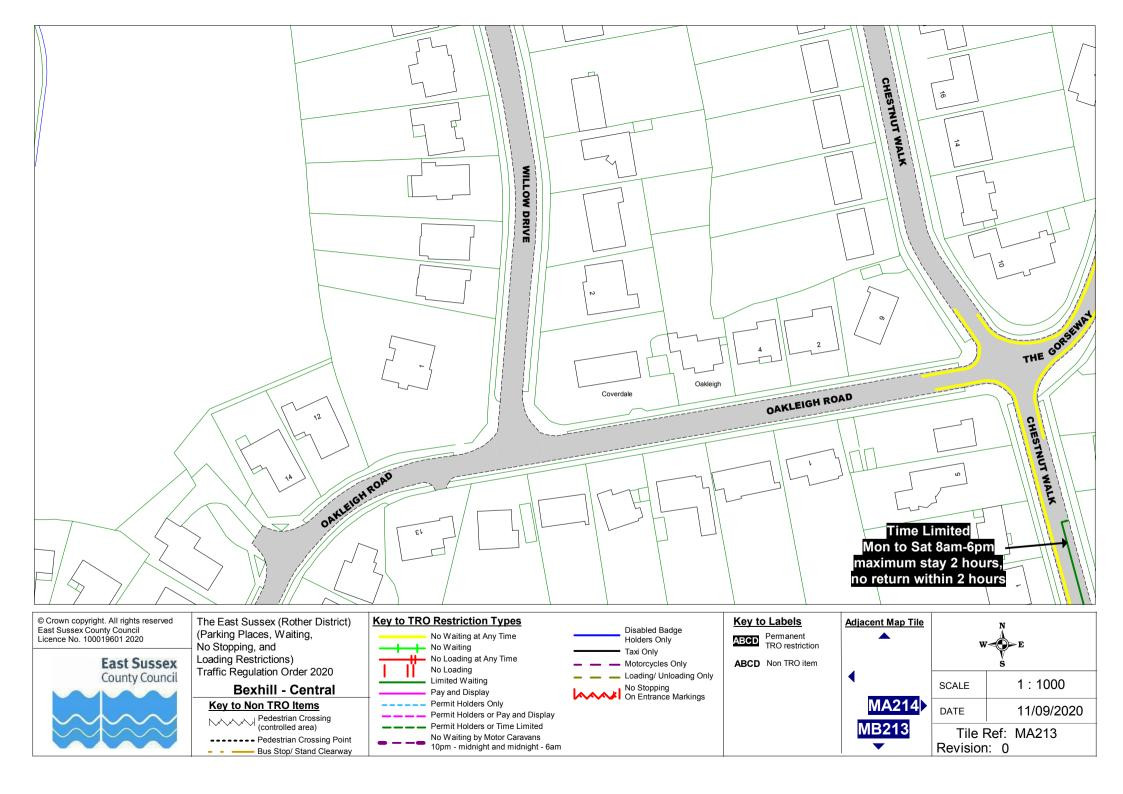


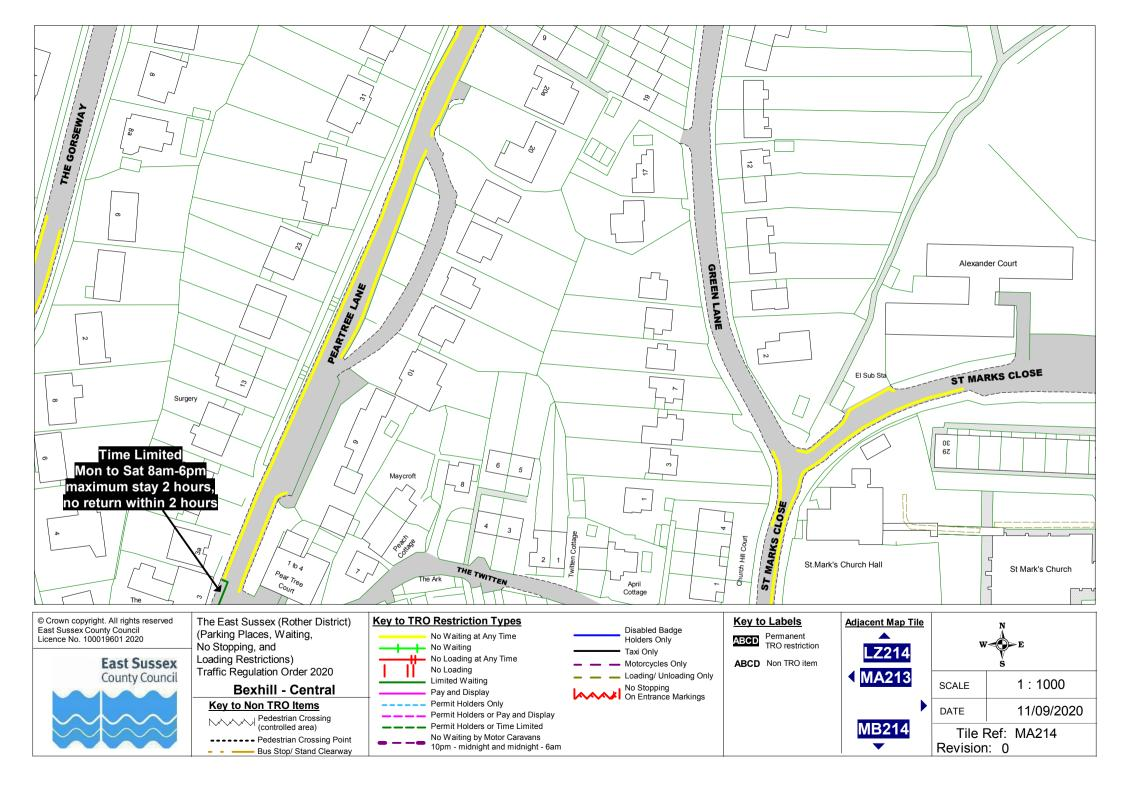


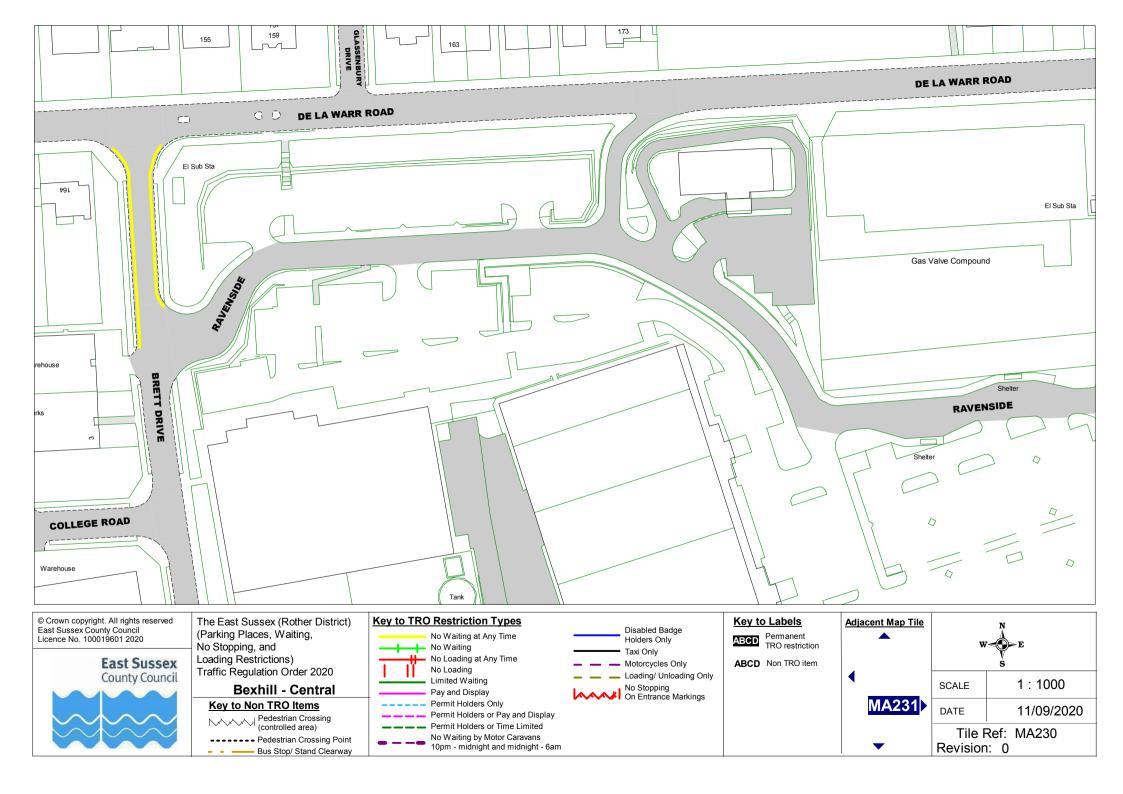


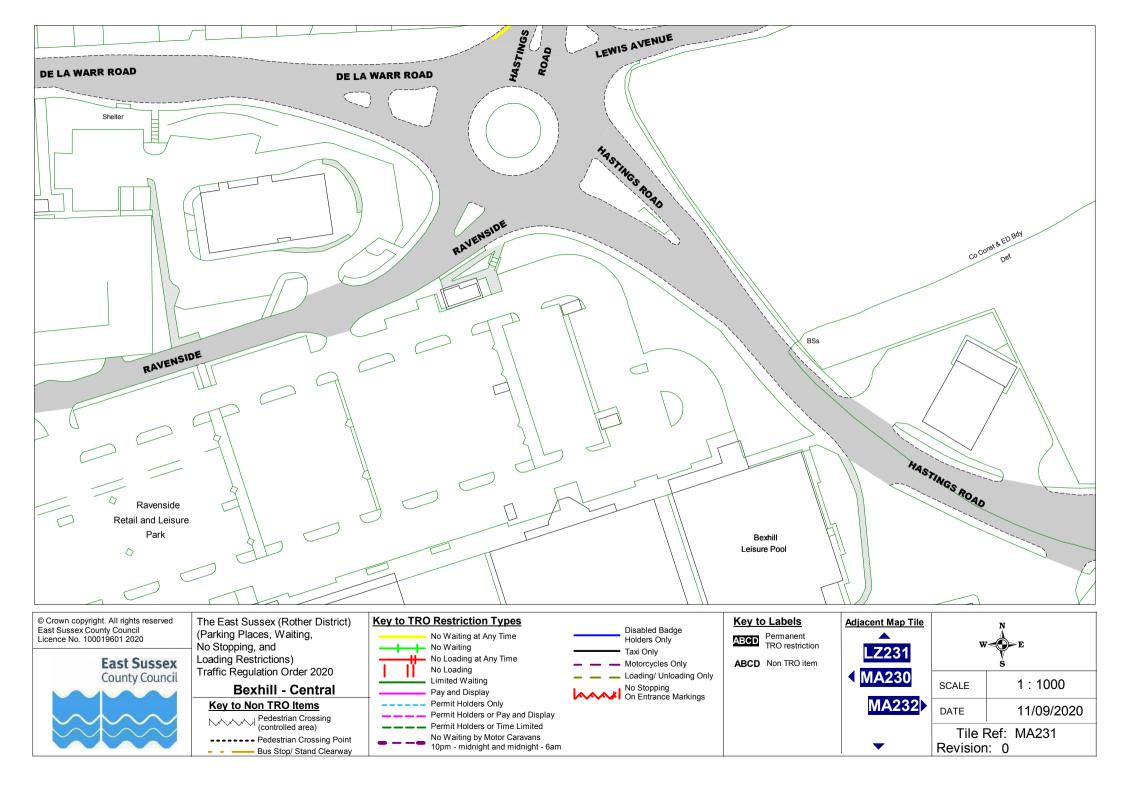


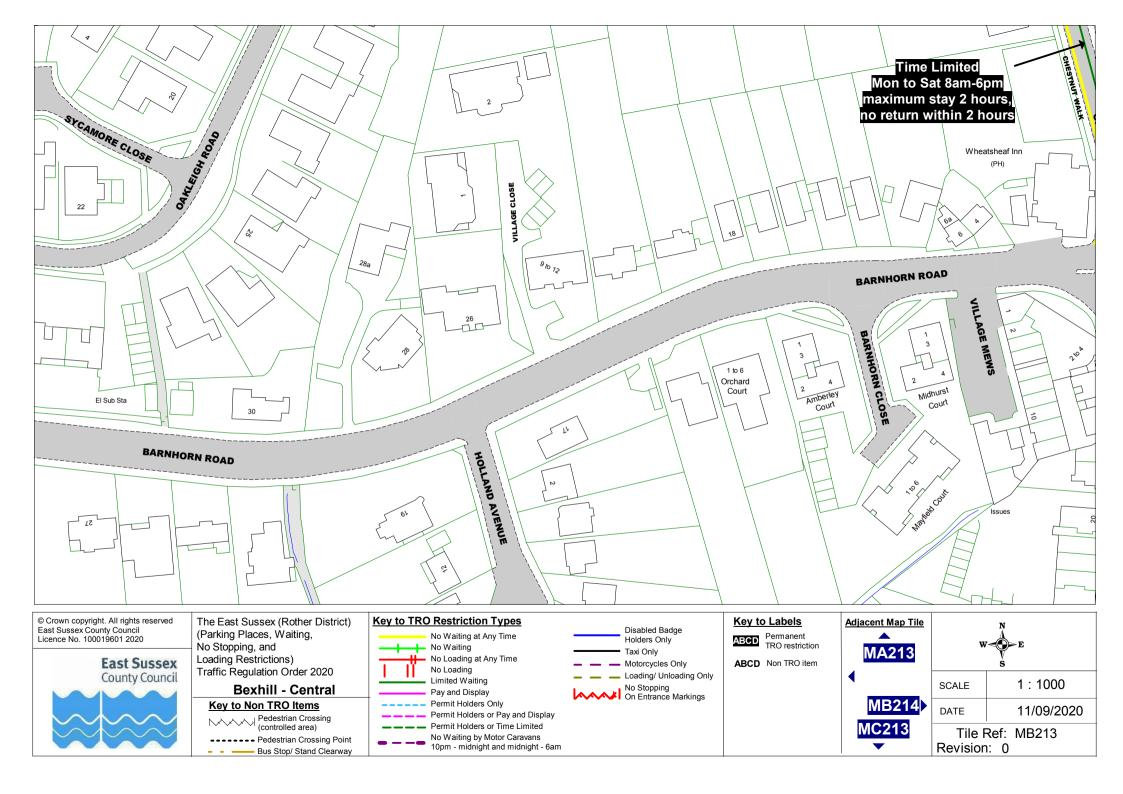


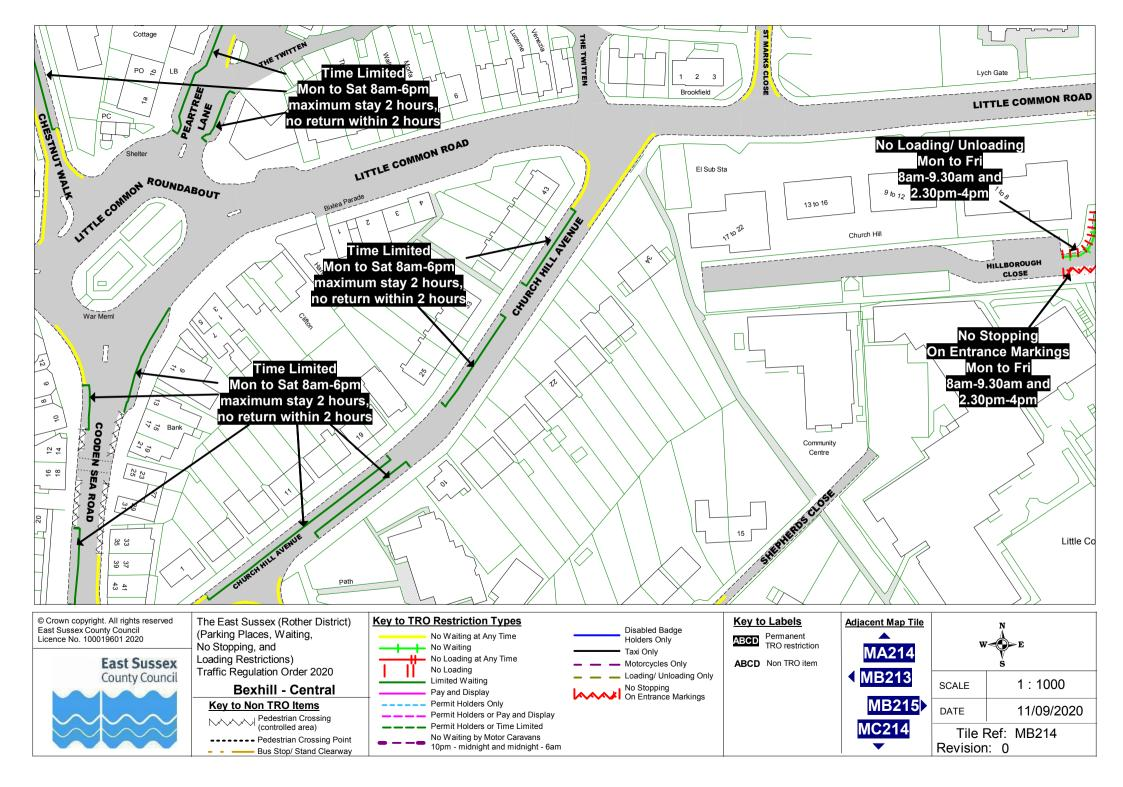


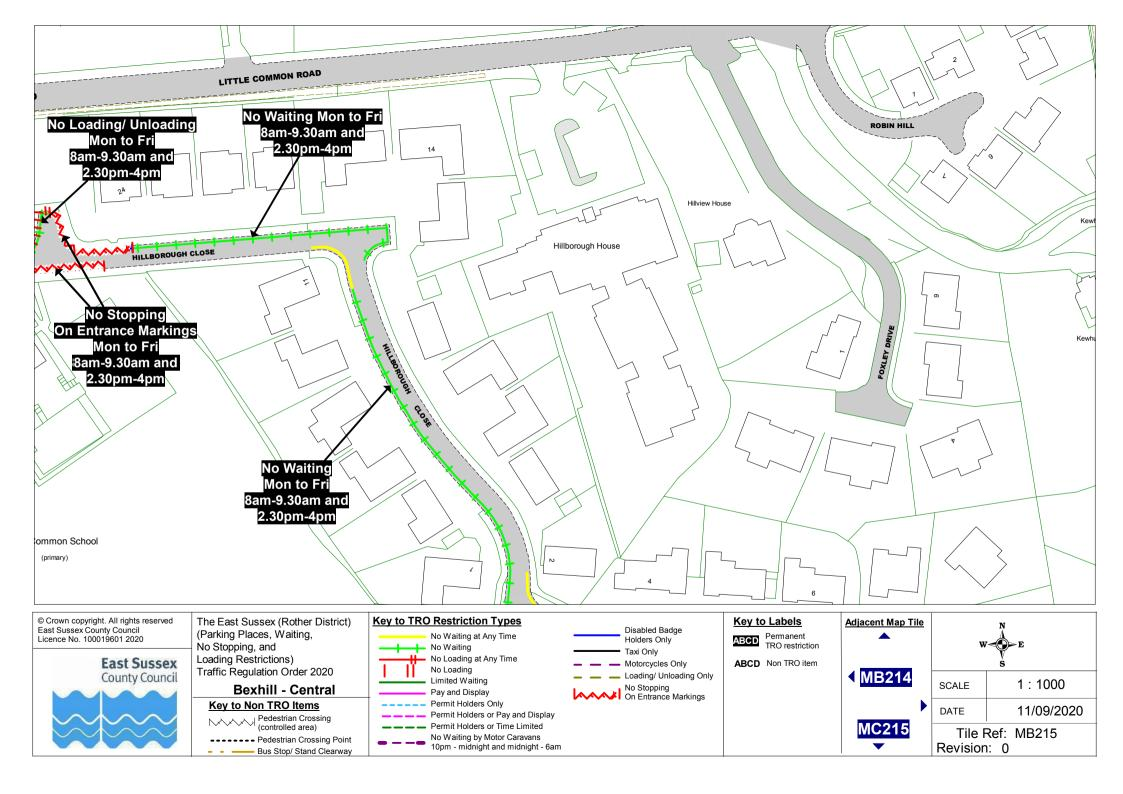


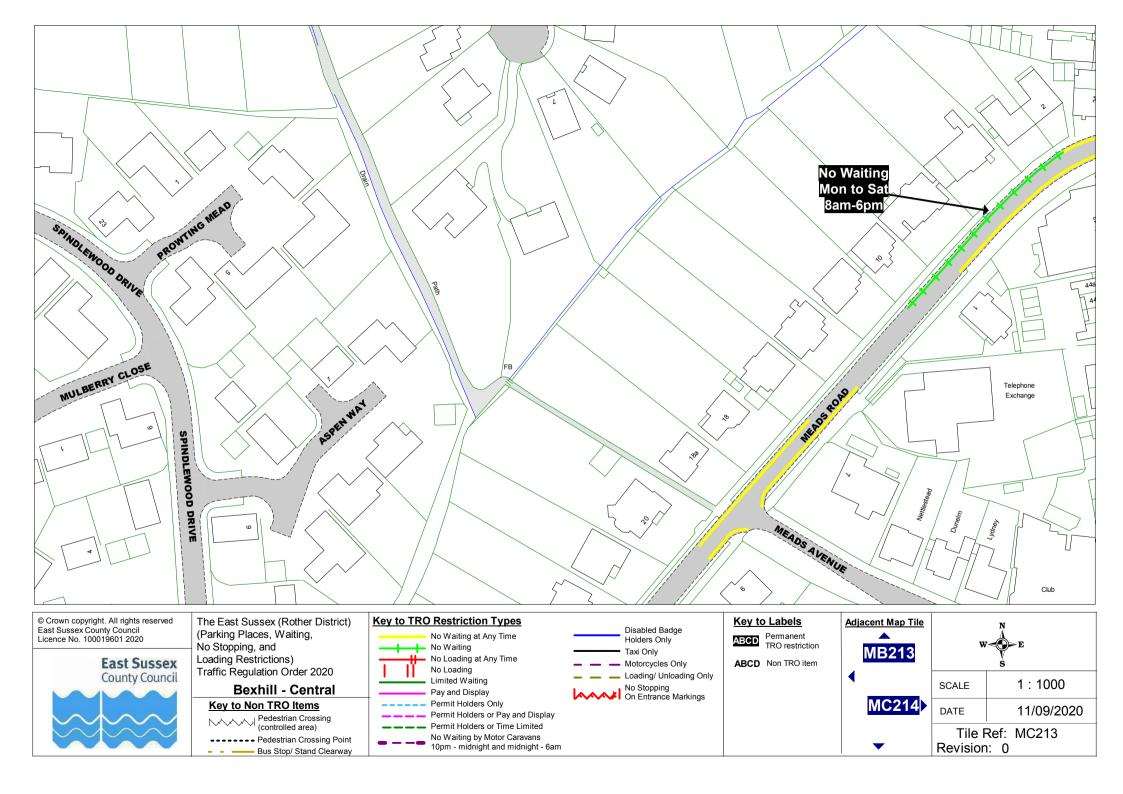


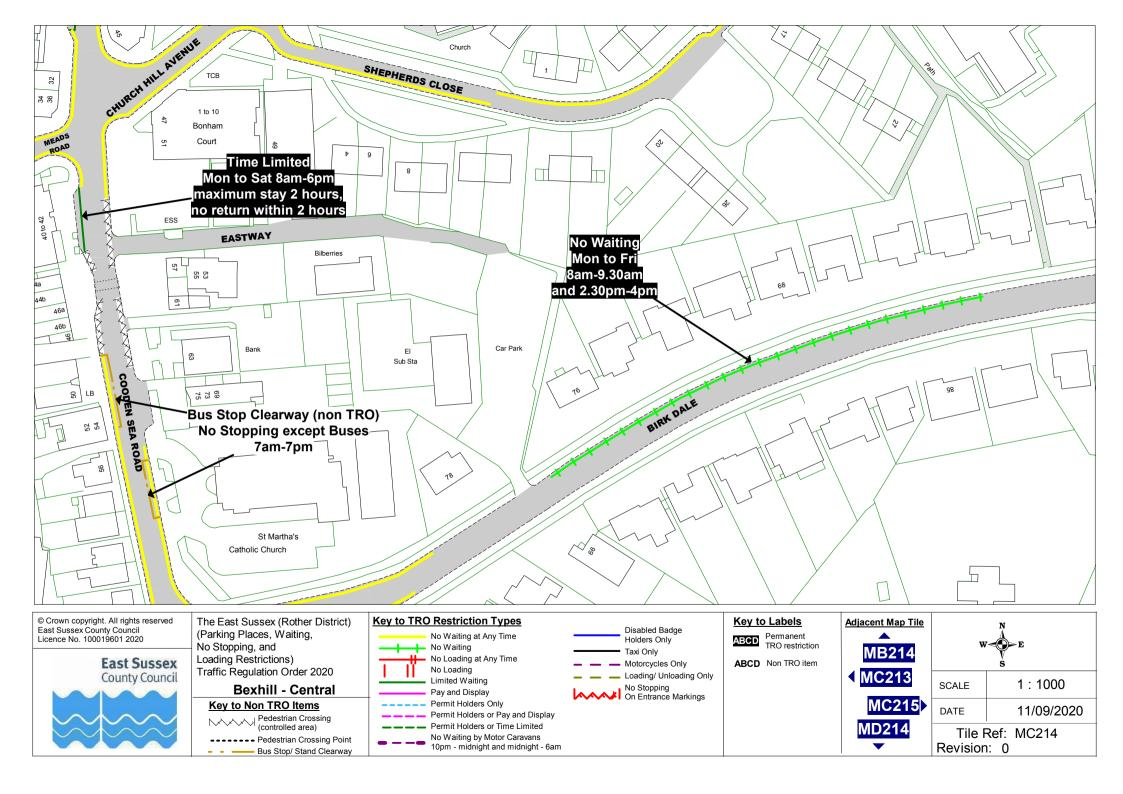


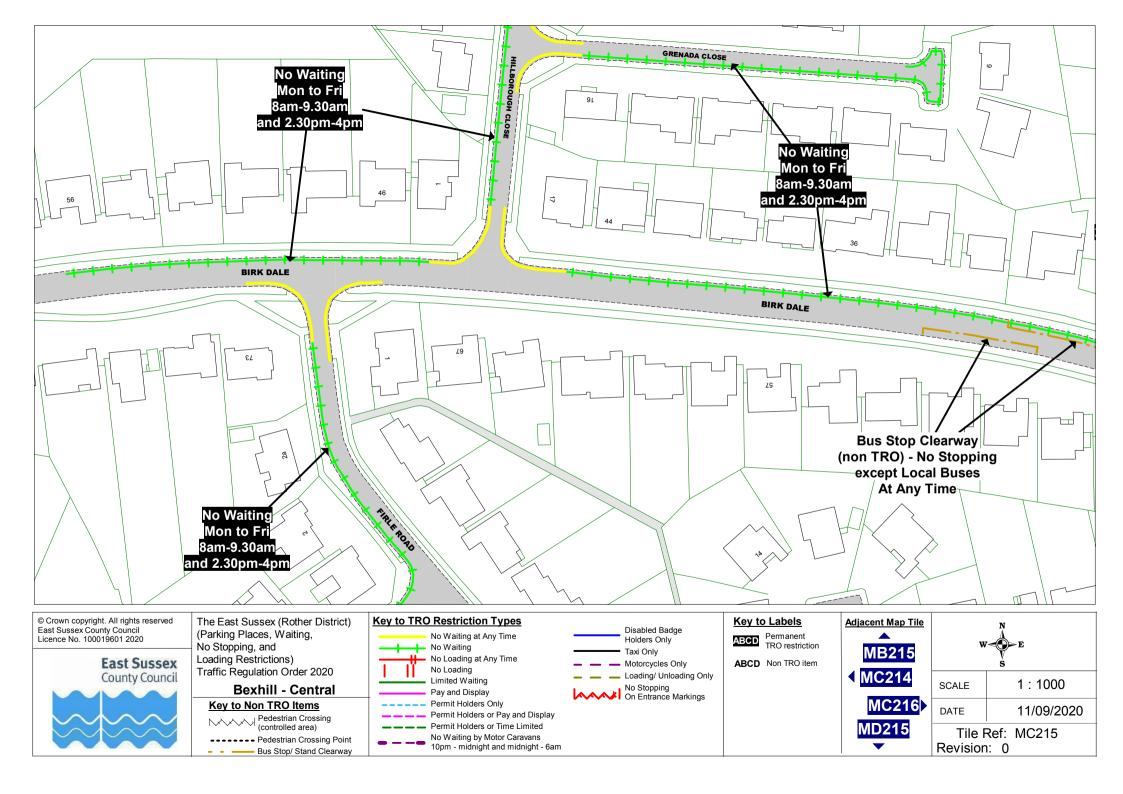


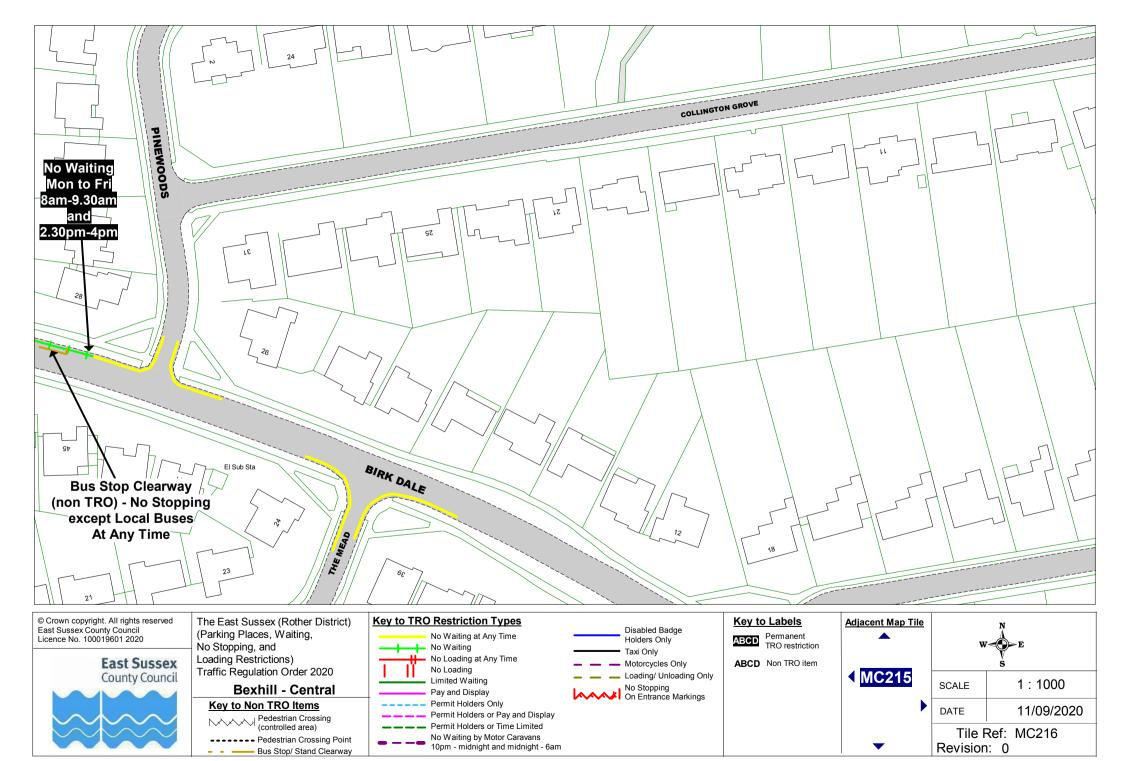


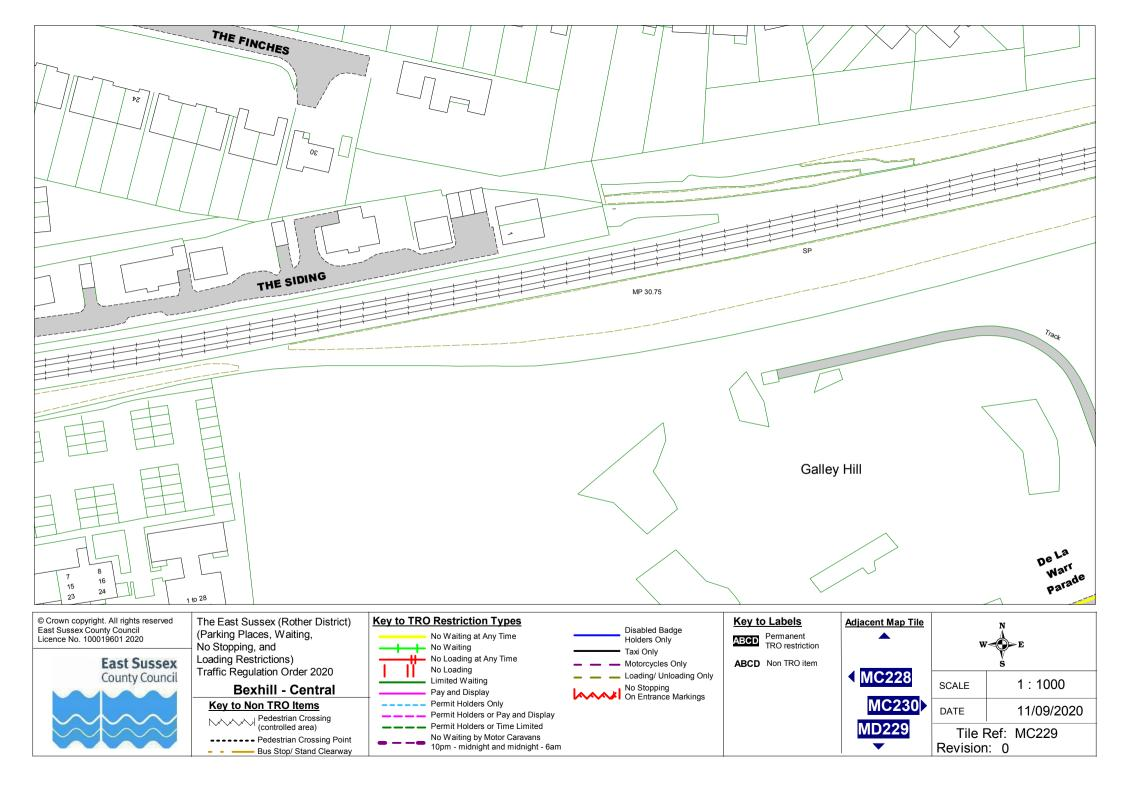


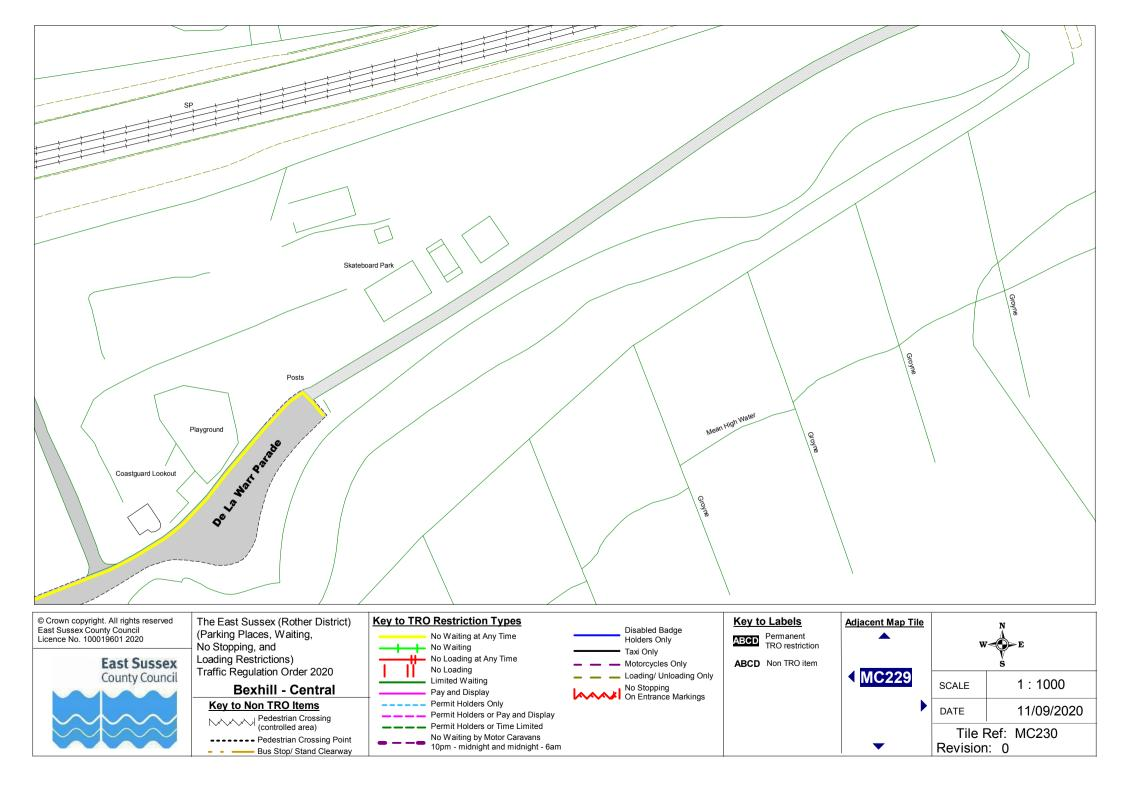


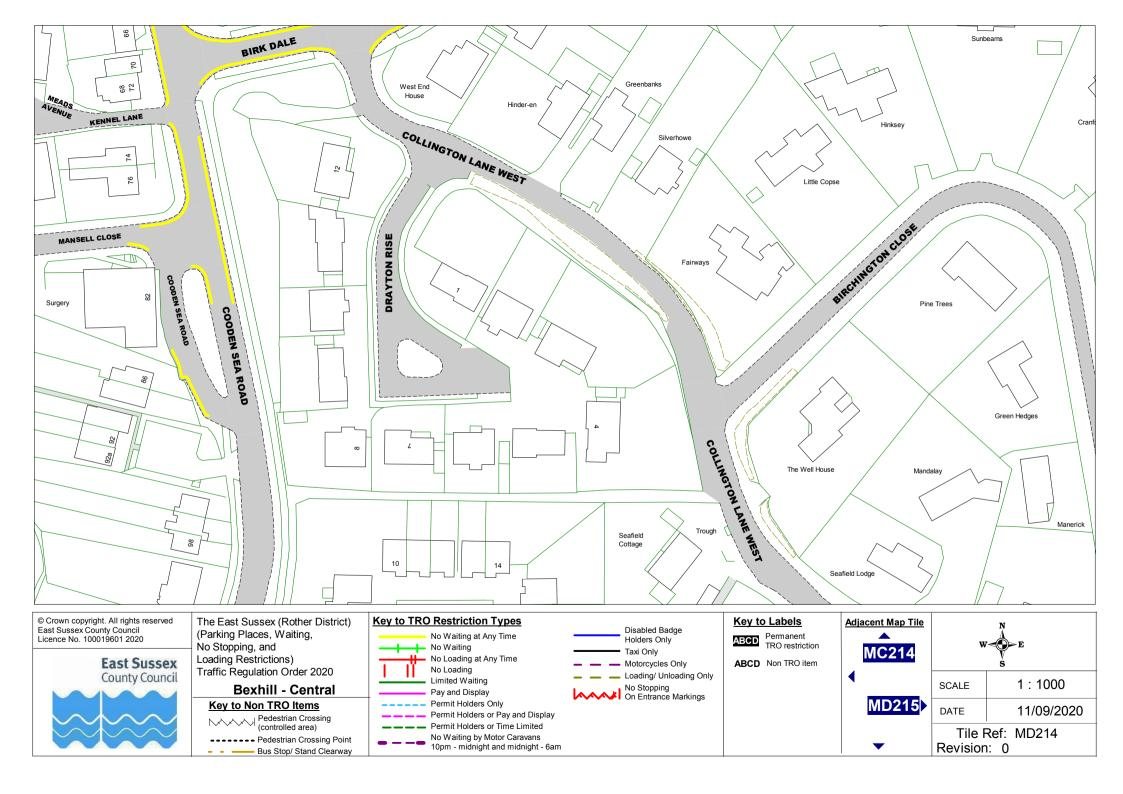


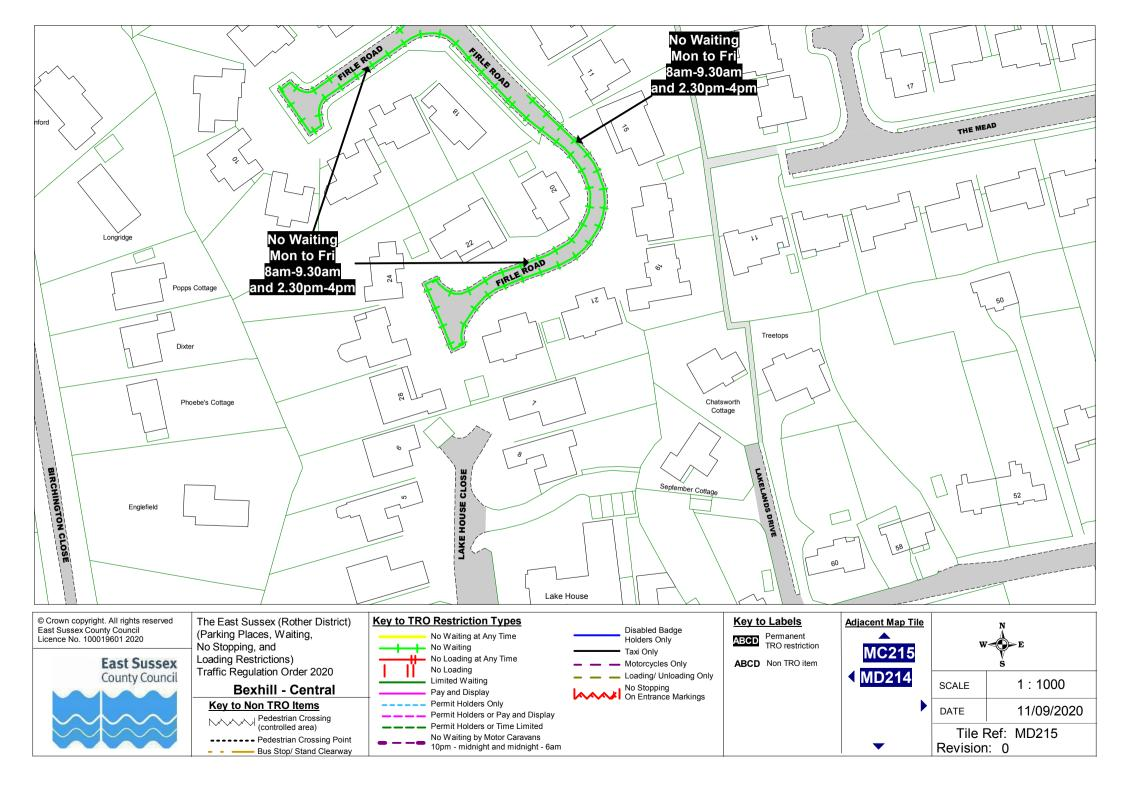


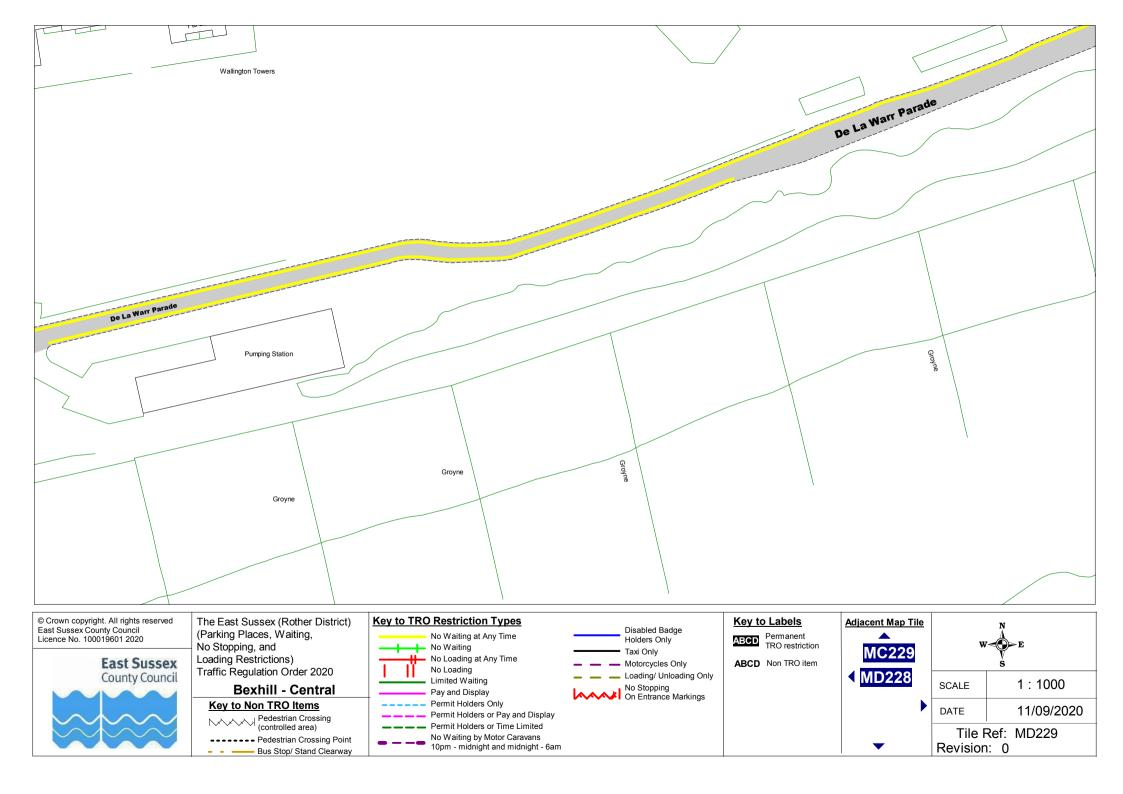


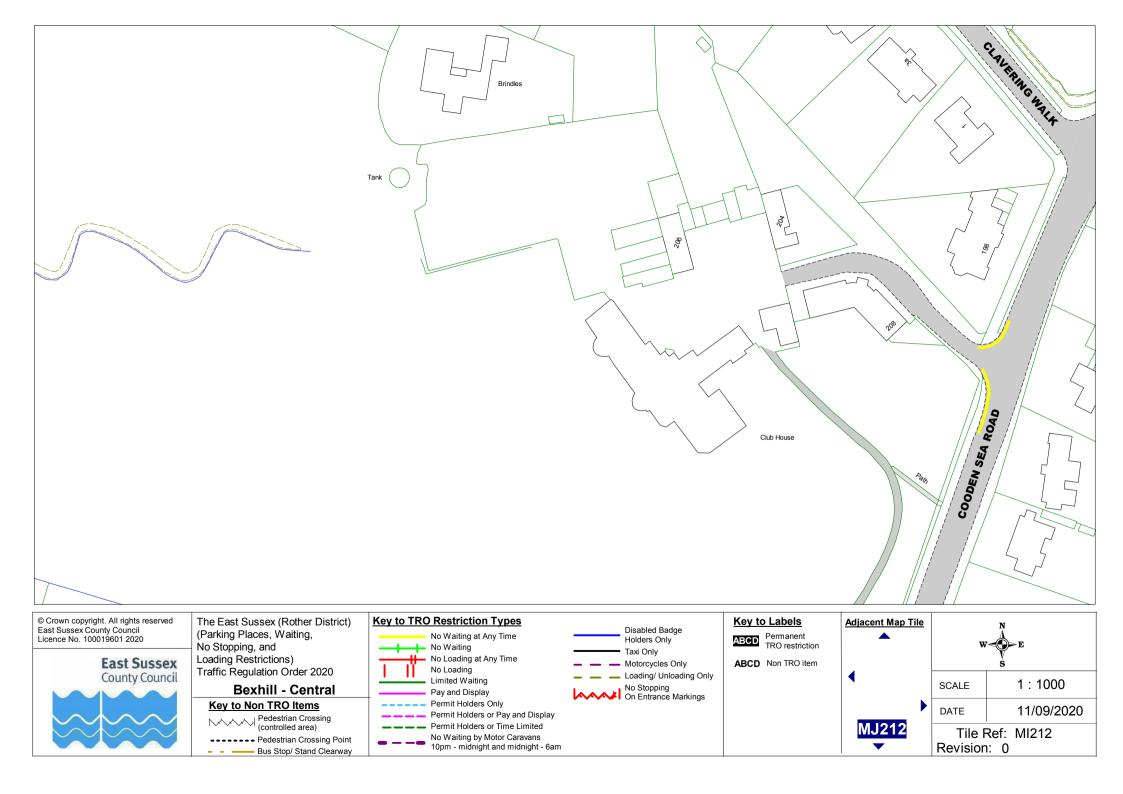


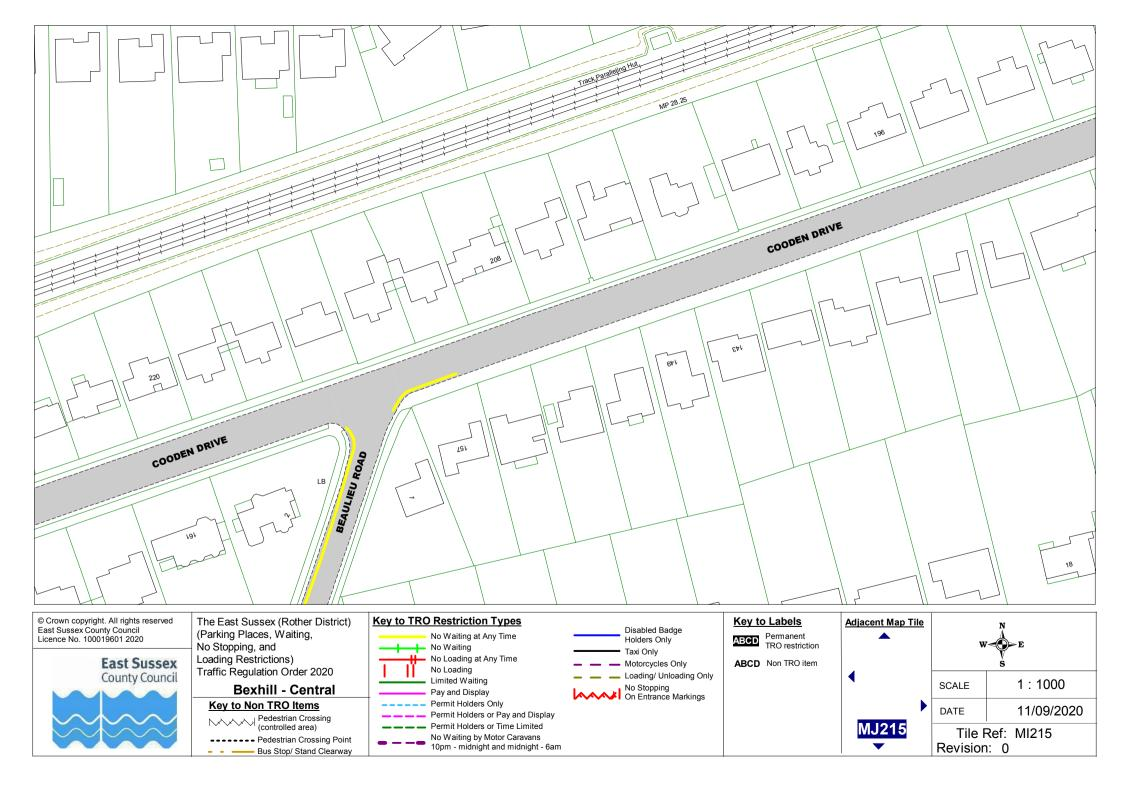


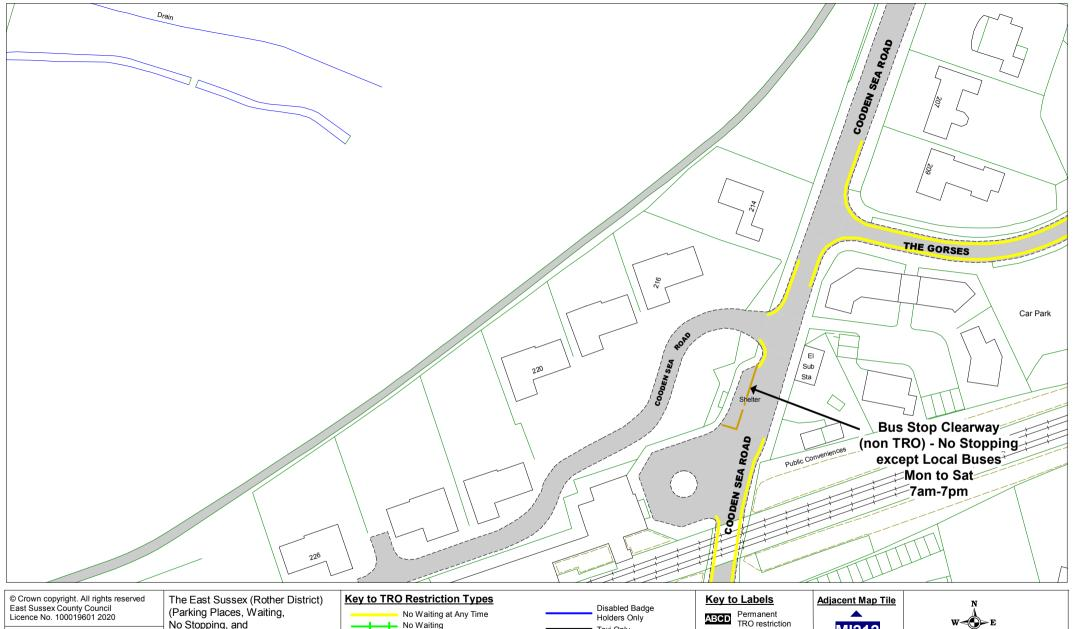












East Sussex County Council Licence No. 100019601 2020

> **East Sussex County Council**

(Parking Places, Waiting, No Stopping, and Loading Restrictions)

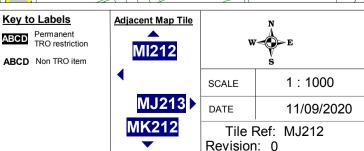
Traffic Regulation Order 2020 **Bexhill - Central**

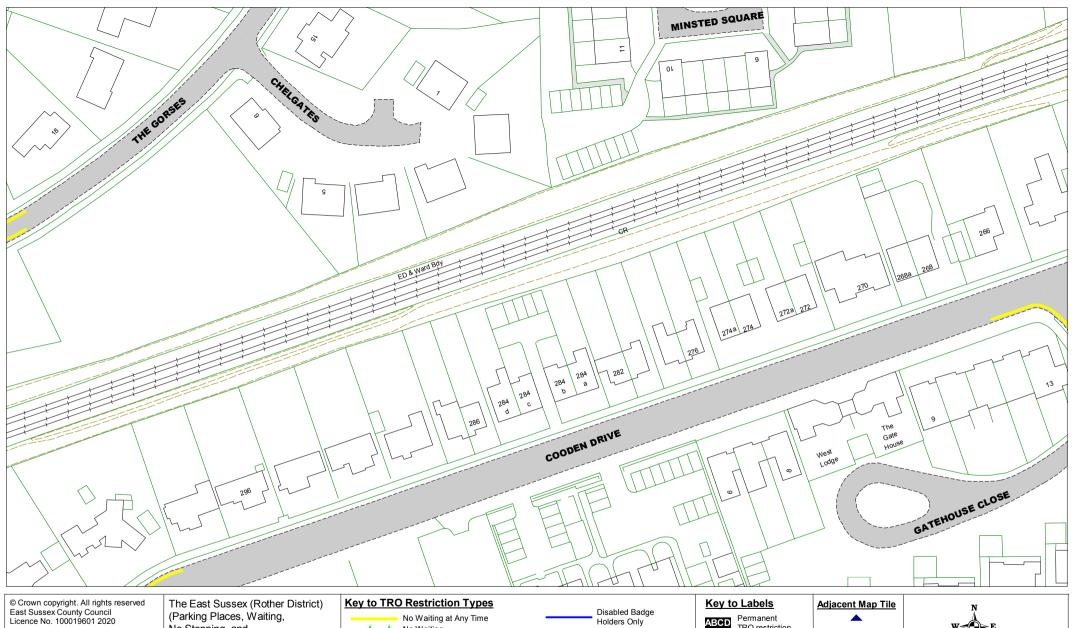
Key to Non TRO Items

Pedestrian Crossing (controlled area) ---- Pedestrian Crossing Point Bus Stop/ Stand Clearway











The East Sussex (Rother Distric (Parking Places, Waiting, No Stopping, and Loading Restrictions) Traffic Regulation Order 2020

Bexhill - Central Key to Non TRO Items

Pedestrian Crossing (controlled area) Pedestrian Crossing Point Bus Stop/ Stand Clearway





	ABCD	Permanent TRO restriction	
,	ABCD	Non TRO item	

Adjacent Map Tile		
▲ MJ212	SCALE	1 : 1000
MJ214	DATE	11/09/2020
MK213	Tile Ref: MJ213 Revision: 0	



© Crown copyright. All rights reserved East Sussex County Council Licence No. 100019601 2020

> East Sussex **County Council**



Key to Non TRO Items

NA.

- -

Pedestrian Crossing (controlled area)

Bus Stop/ Stand Clearway


---- Pedestrian Crossing Point

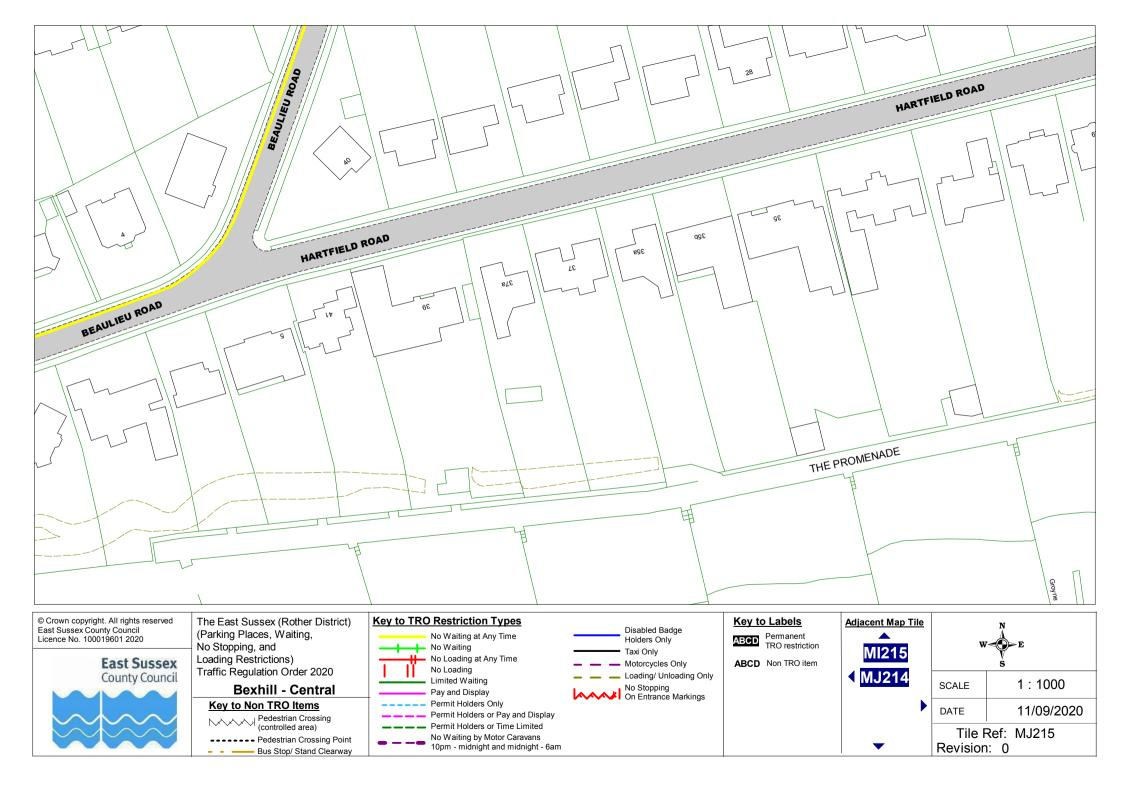
Key to TRO Restriction Types No Waiting at Any Time

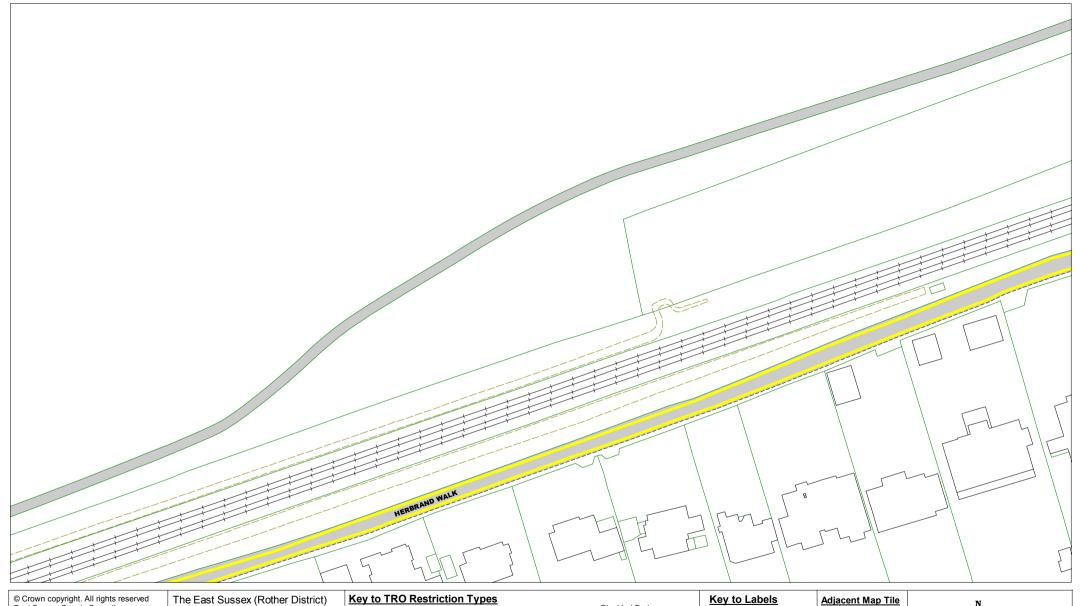




Key to Labels







© Crown copyright. All rights reserved East Sussex County Council Licence No. 100019601 2020

> **East Sussex County Council**

The East Sussex (Rother District) (Parking Places, Waiting, No Stopping, and Loading Restrictions) Traffic Regulation Order 2020

Bexhill - Central Key to Non TRO Items

Pedestrian Crossing (controlled area) N× ---- Pedestrian Crossing Point Bus Stop/ Stand Clearway

Key to TRO Restriction Types

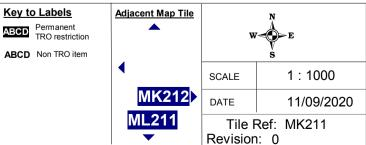


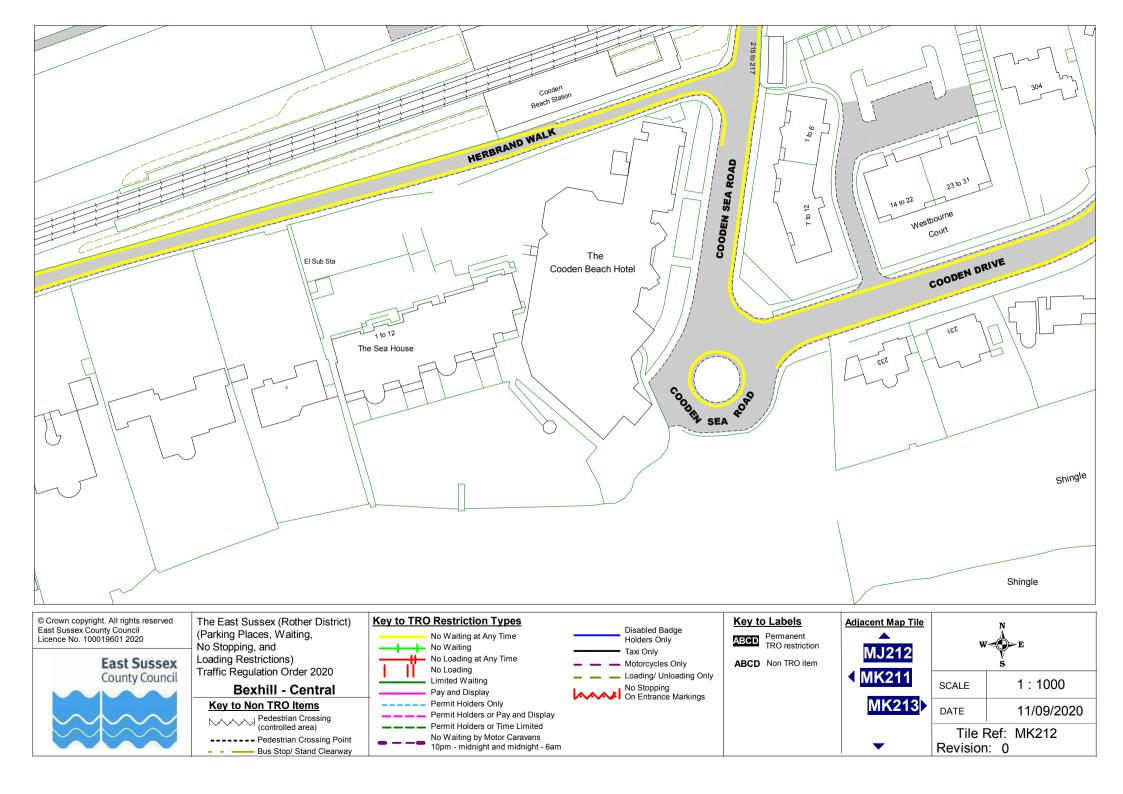


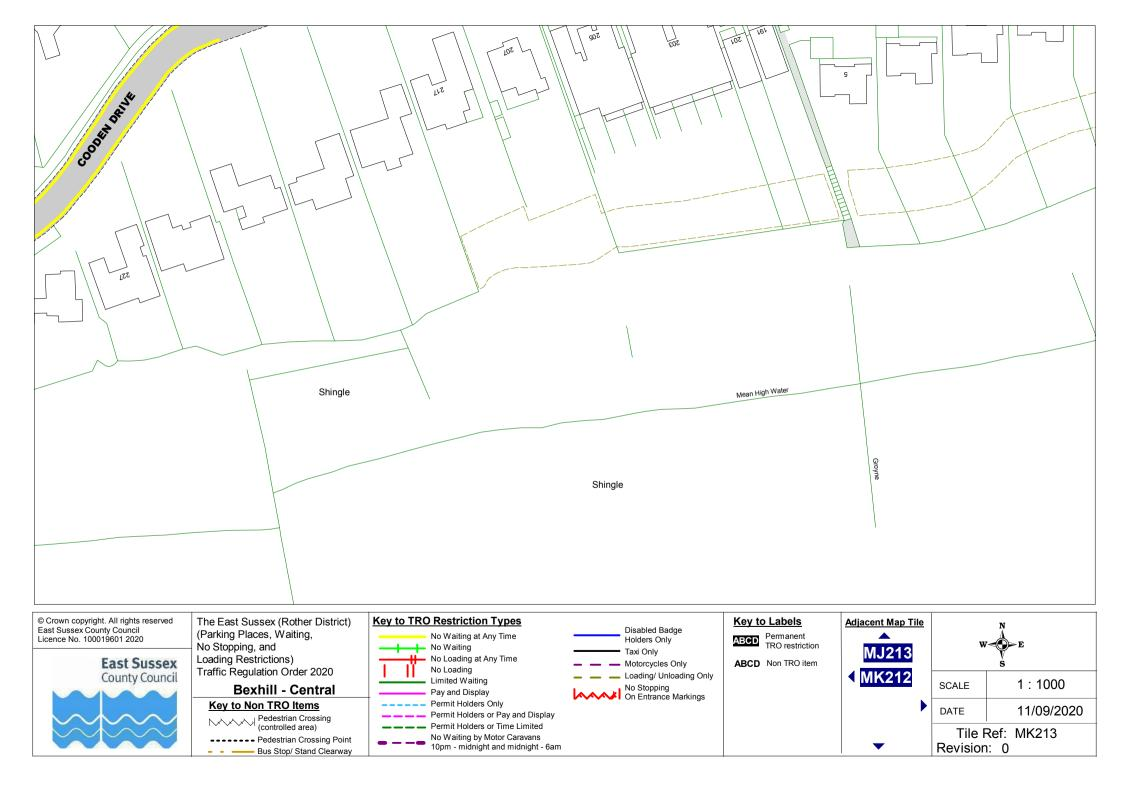
Loading/ Unloading Only

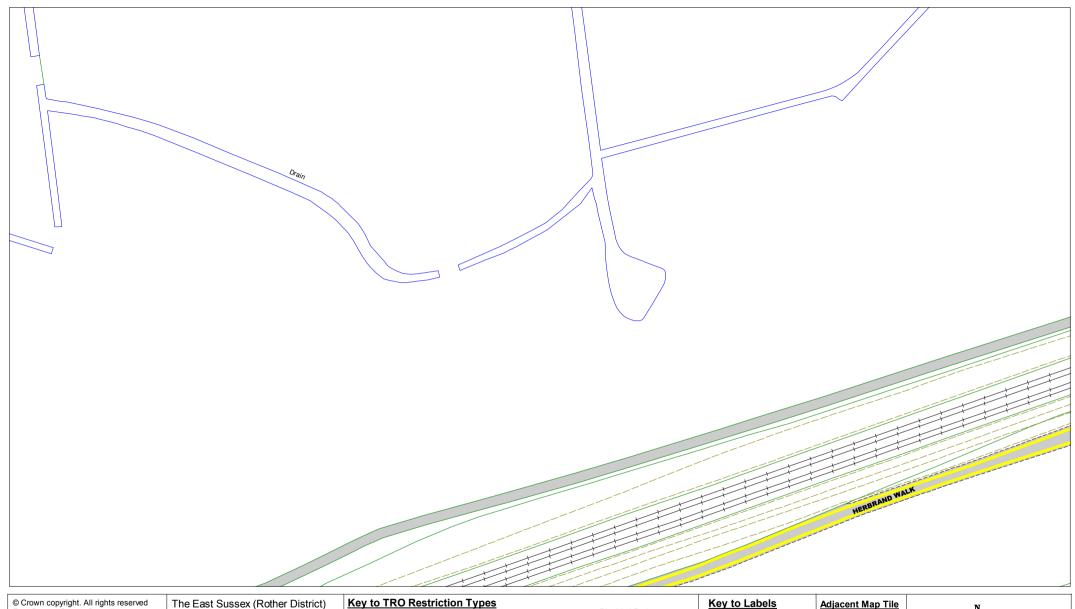
ABCD Non TRO item




















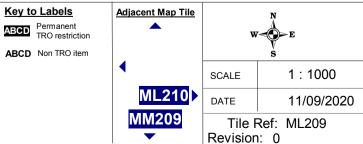
Key to Non TRO Items

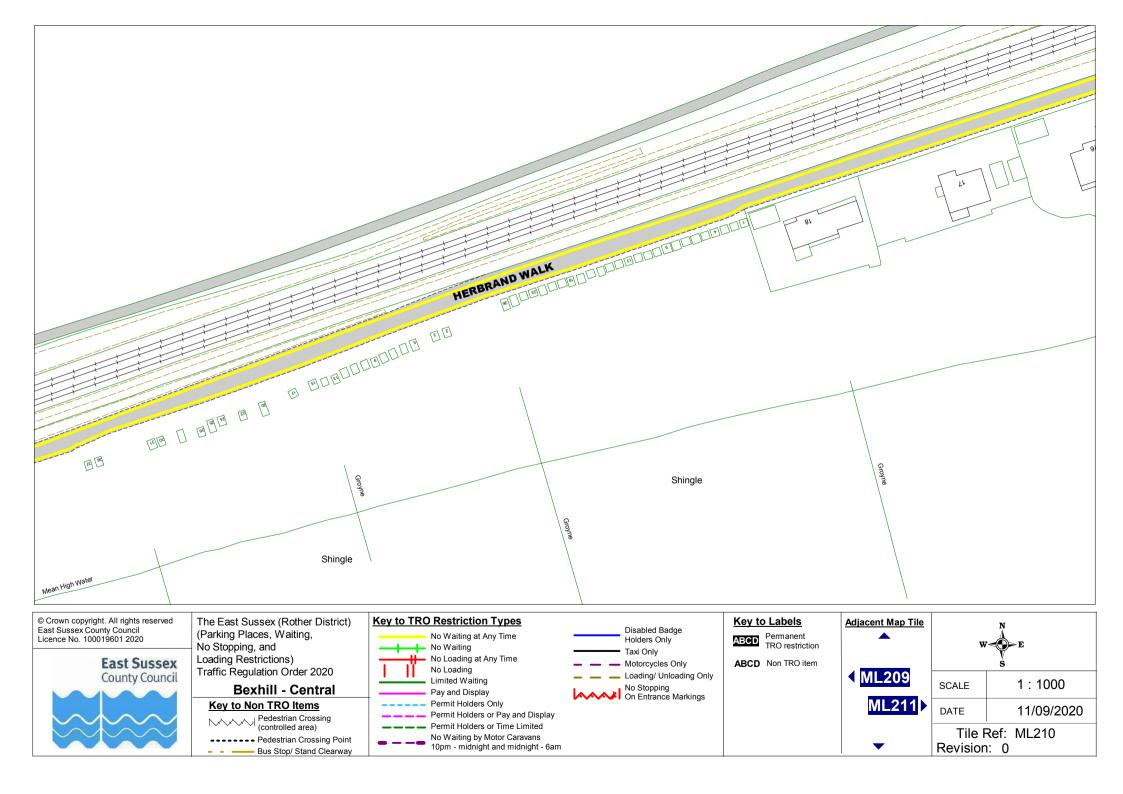
Pedestrian Crossing (controlled area) NX ---- Pedestrian Crossing Point Bus Stop/ Stand Clearway

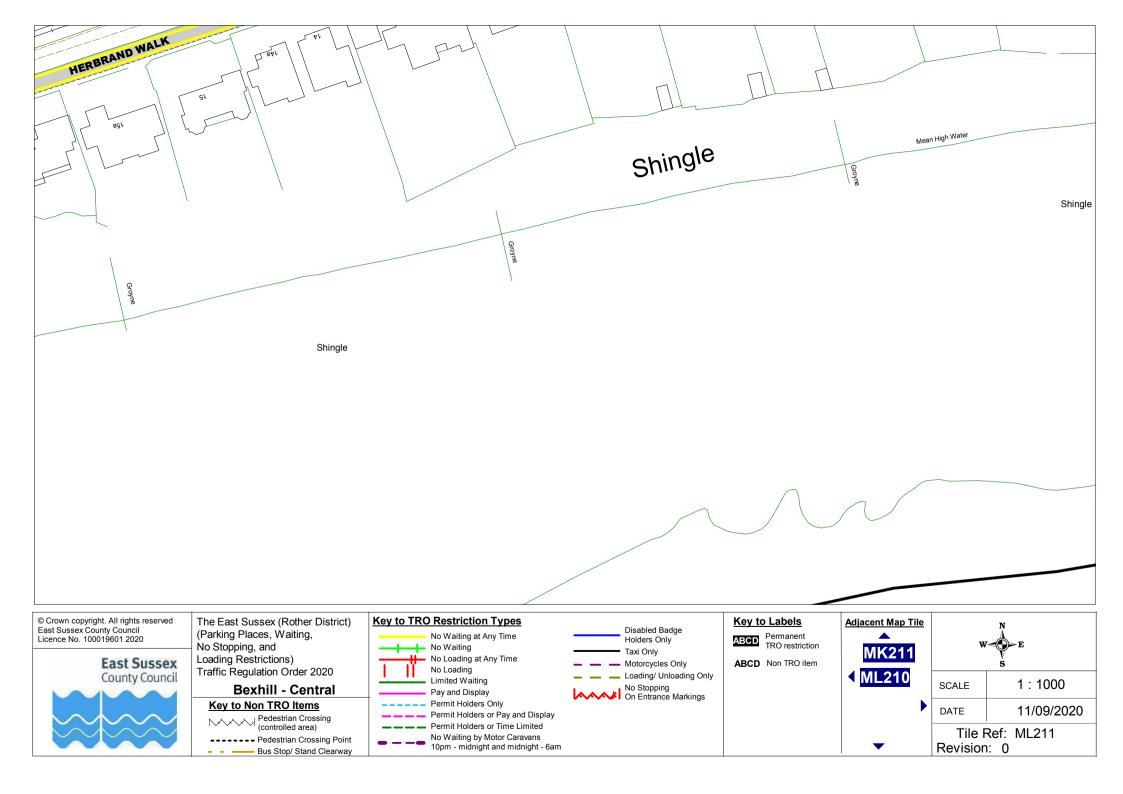
Key to TRO Restriction Types

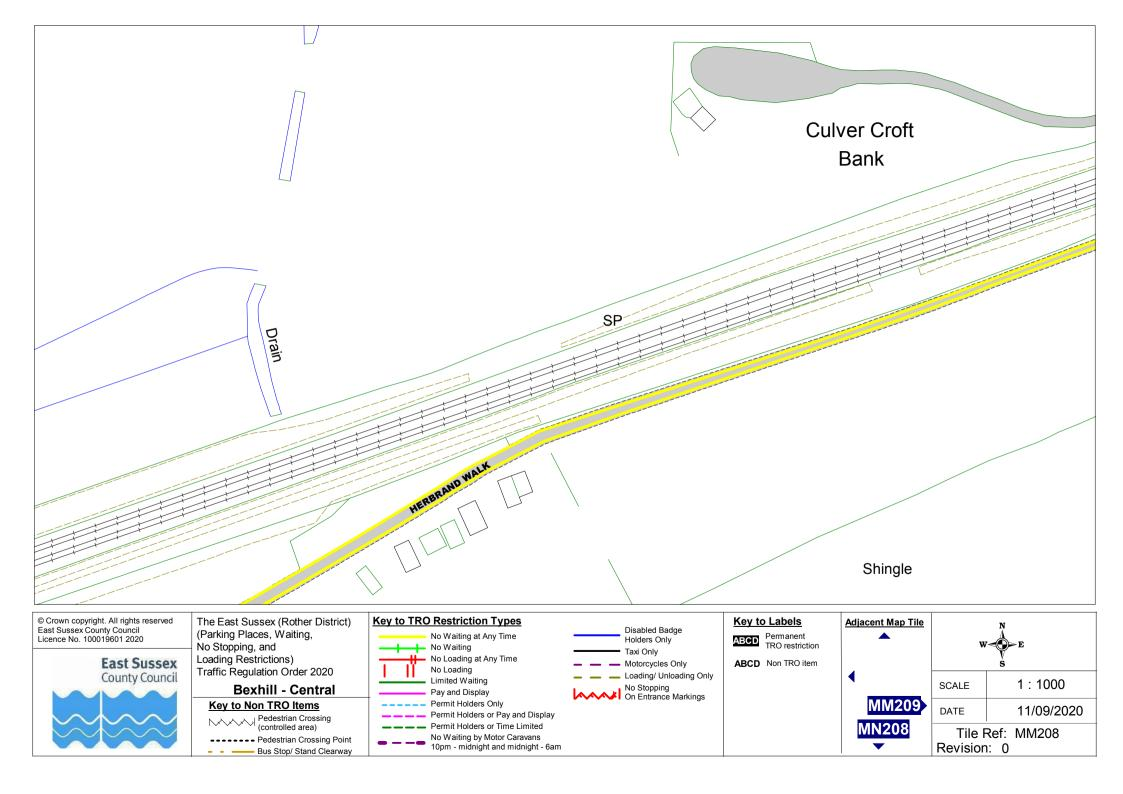


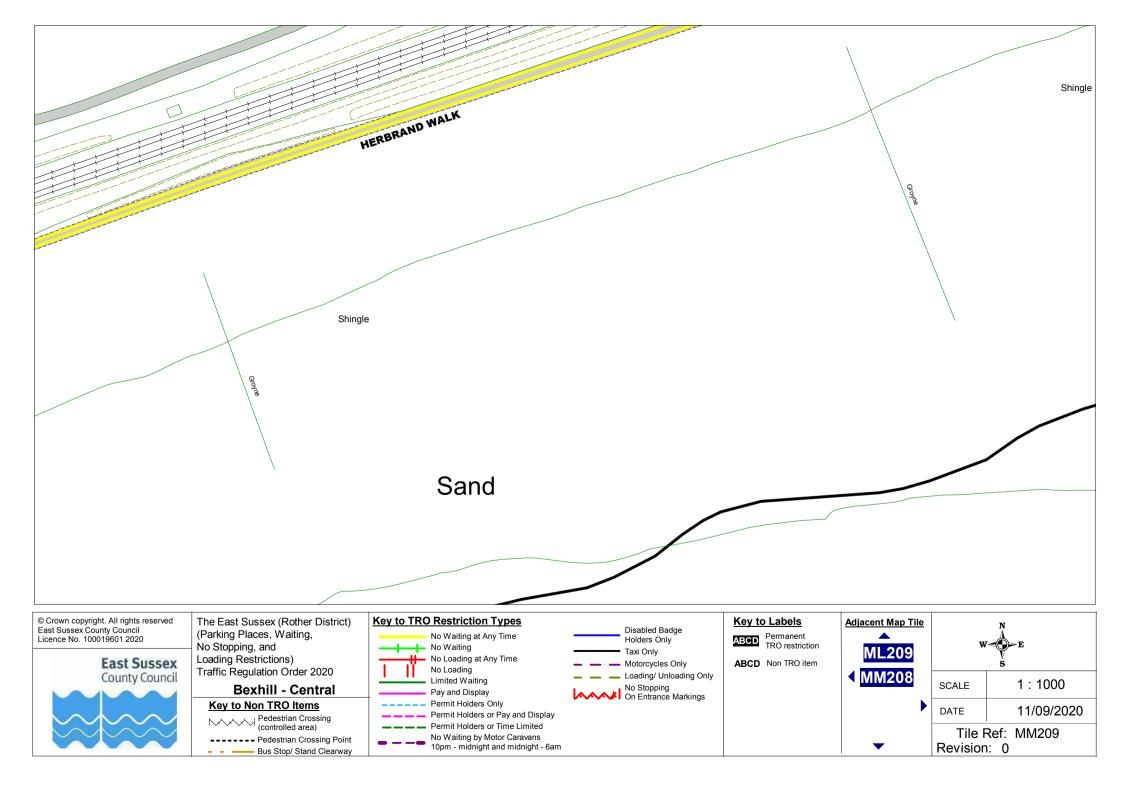


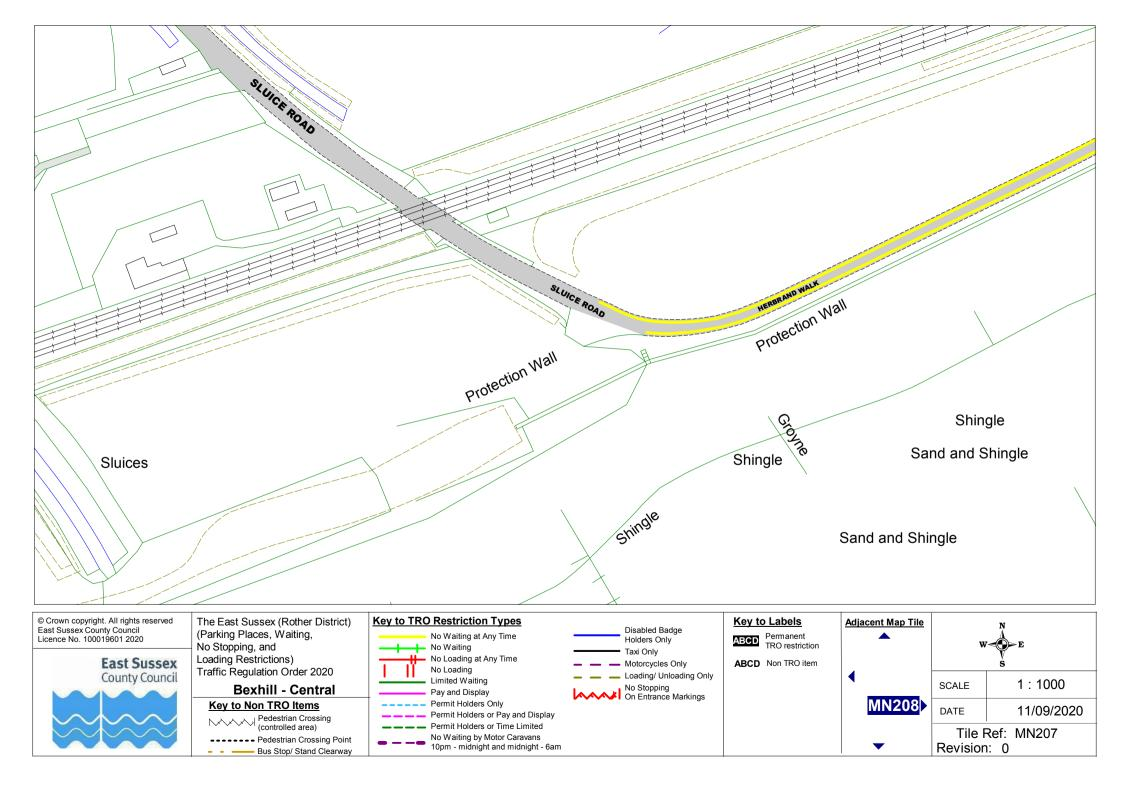


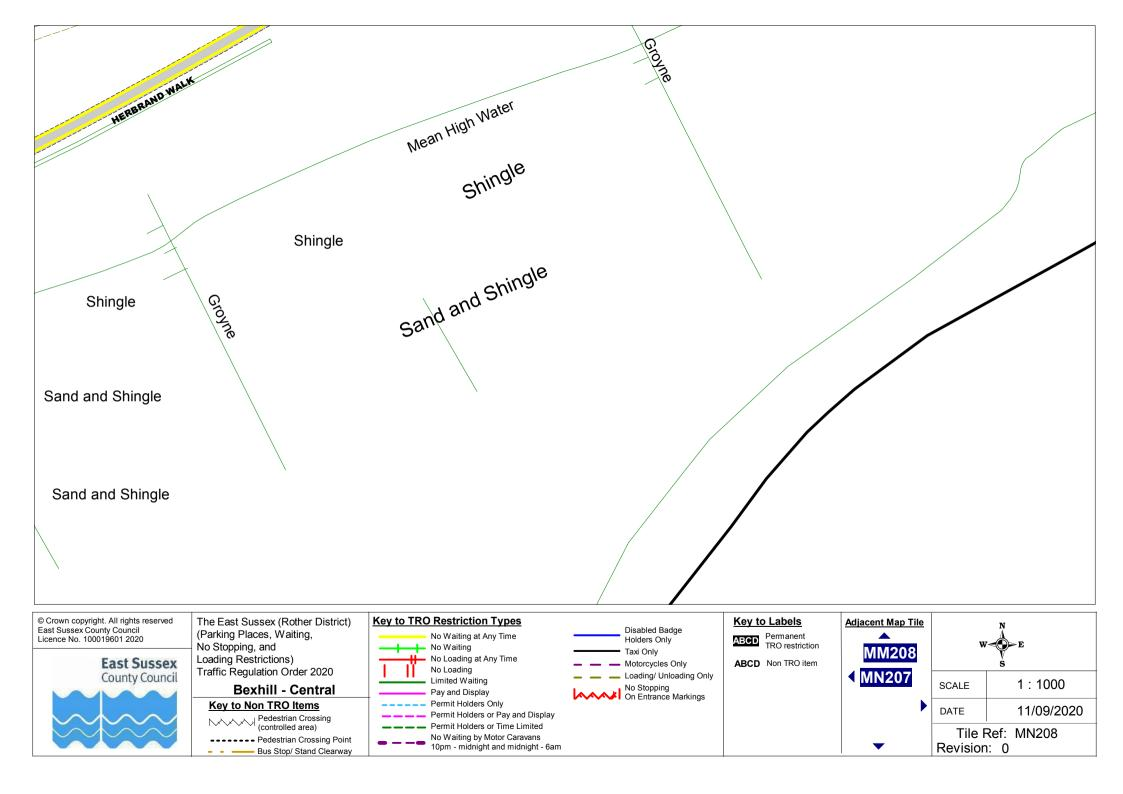


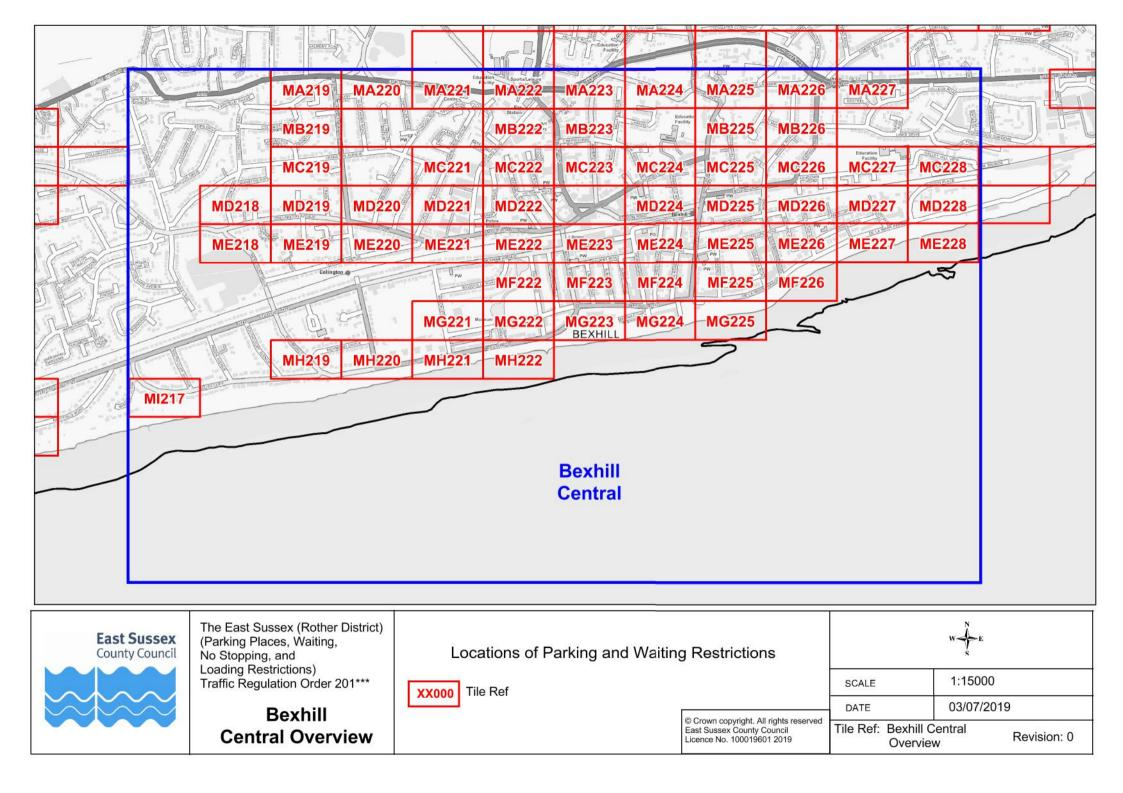


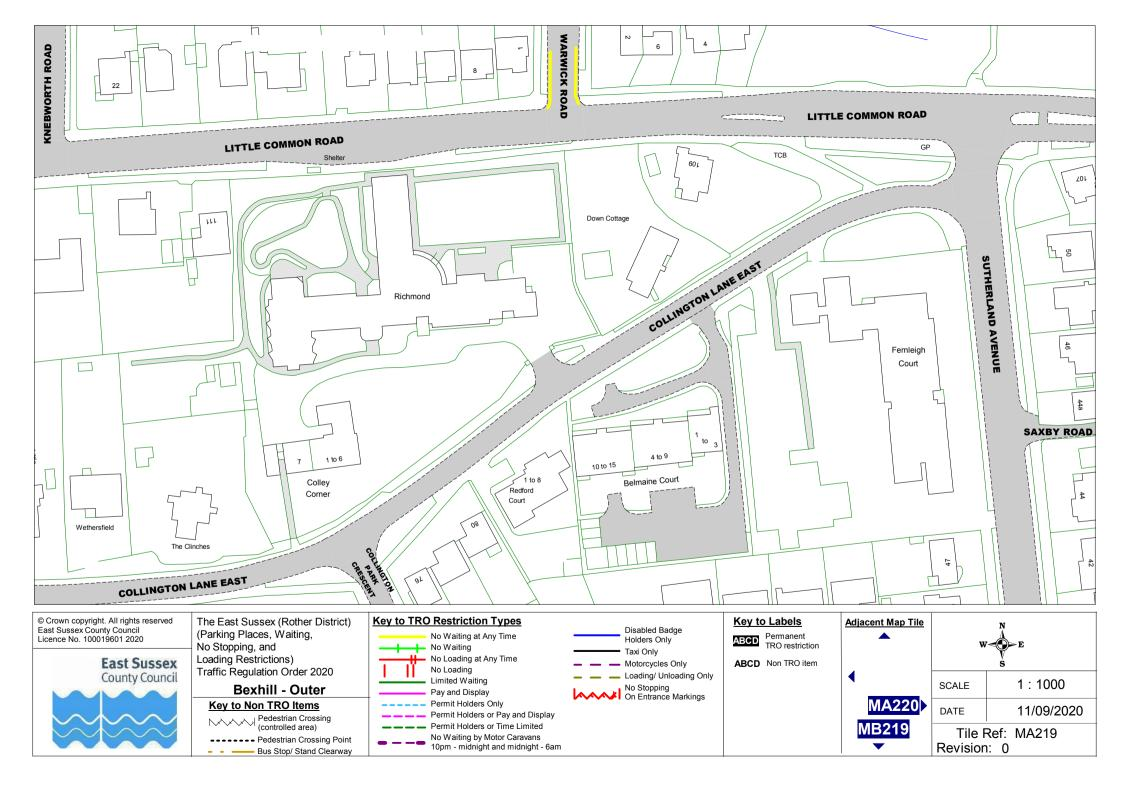


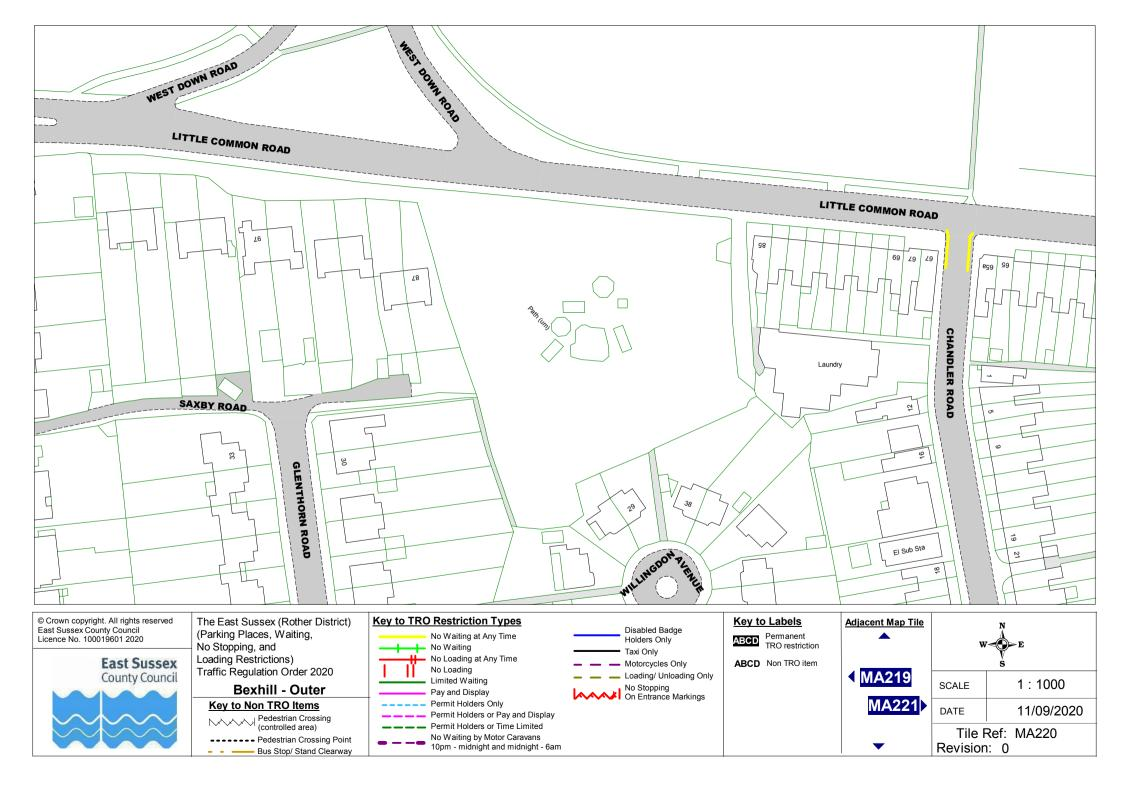


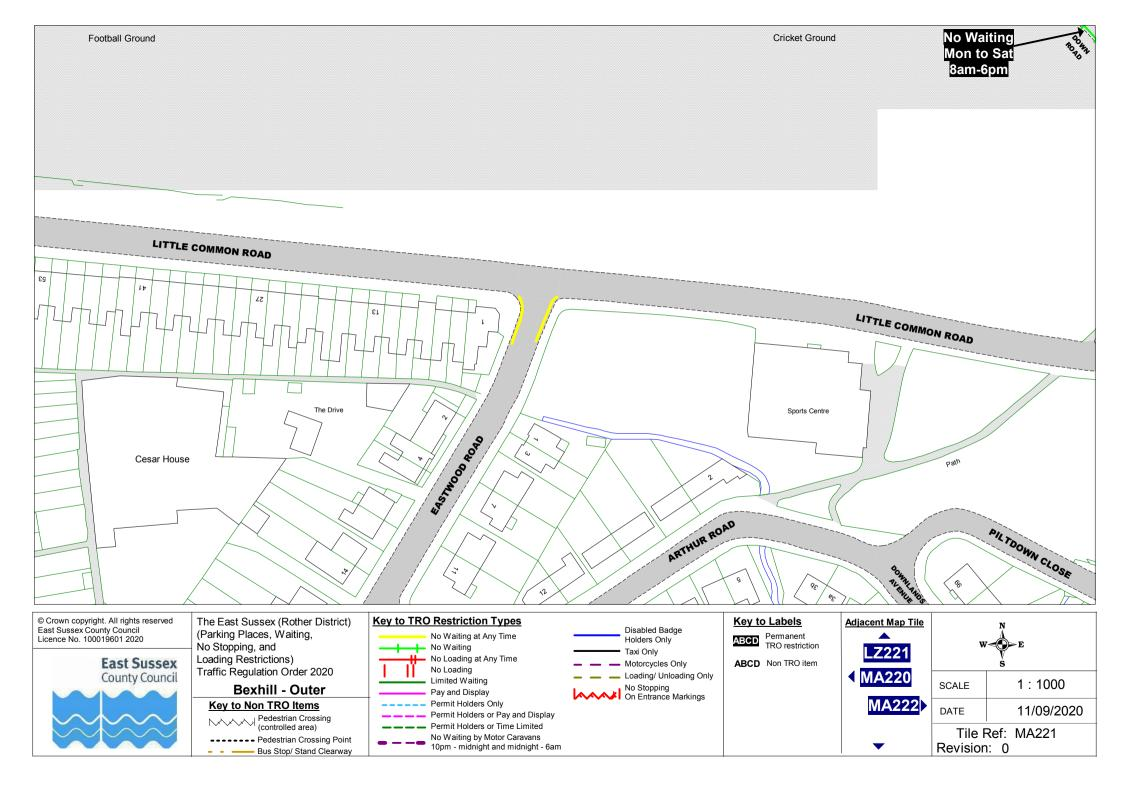


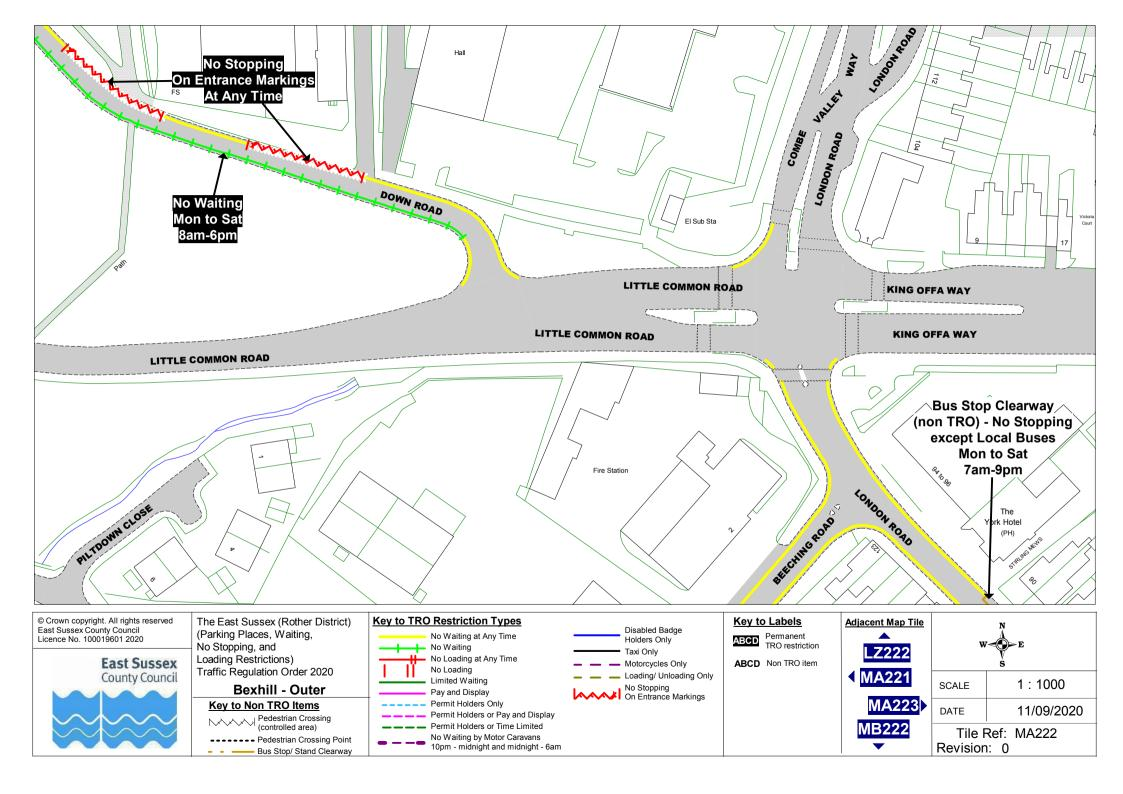


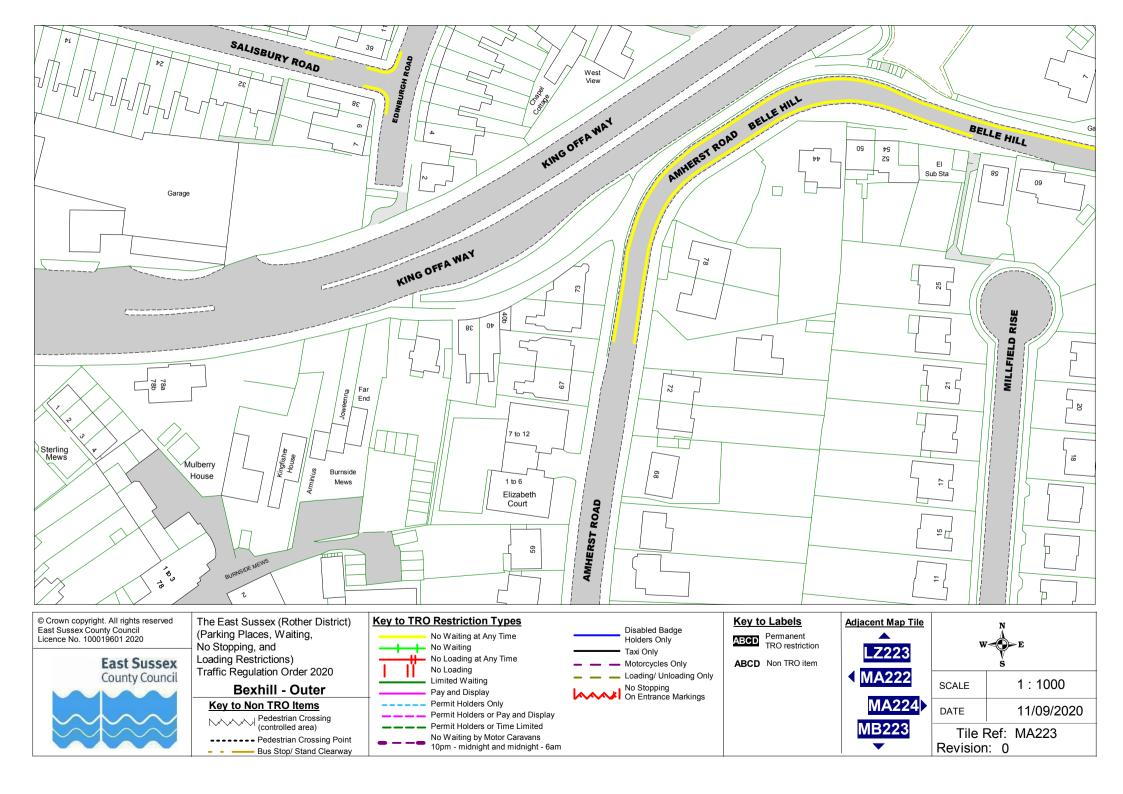


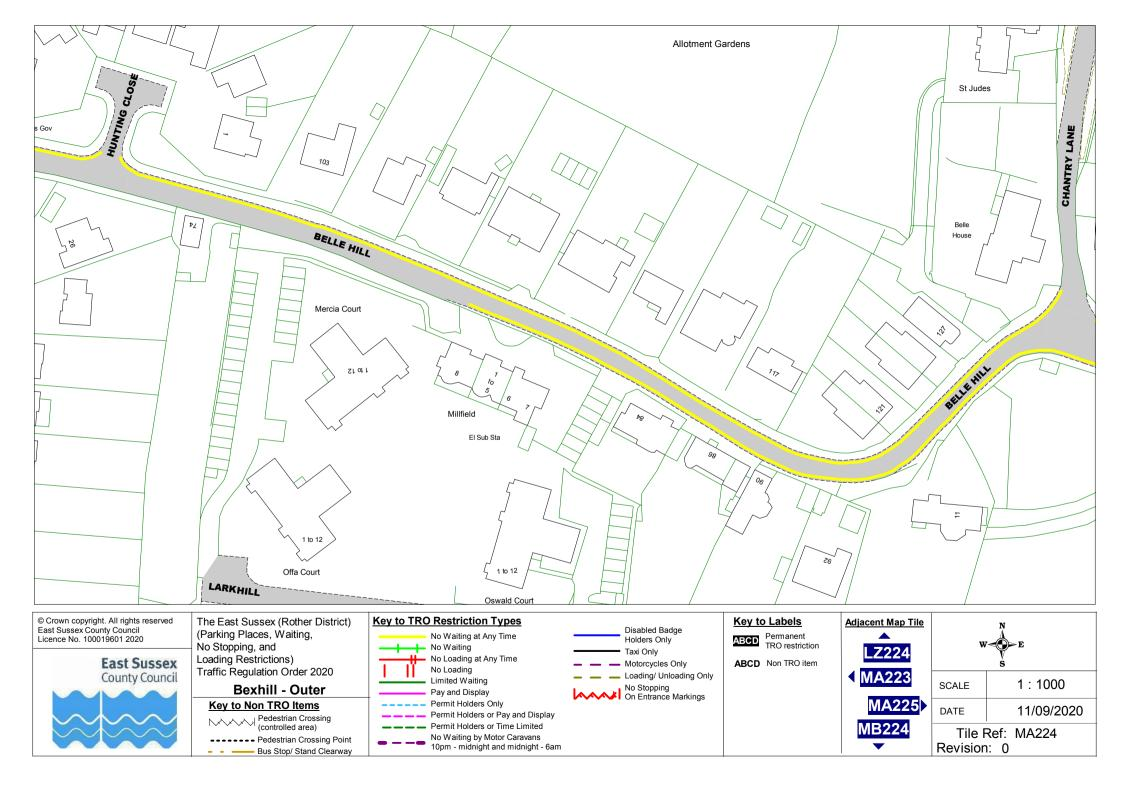


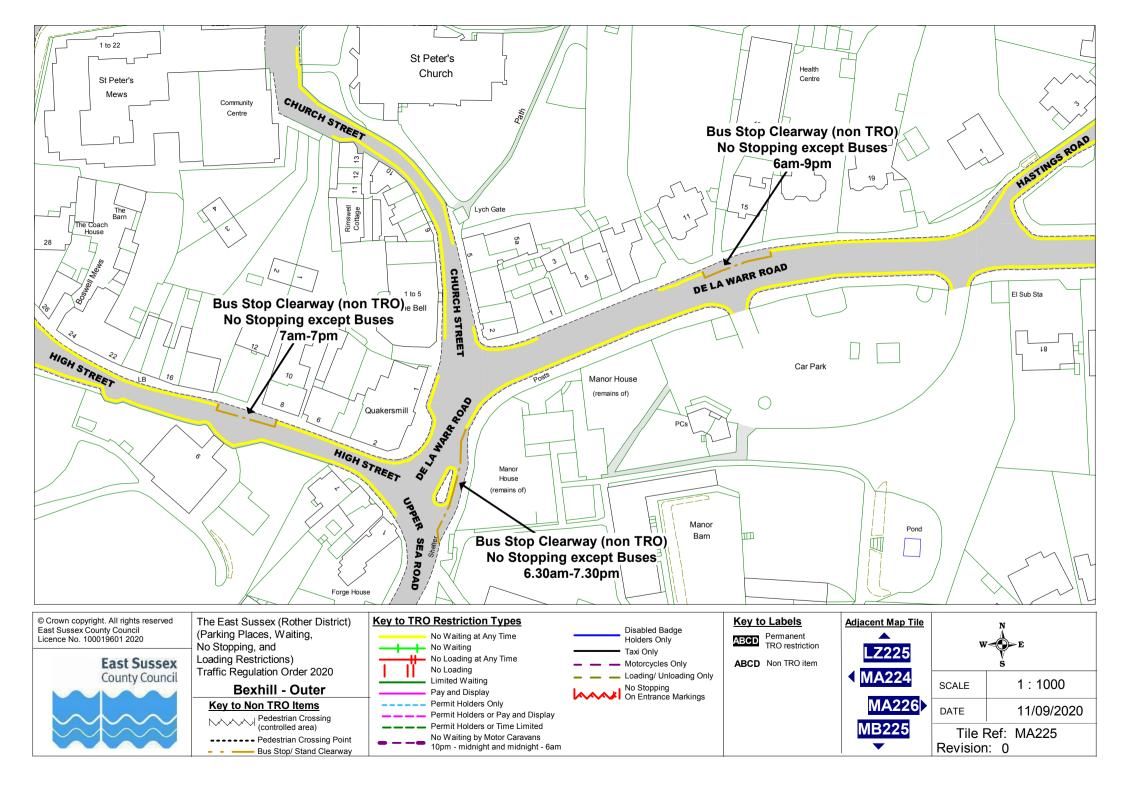


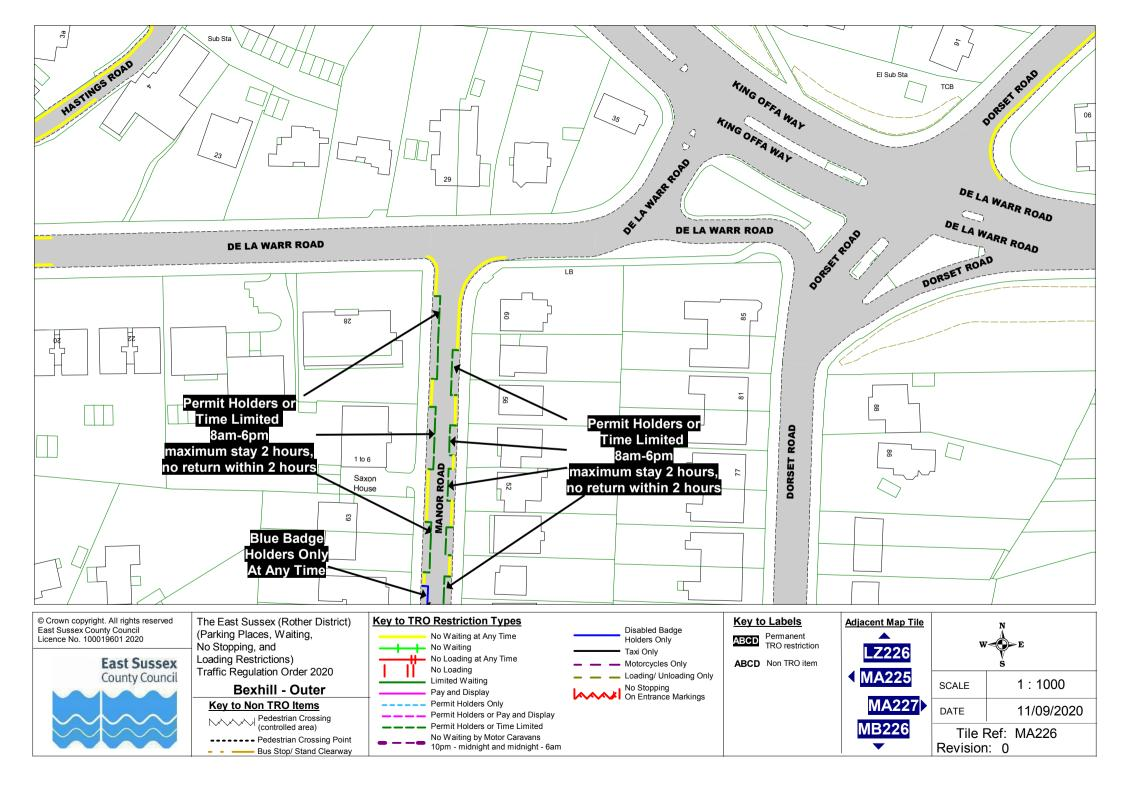


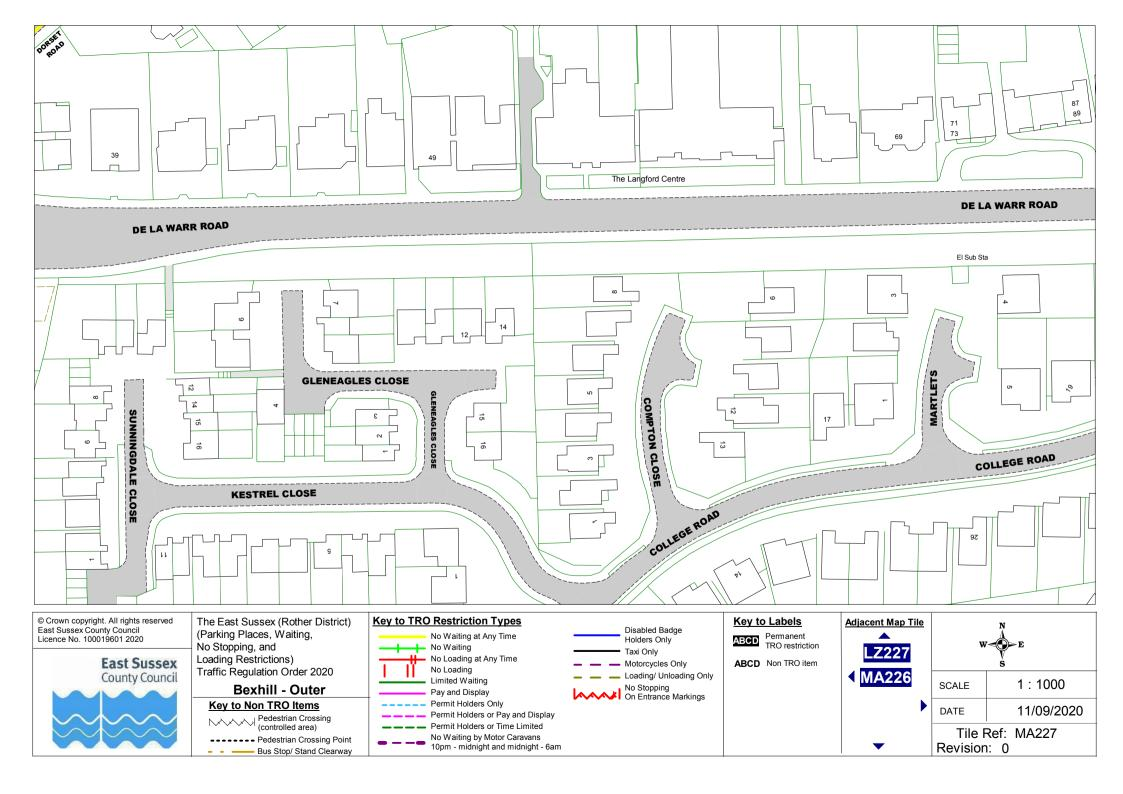


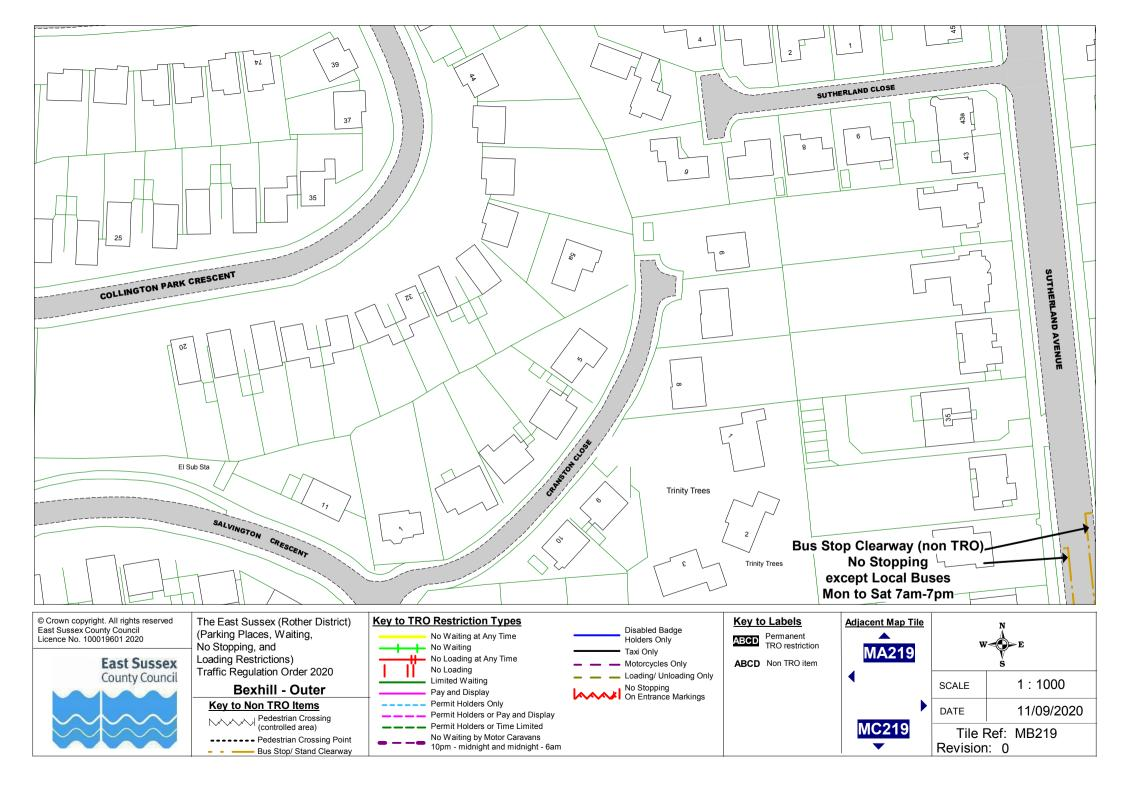


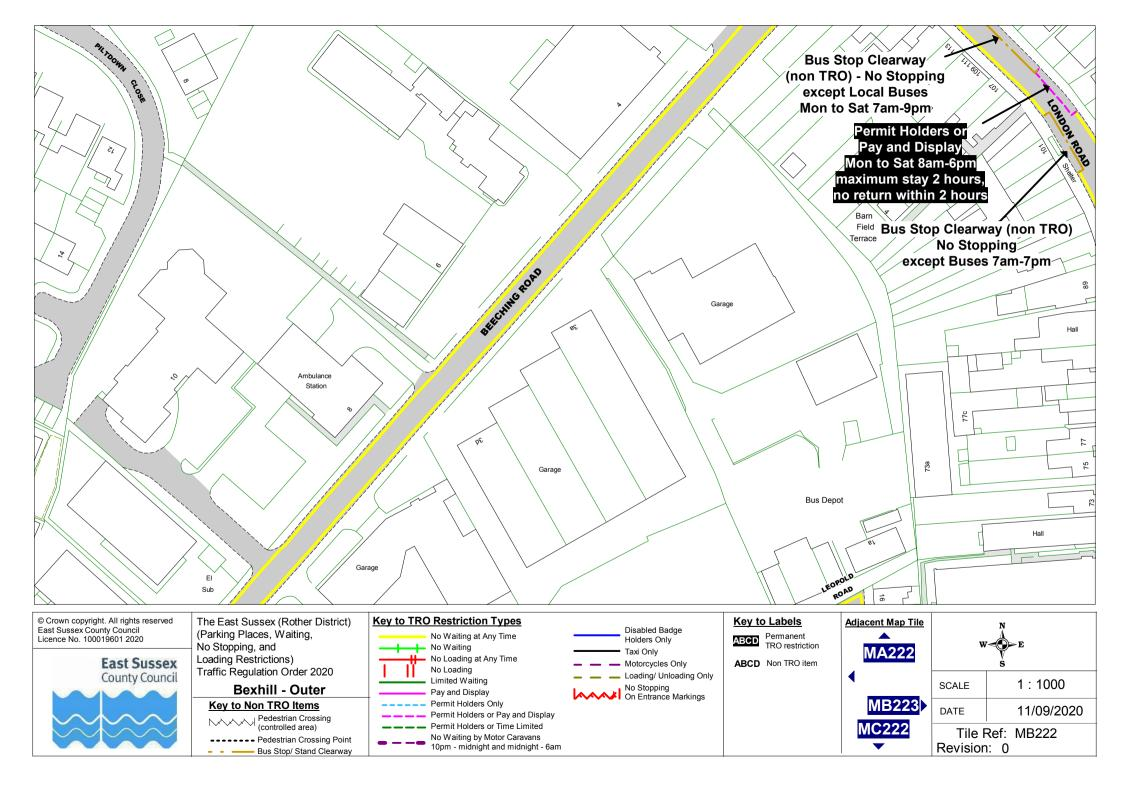


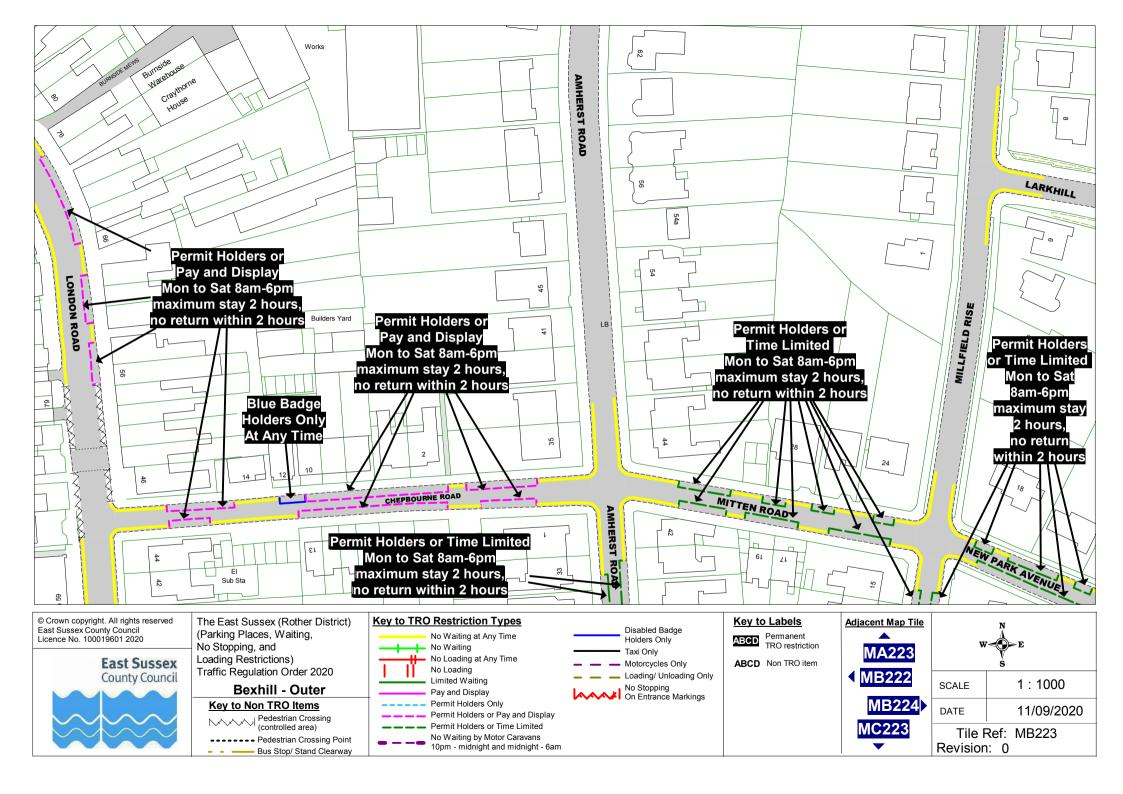


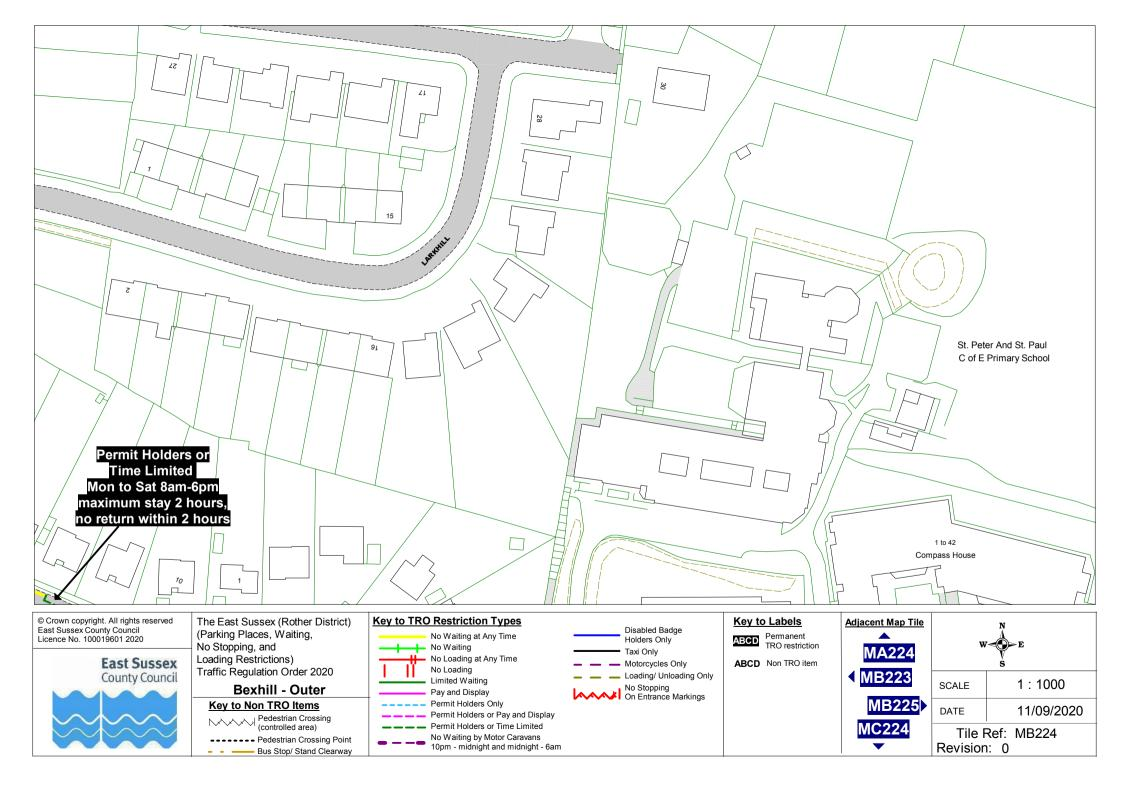


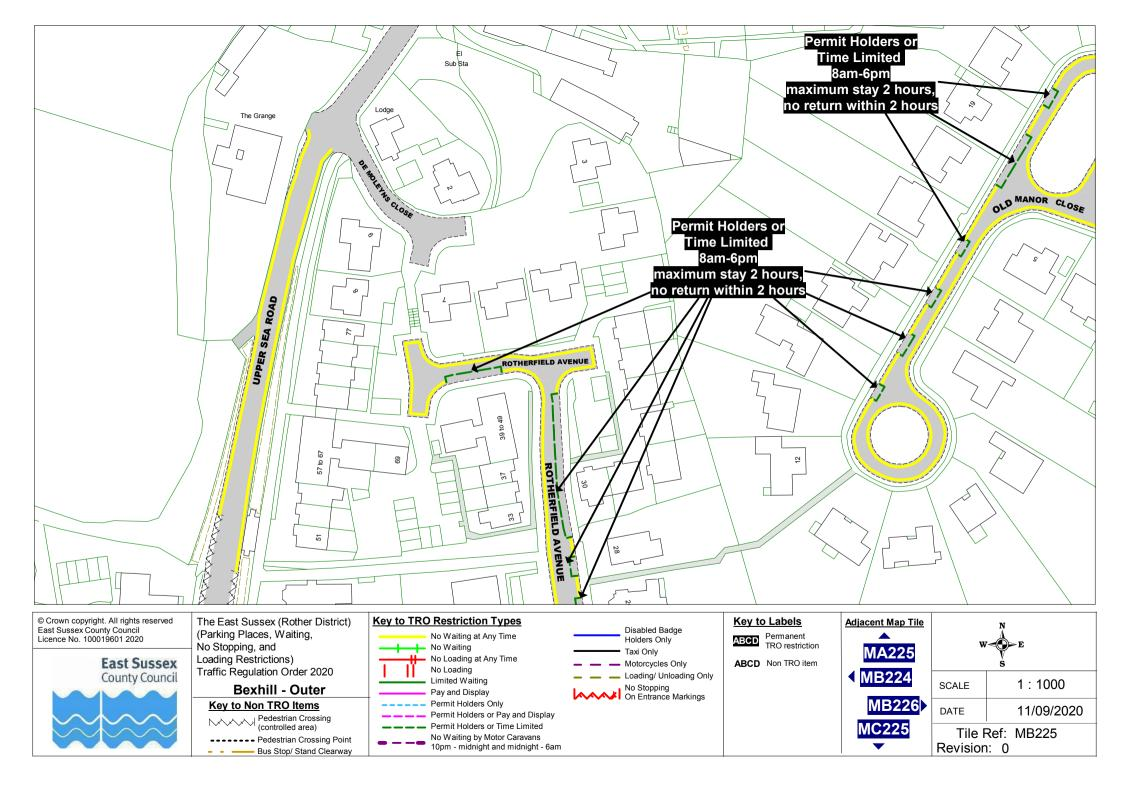


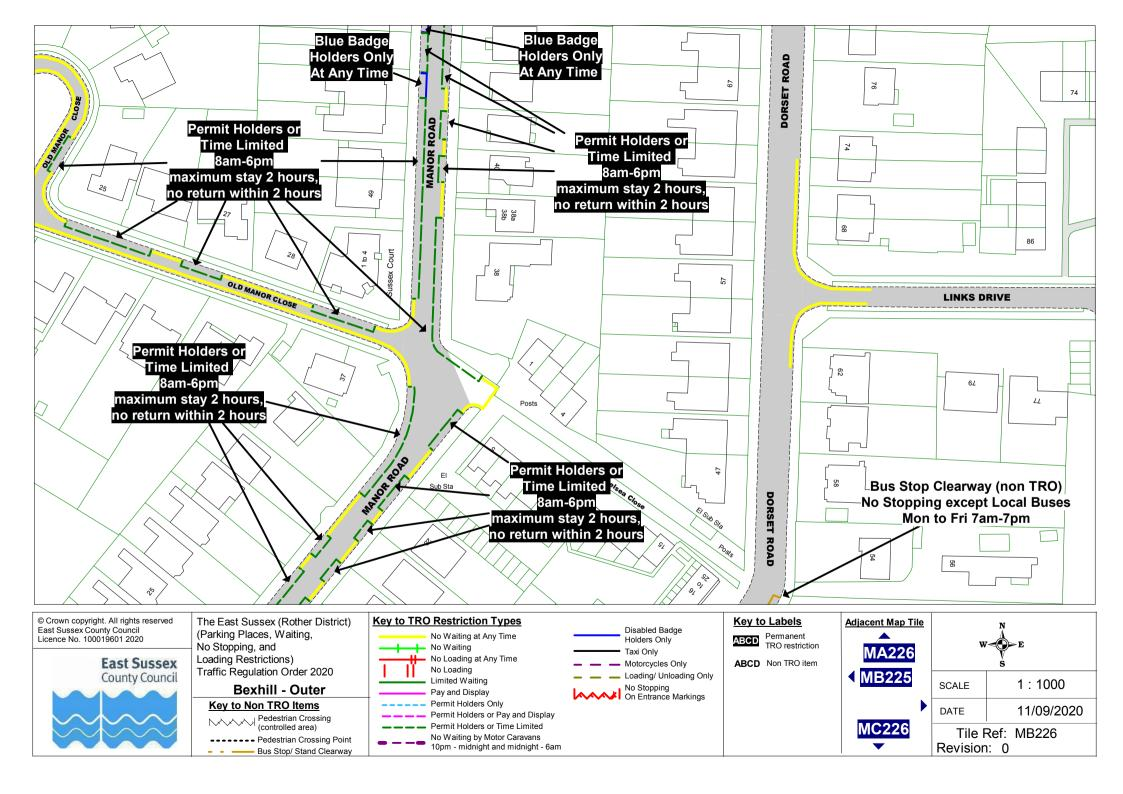


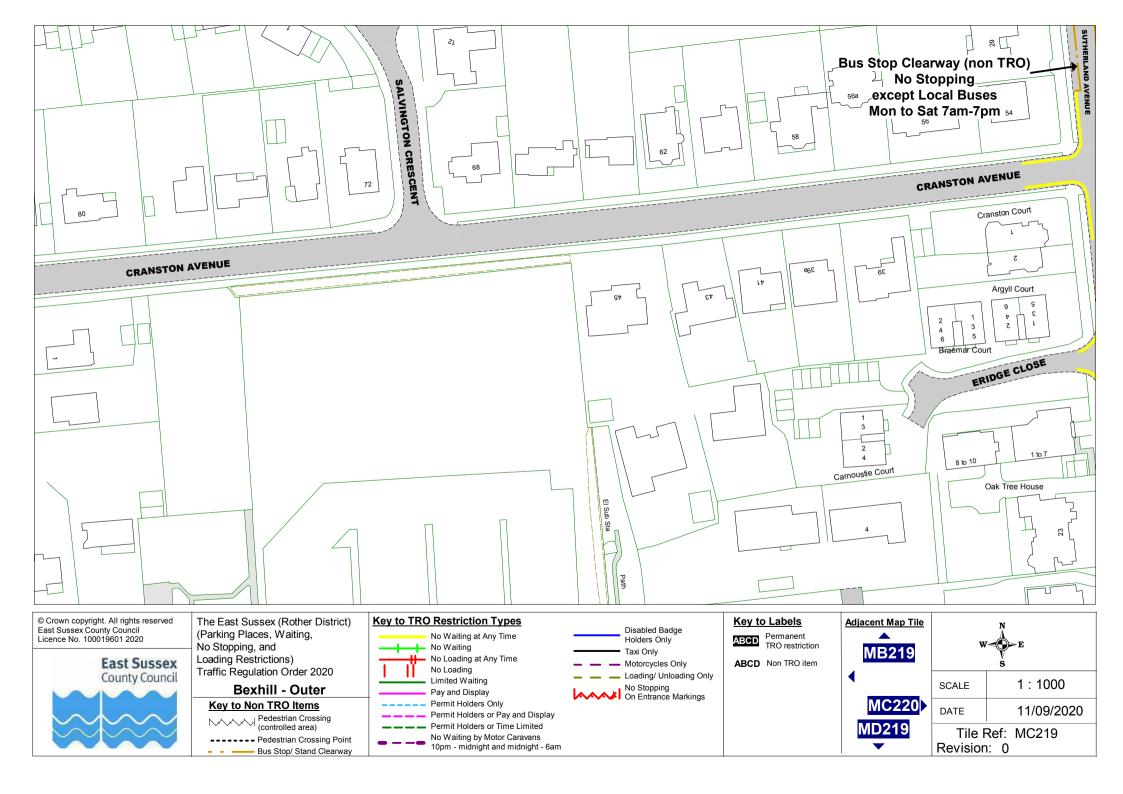


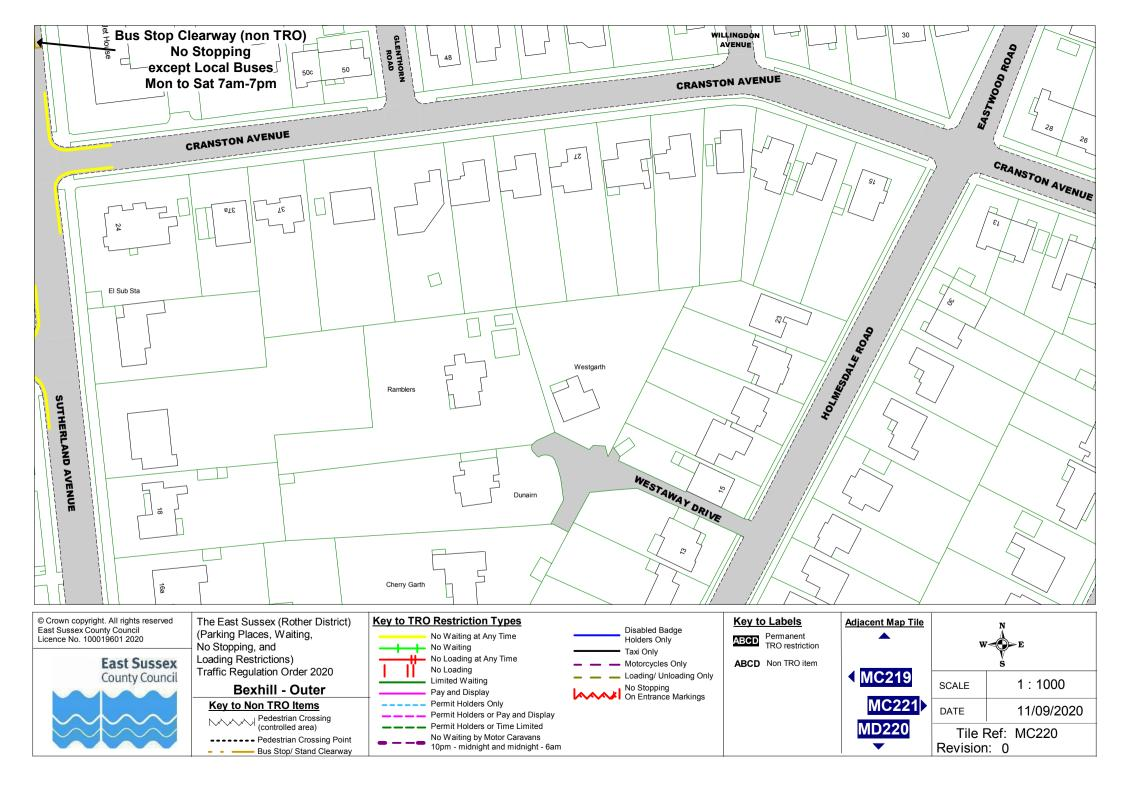


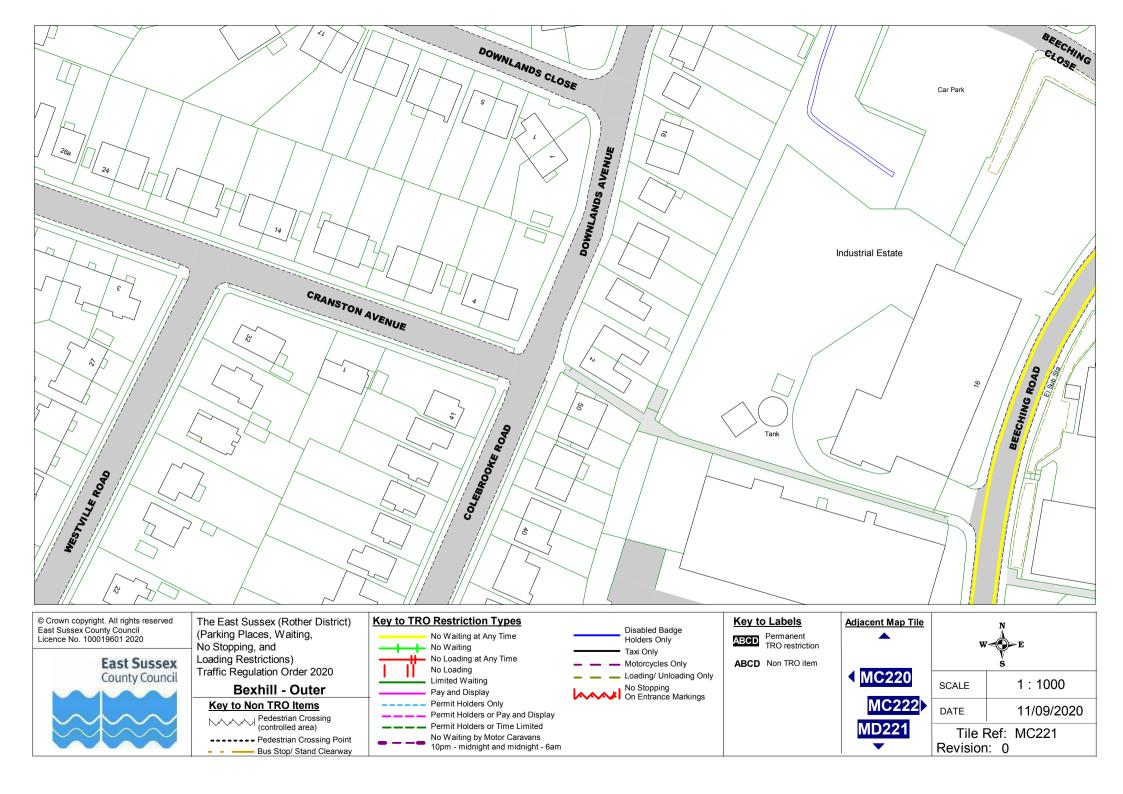


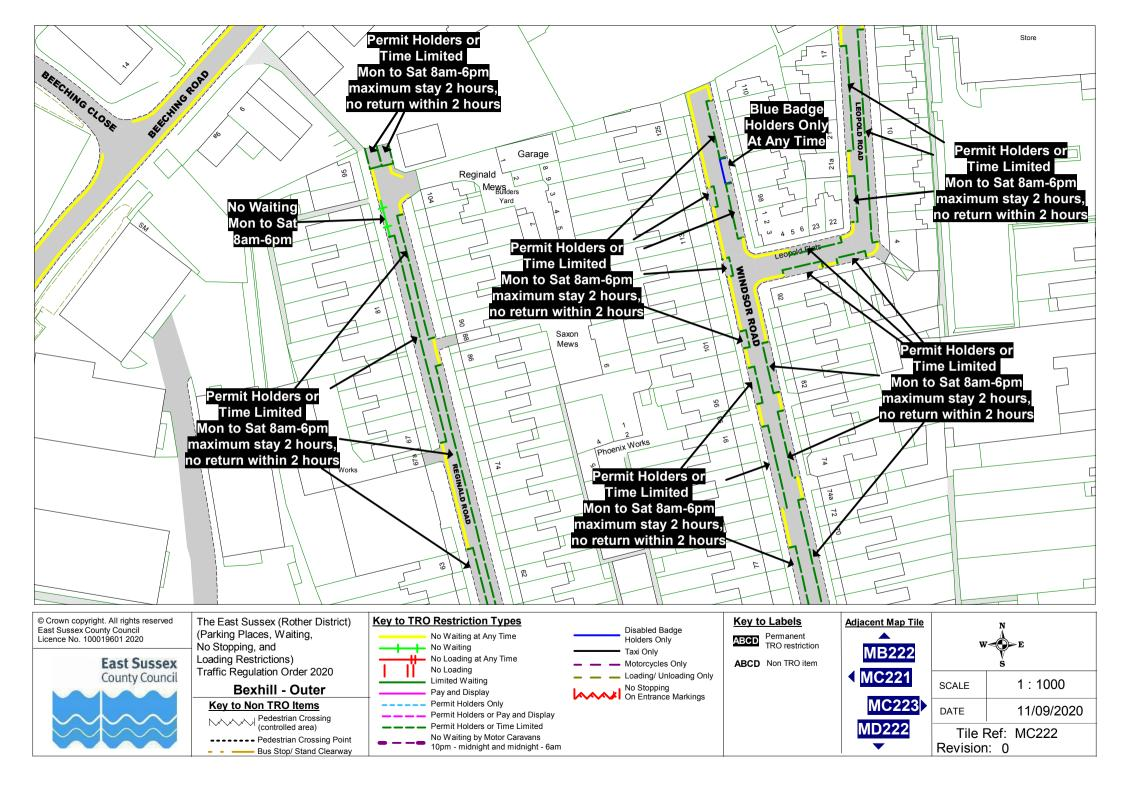


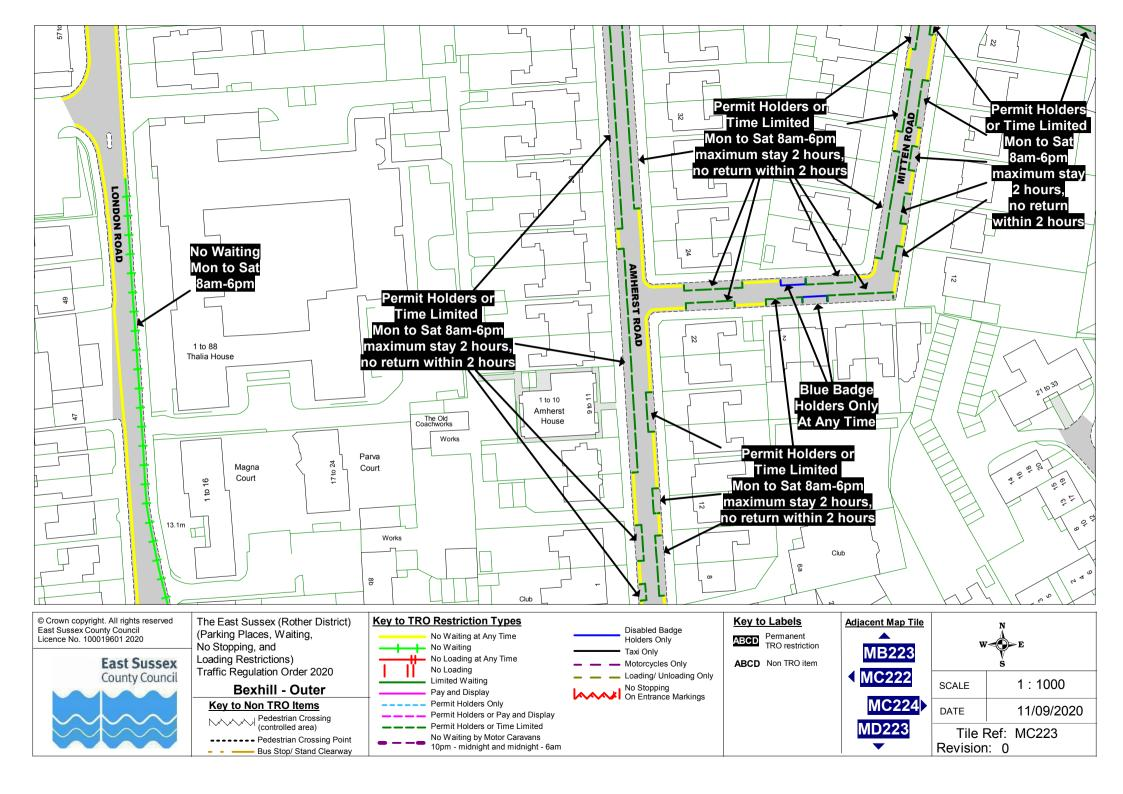


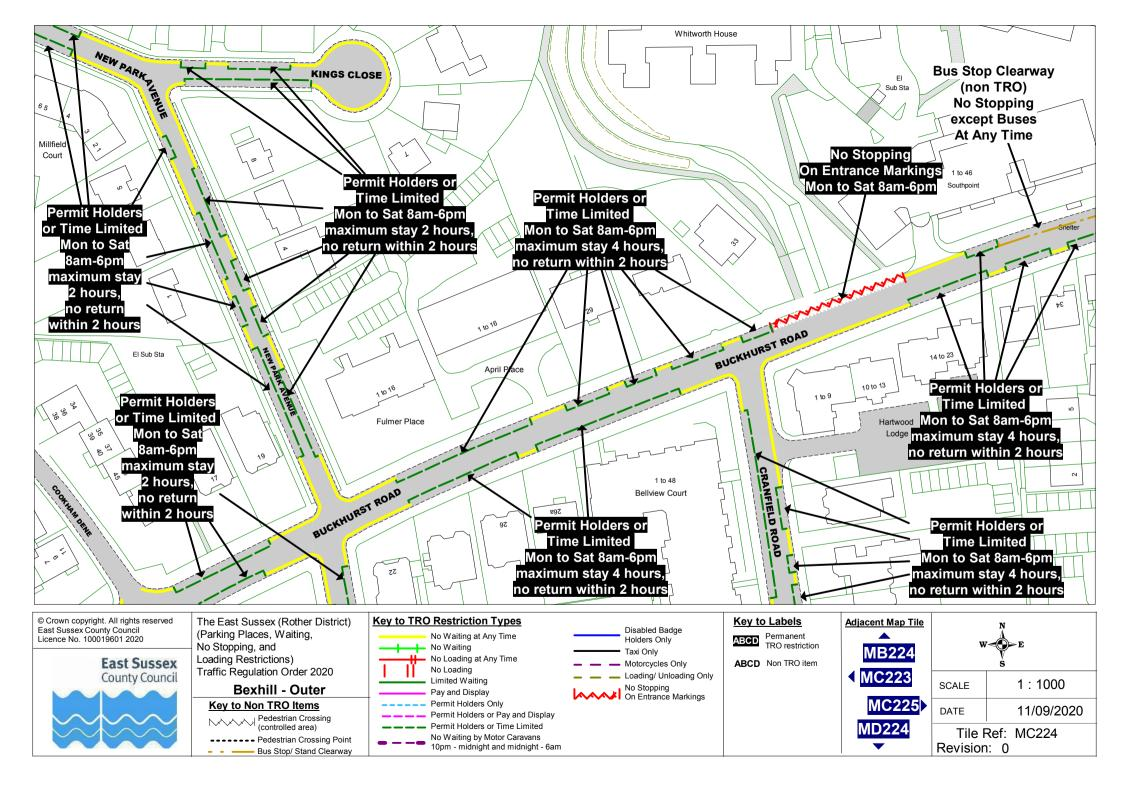


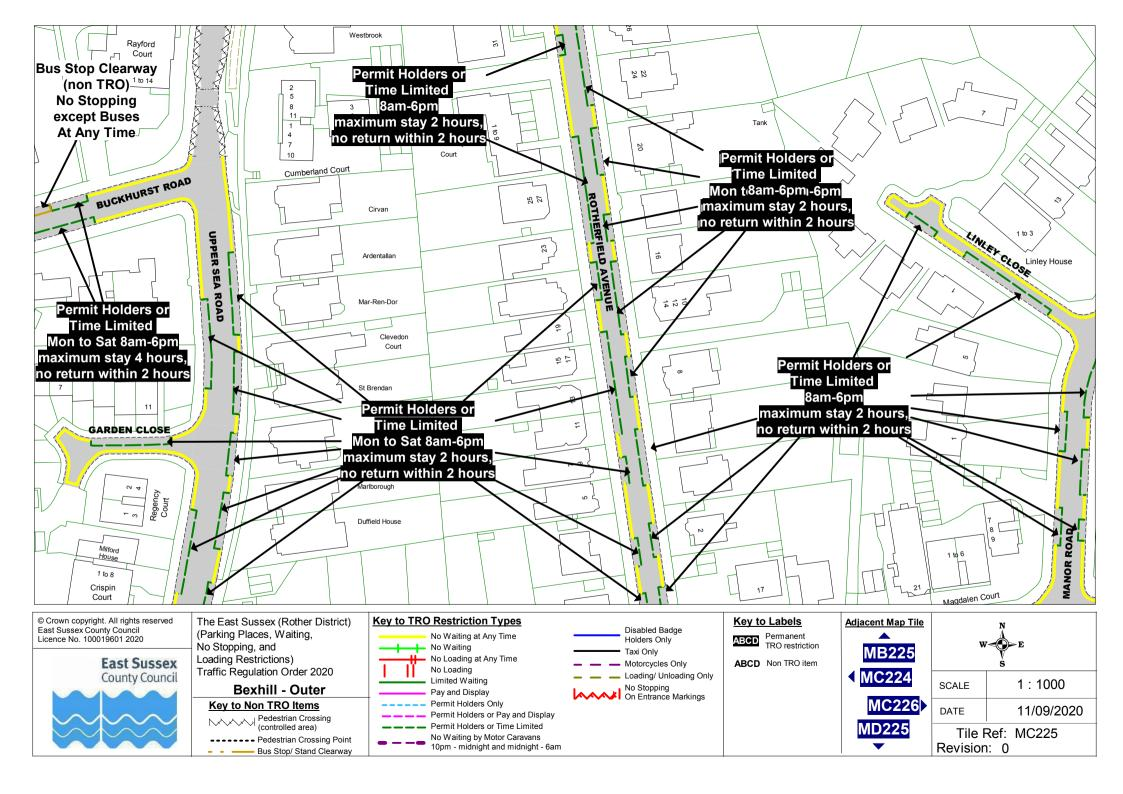


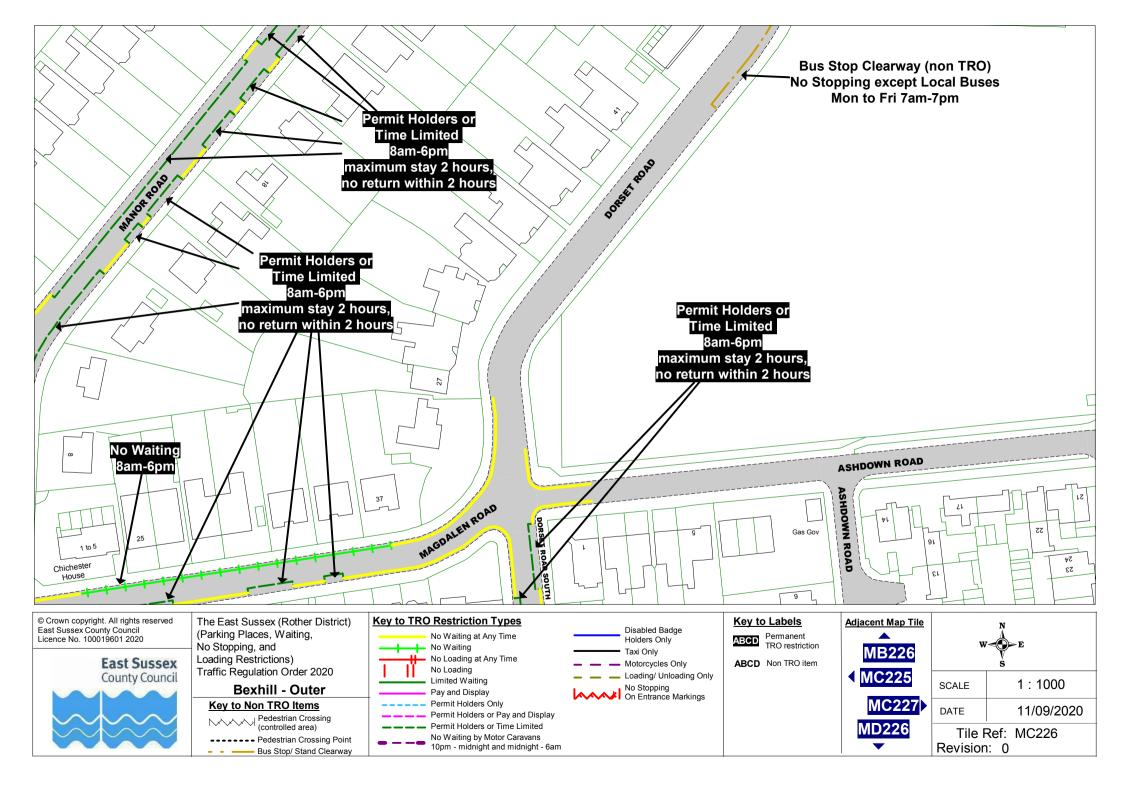


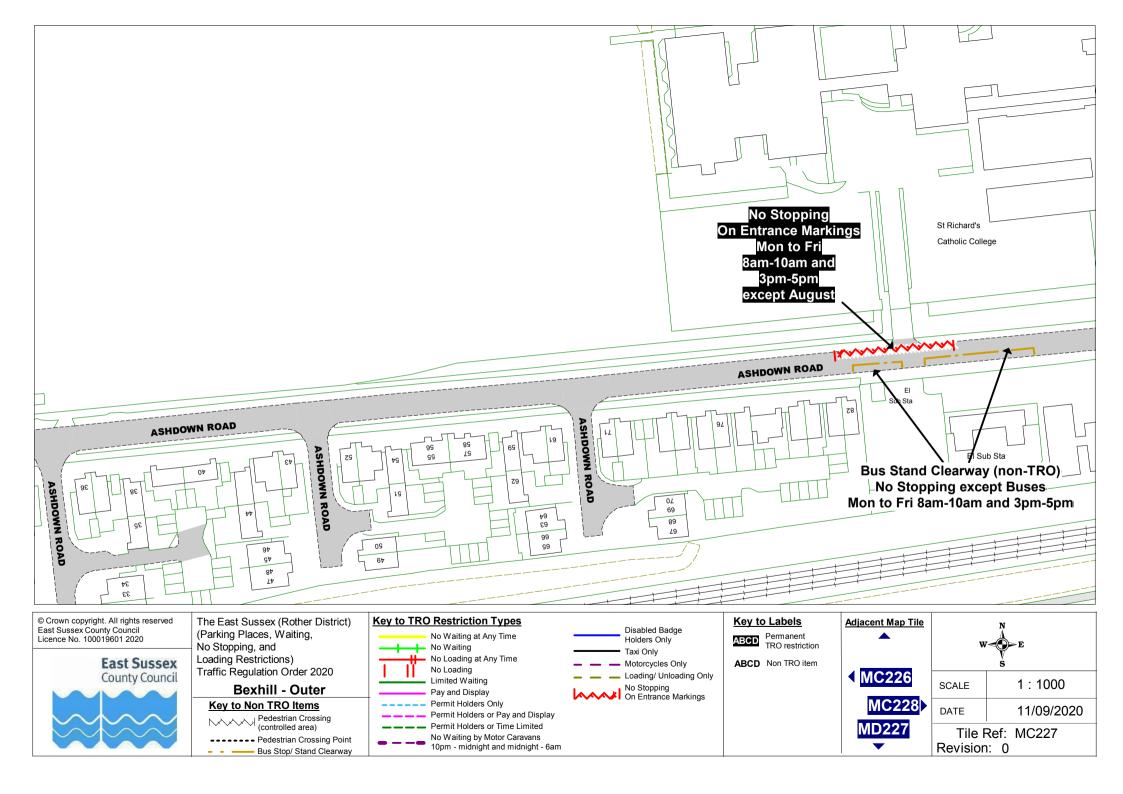


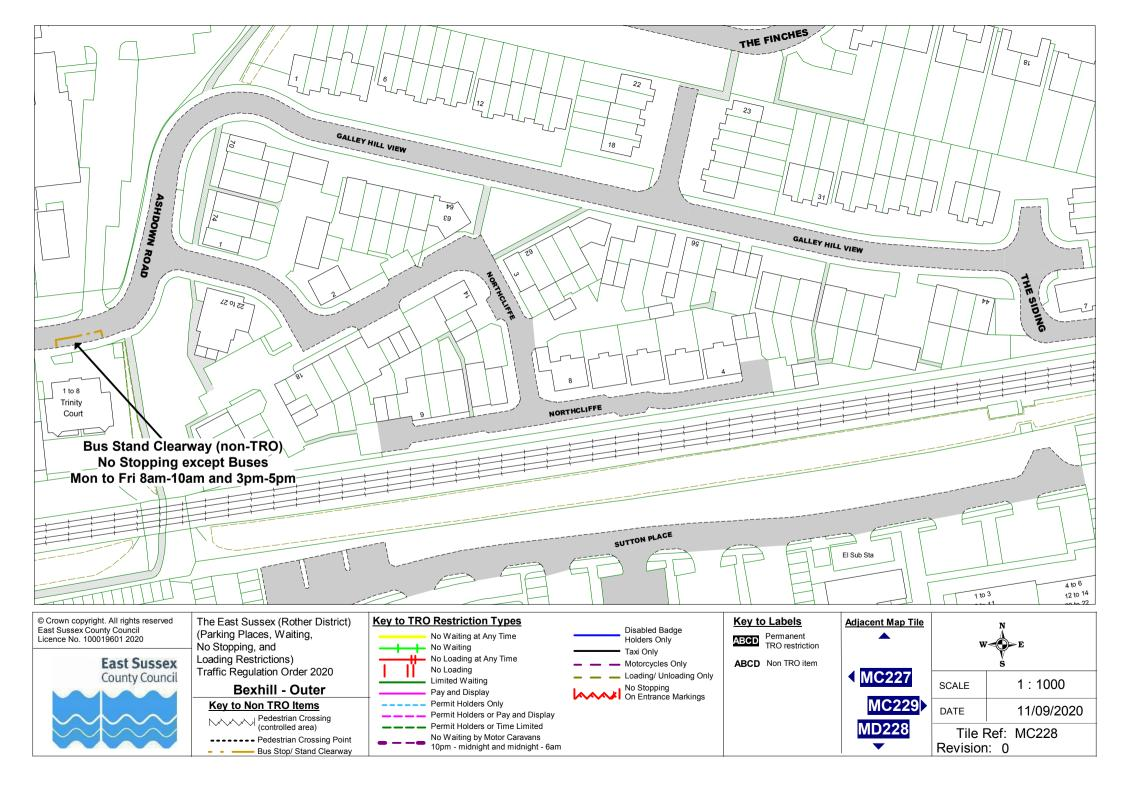


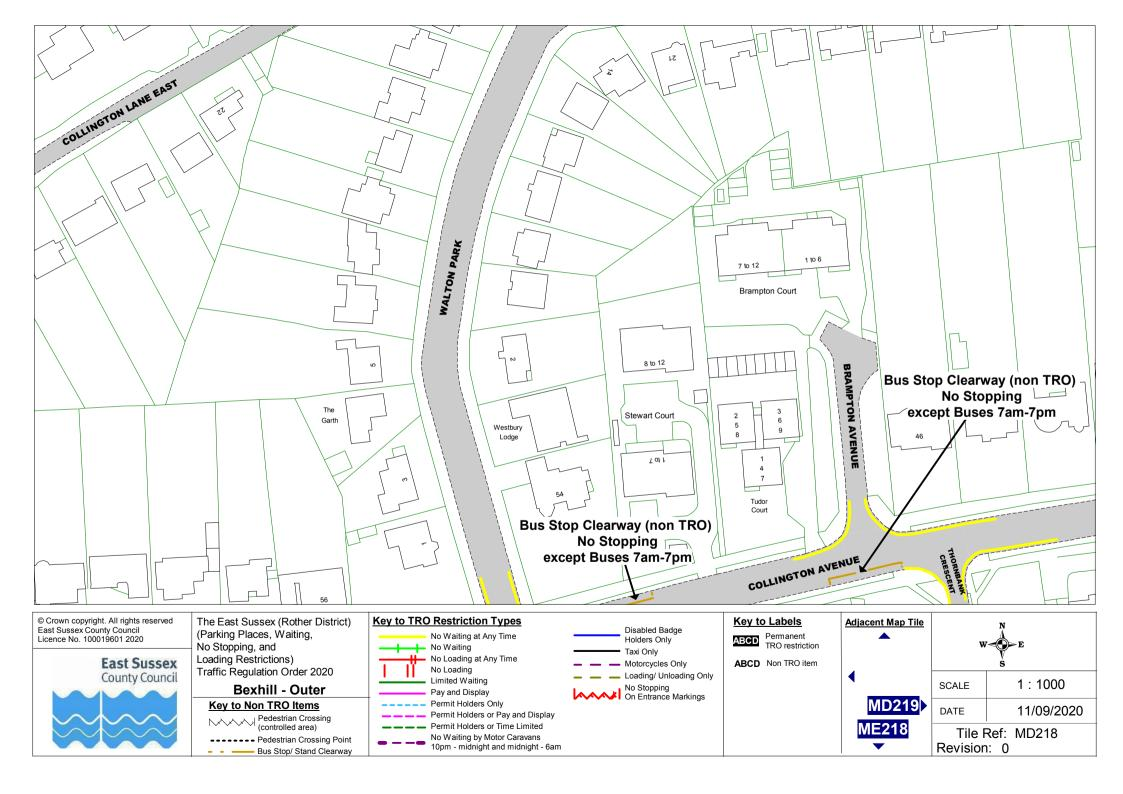


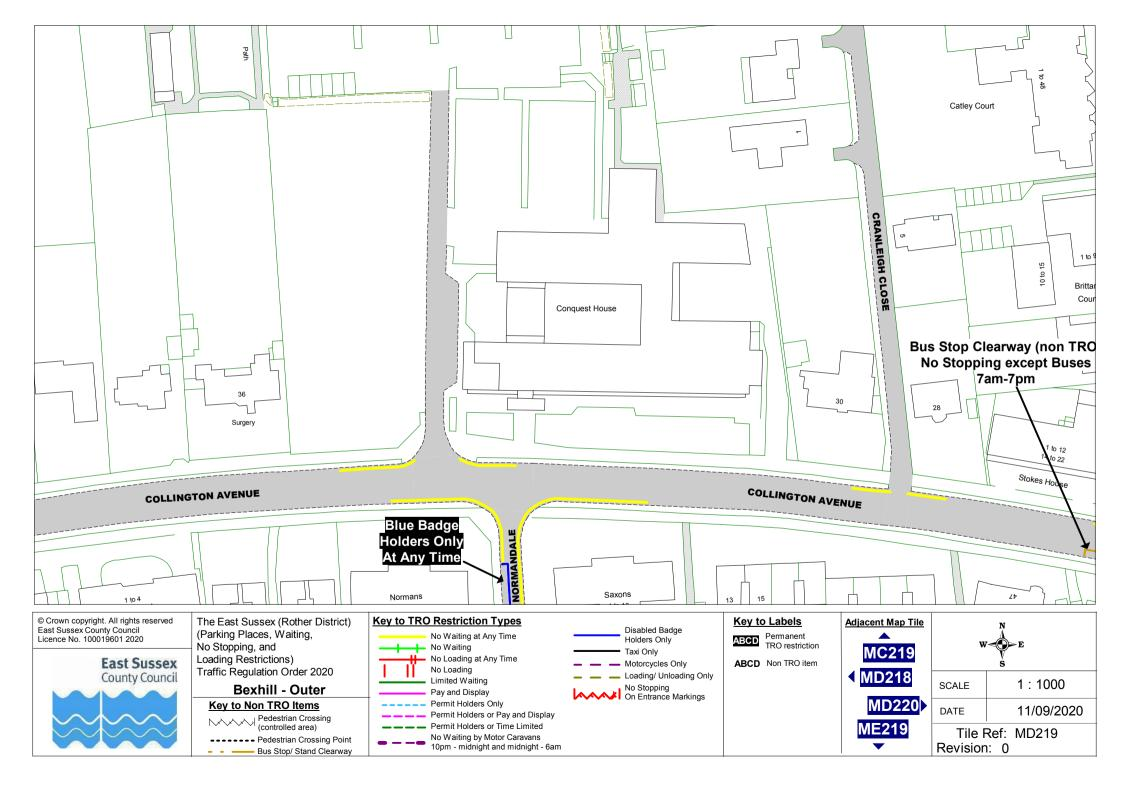


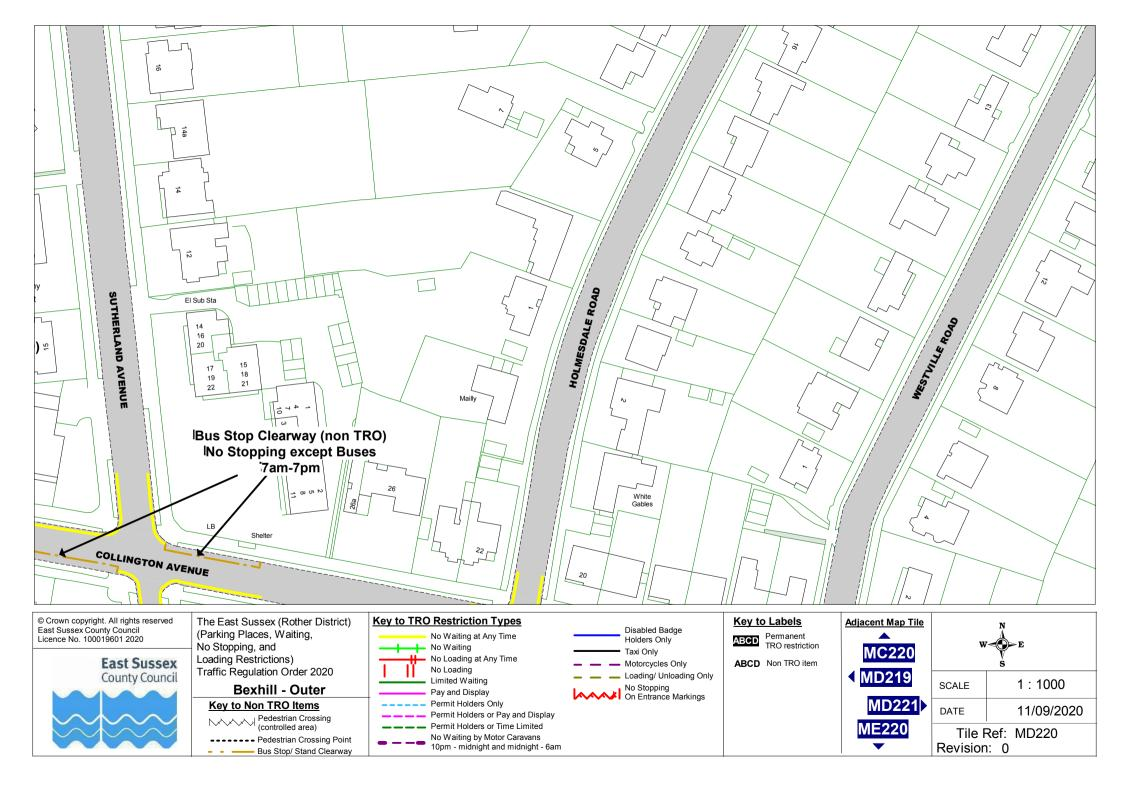


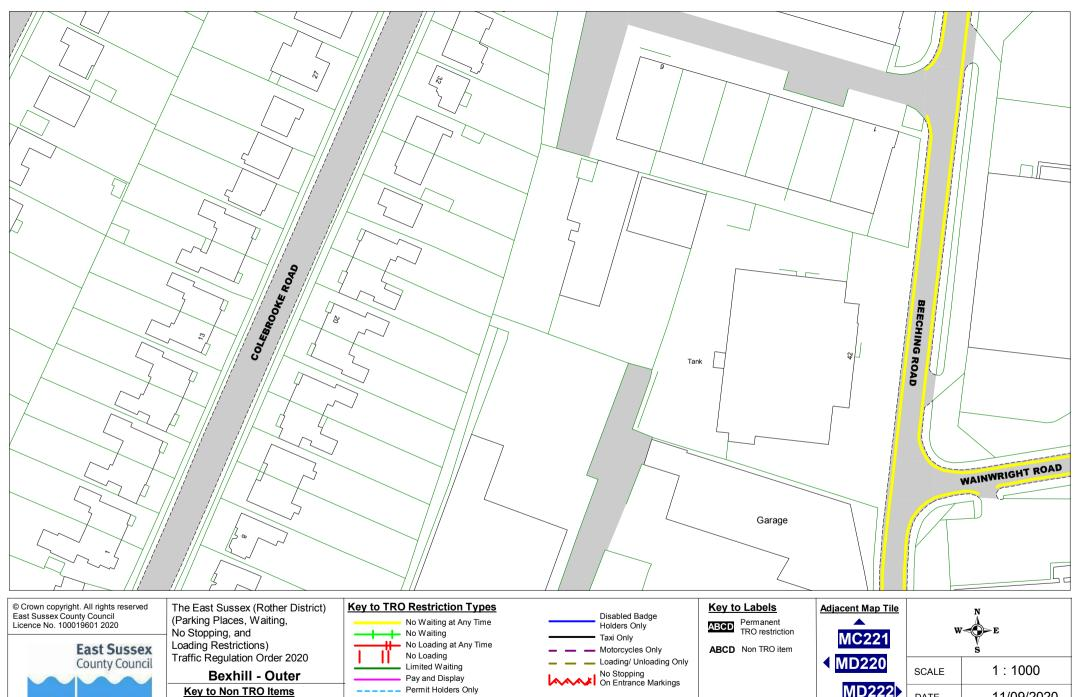












DATE

Revision: 0

ME221

-

11/09/2020

Tile Ref: MD221

-- Permit Holders Only

Permit Holders or Pay and Display

No Waiting by Motor Caravans 10pm - midnight and midnight - 6am

Permit Holders or Time Limited

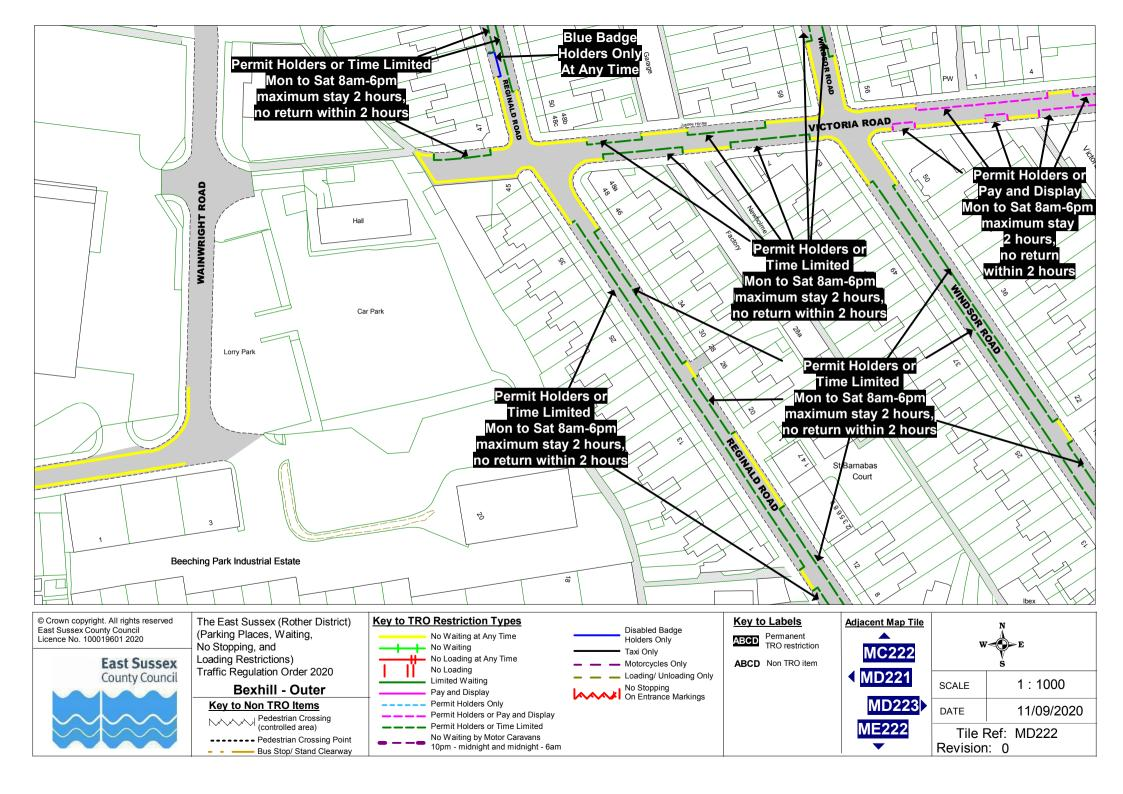
- -

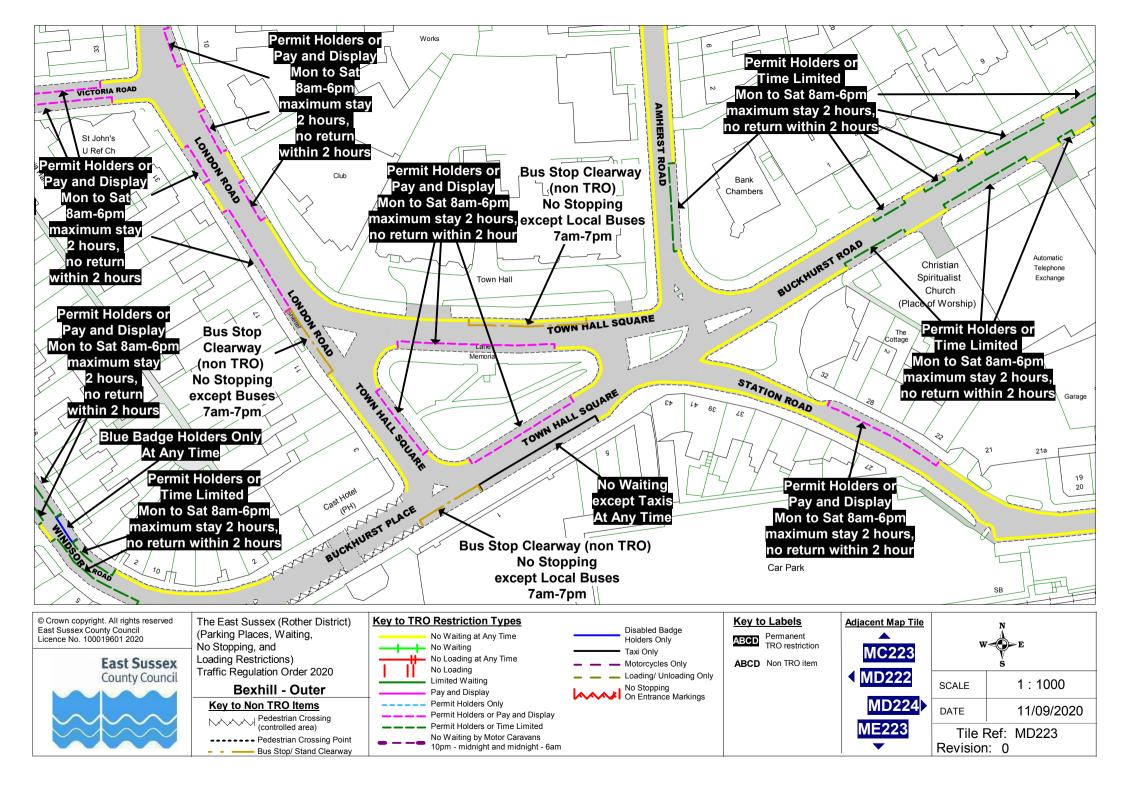
-

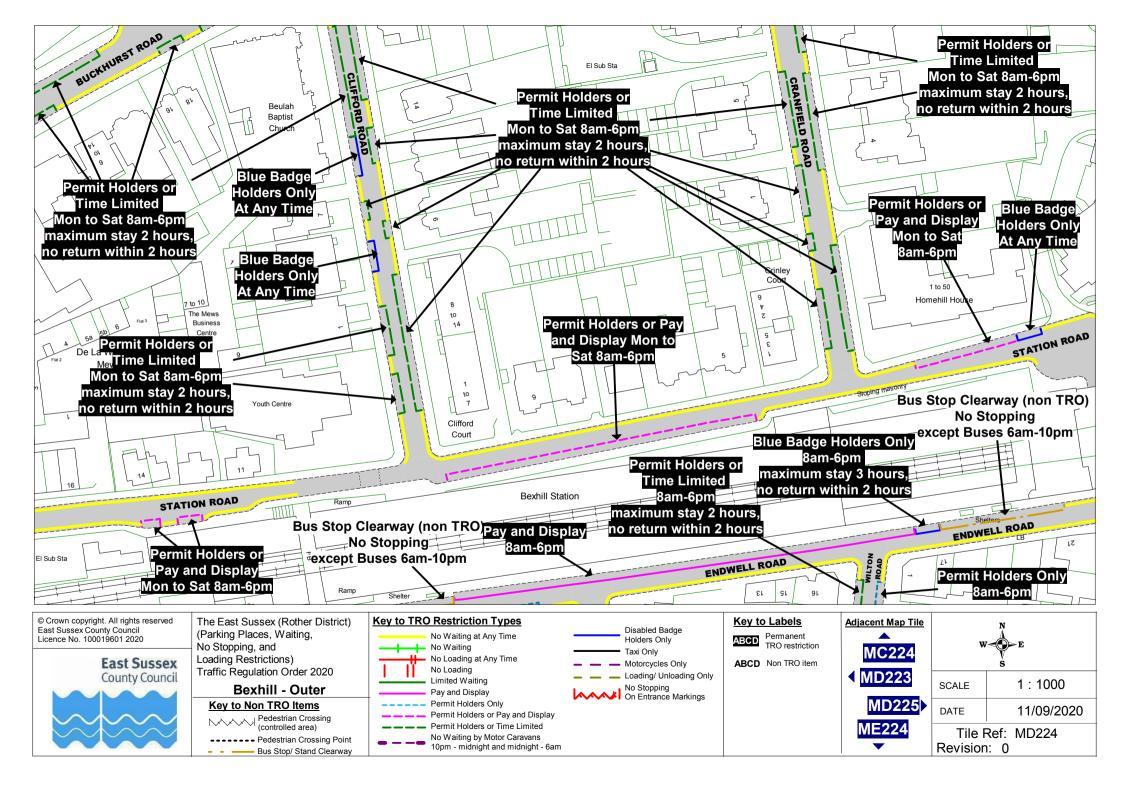
- -

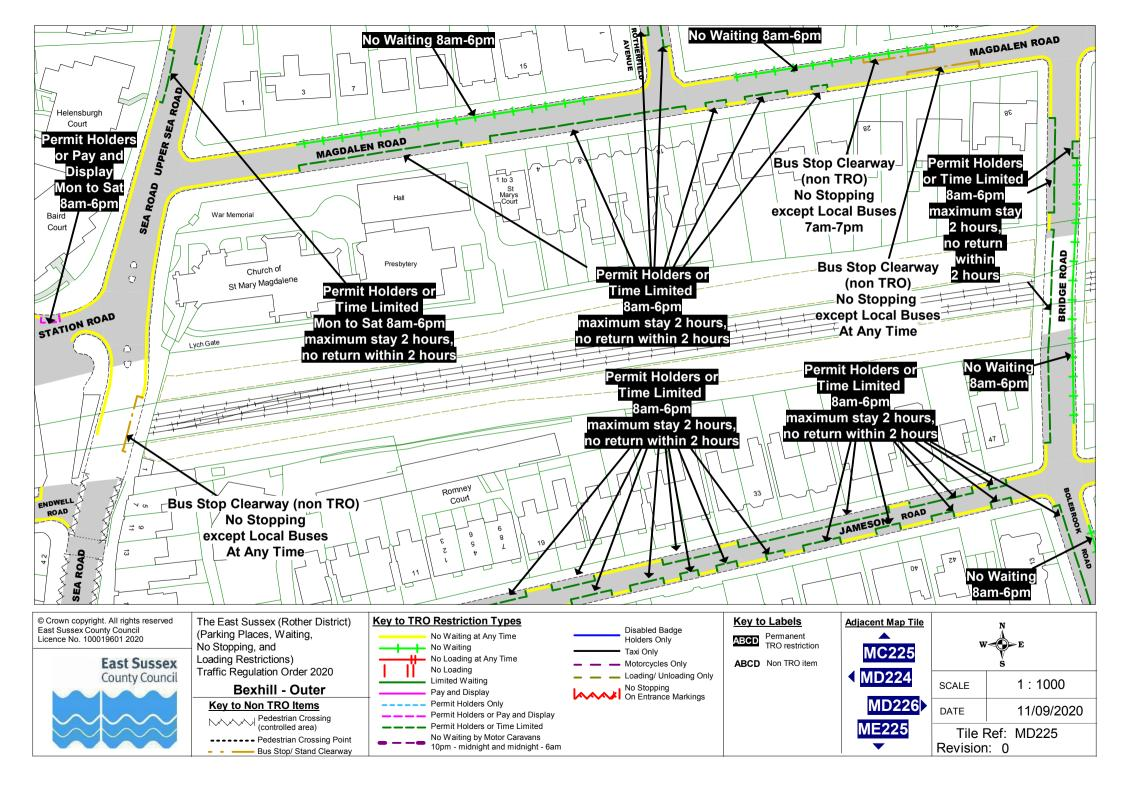
Key to Non TRO Items Pedestrian Crossing (controlled area) $\sim\sim\sim\sim$ ---- Pedestrian Crossing Point

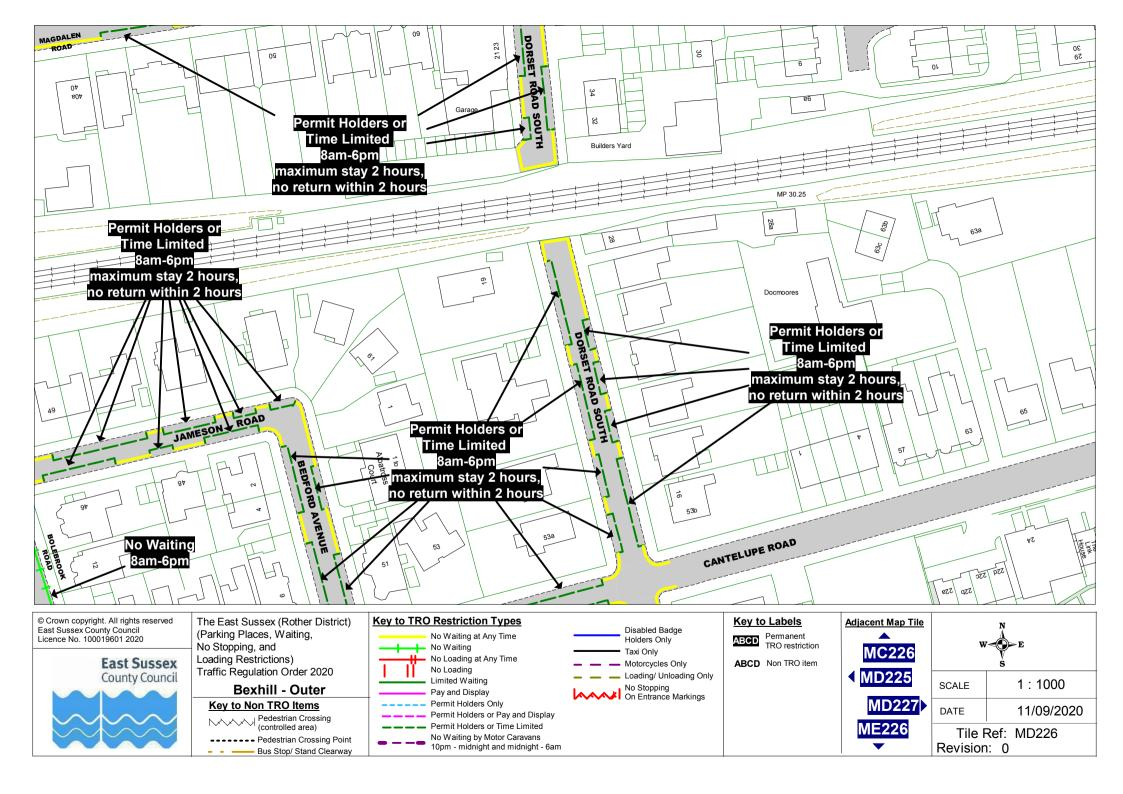
 Bus Stop/ Stand Clearway - - ---

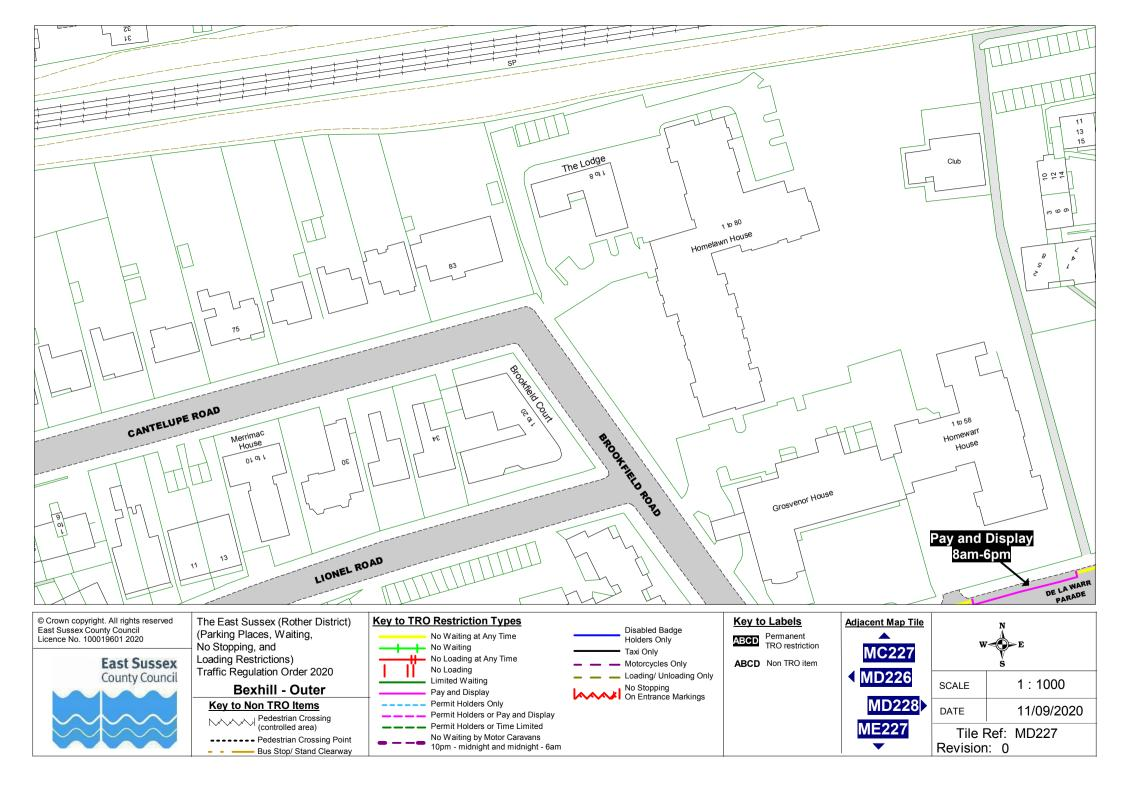


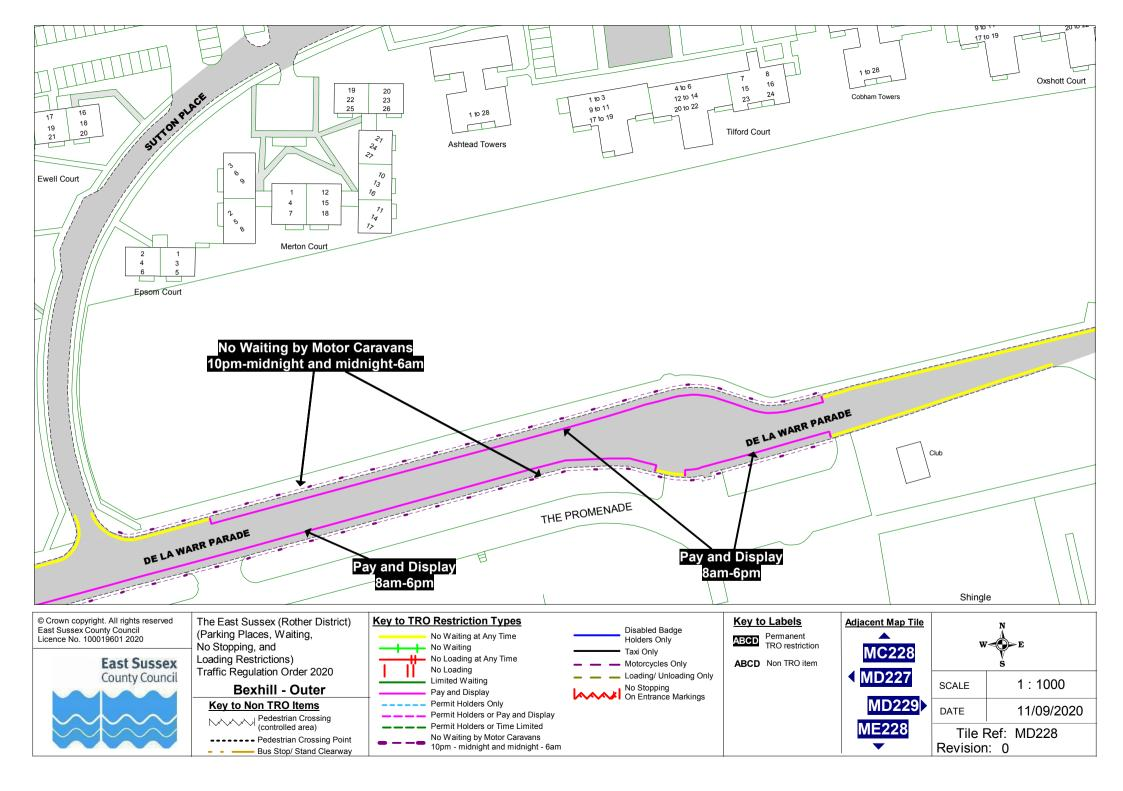


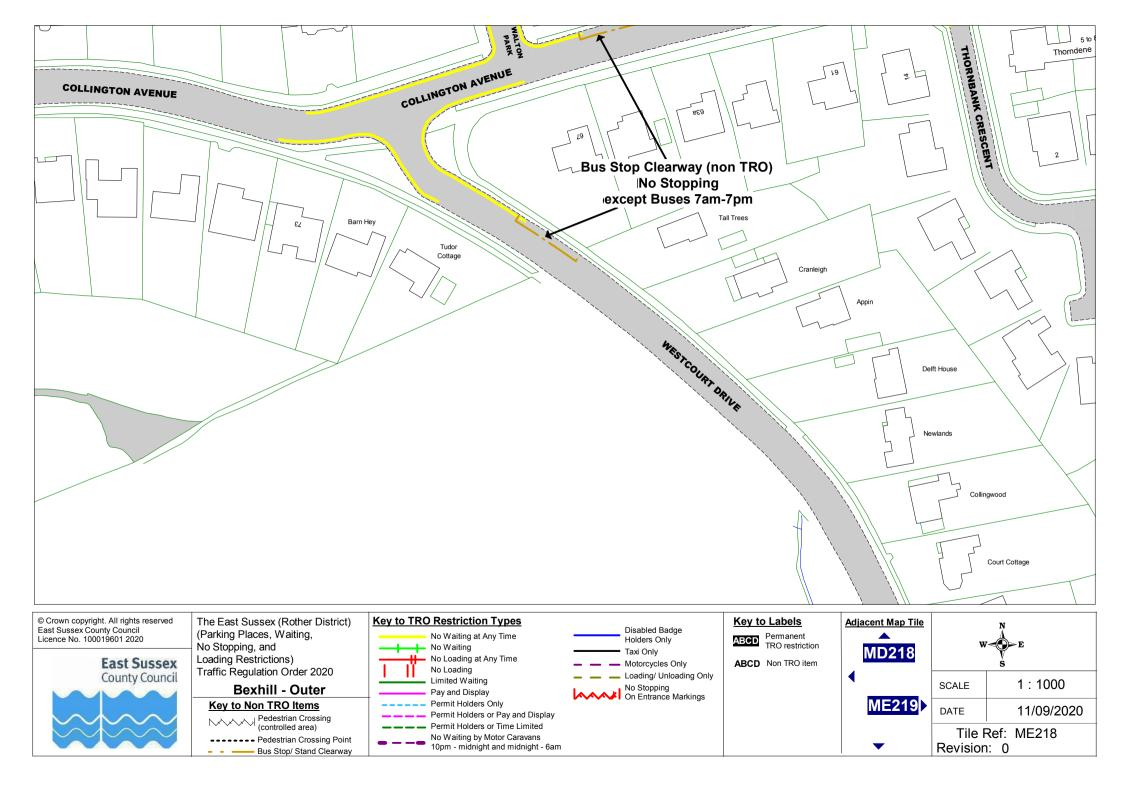


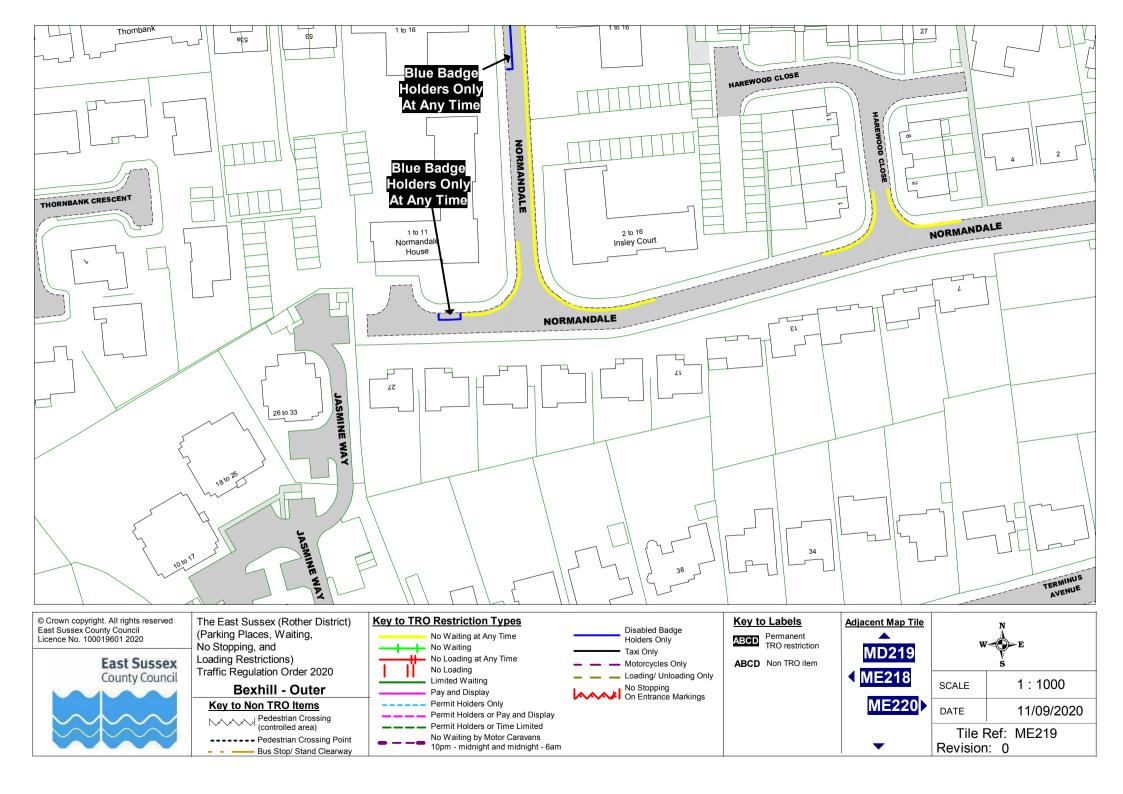


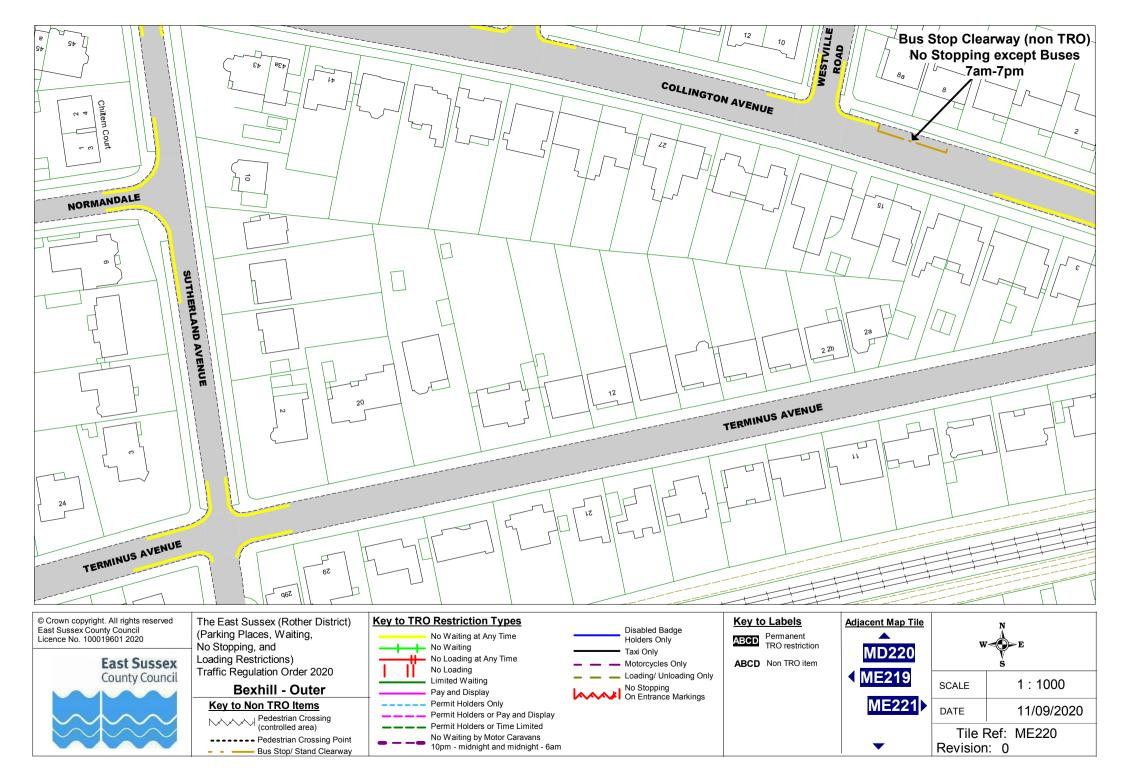


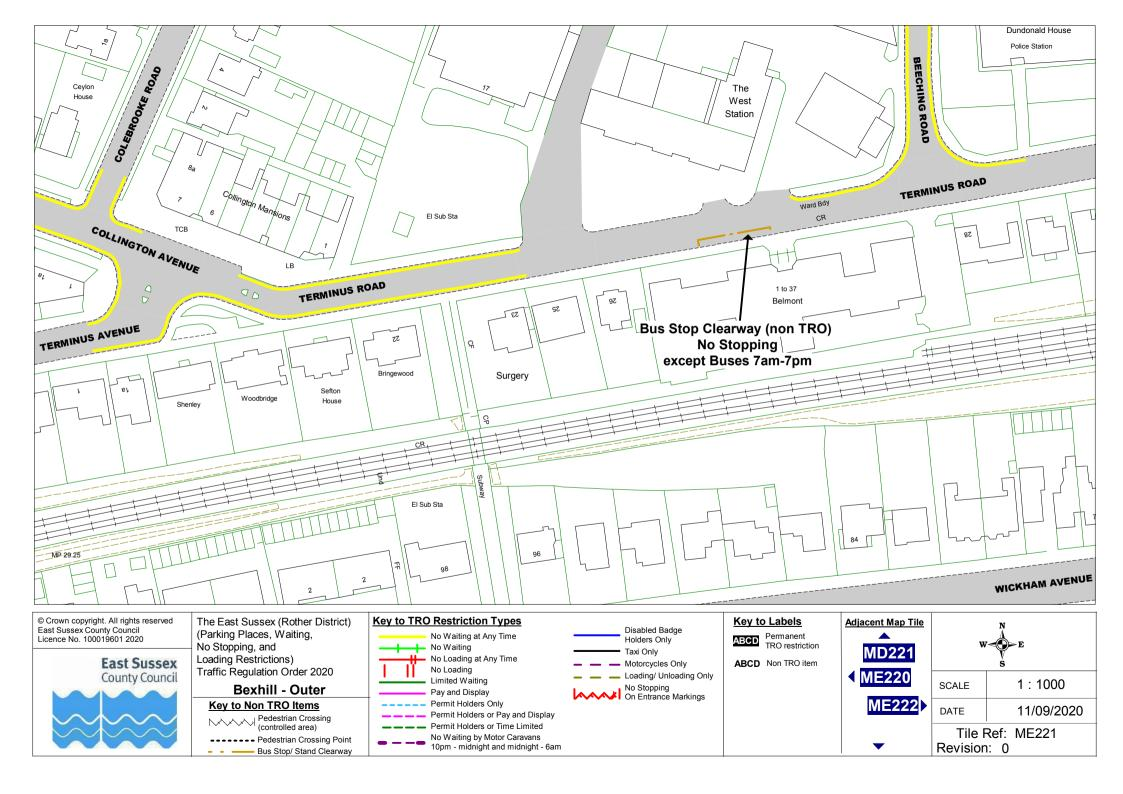


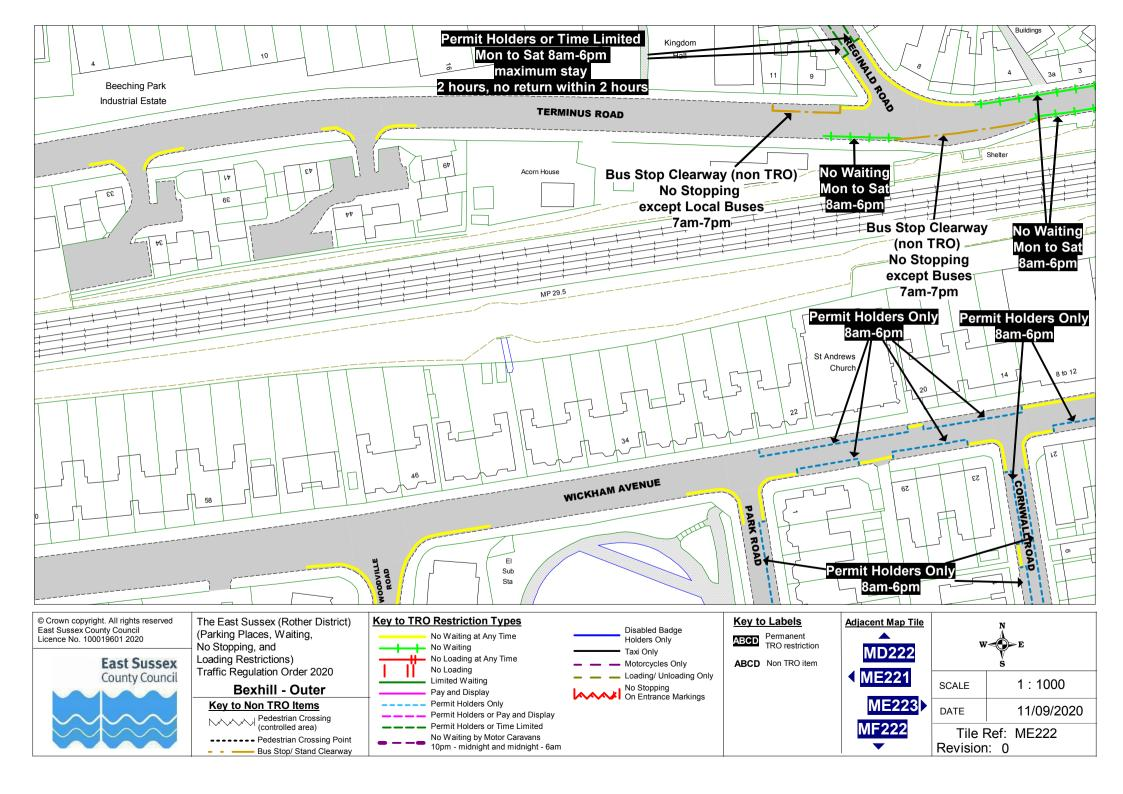


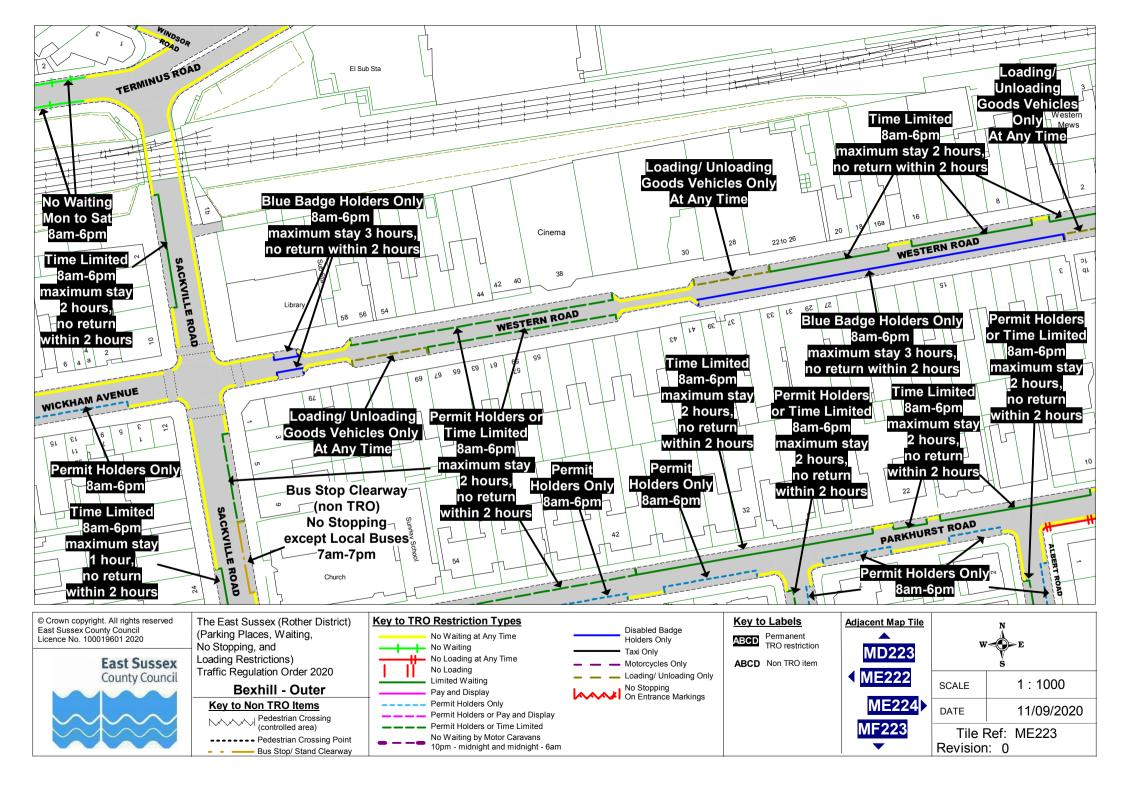


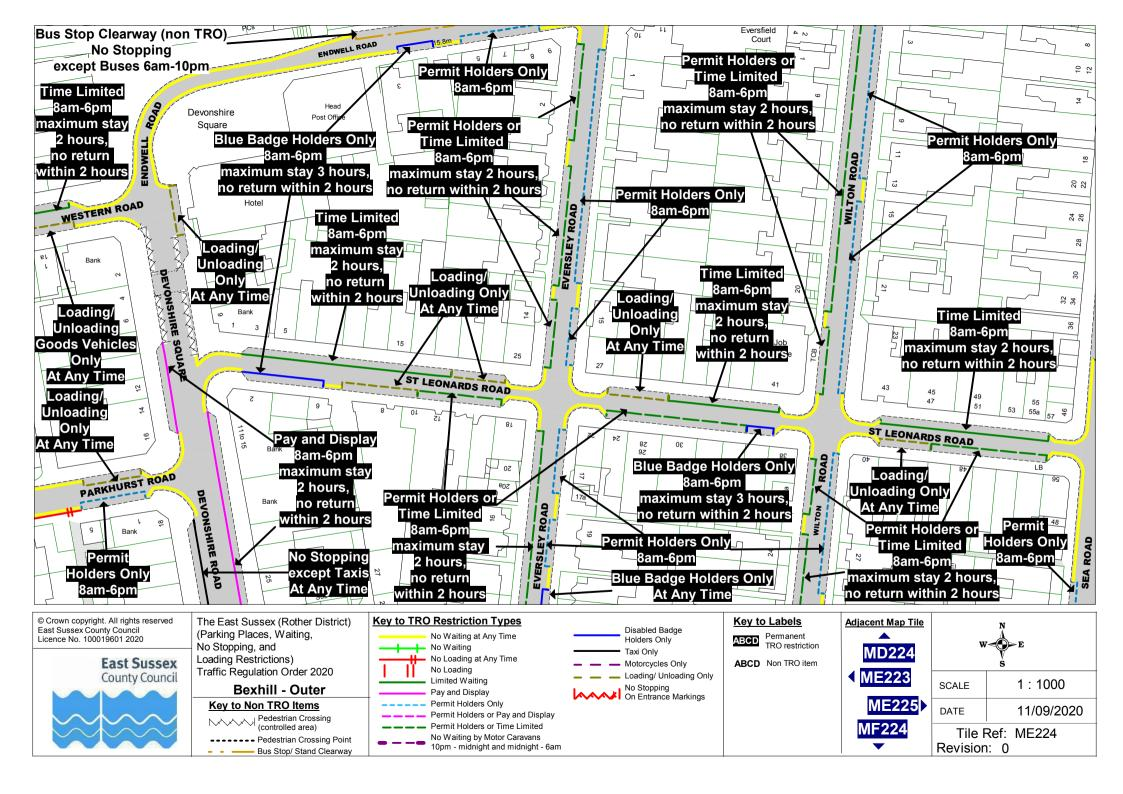


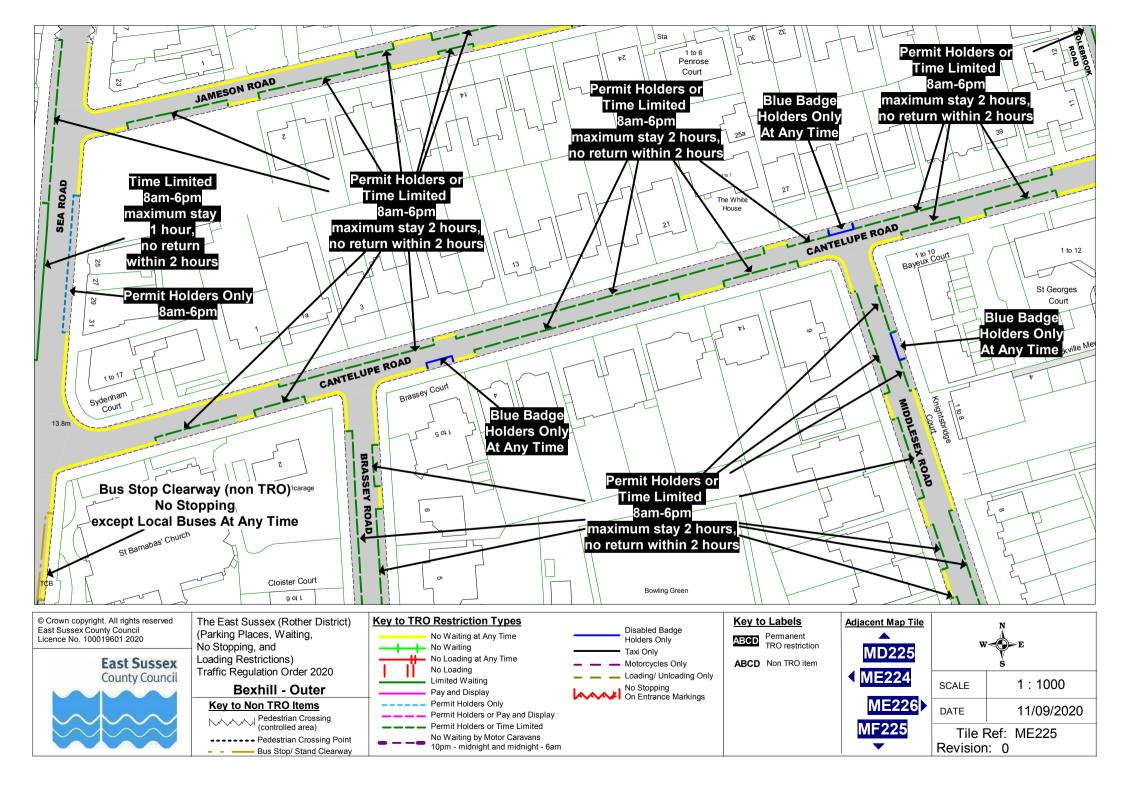


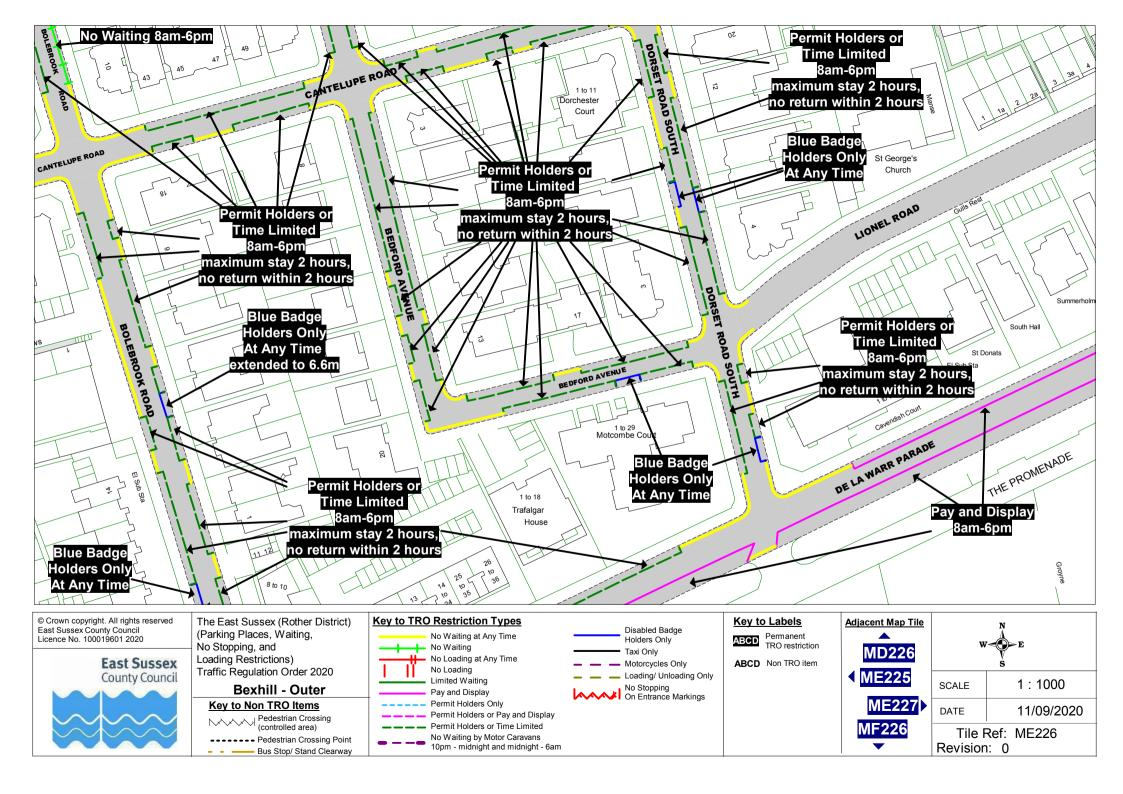


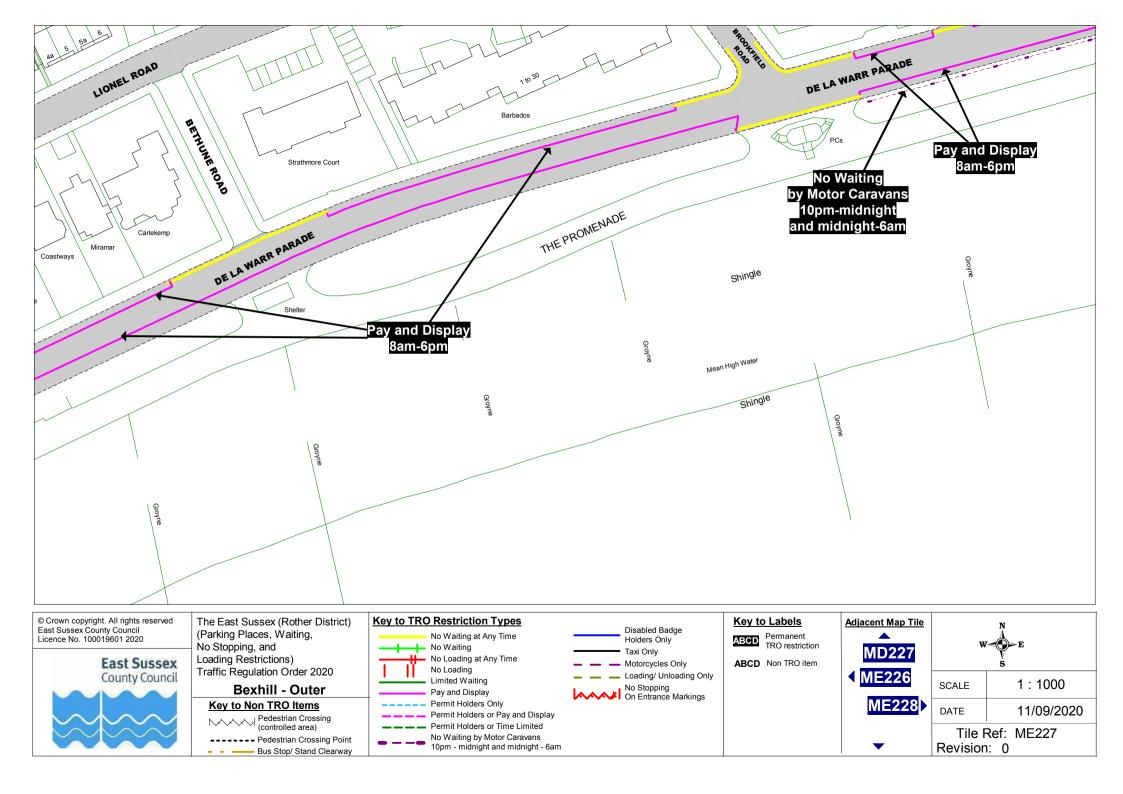


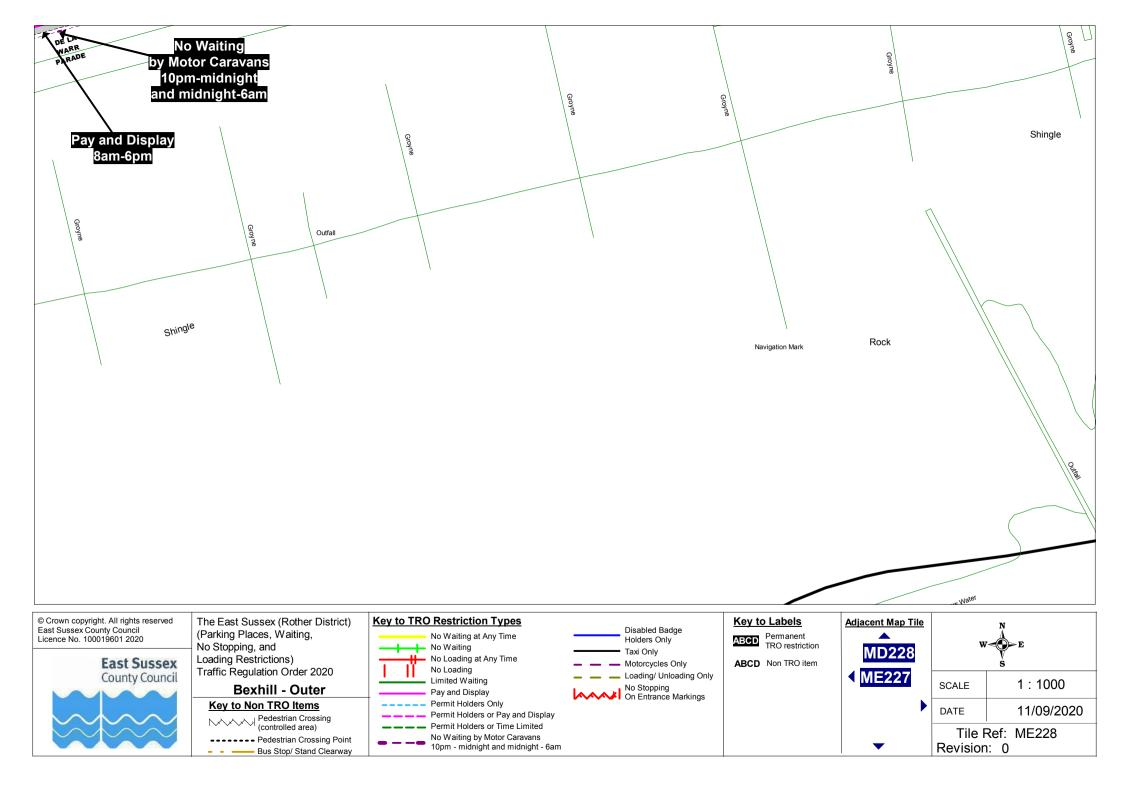


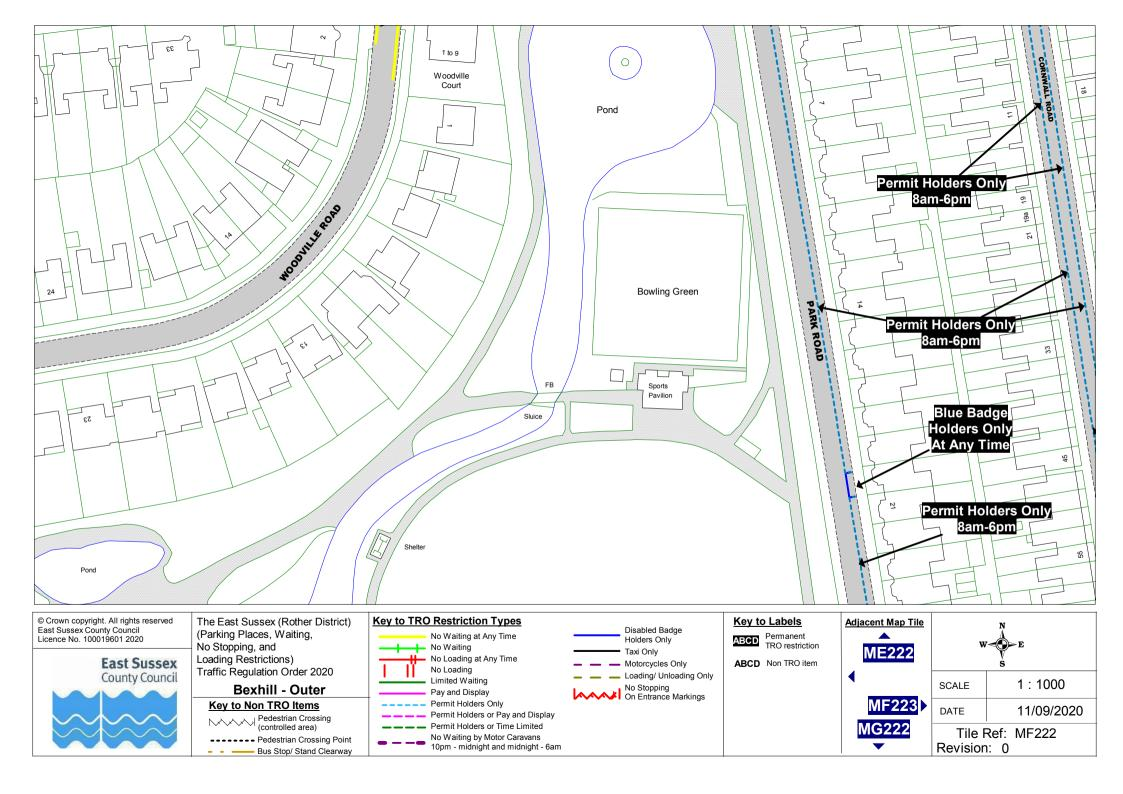


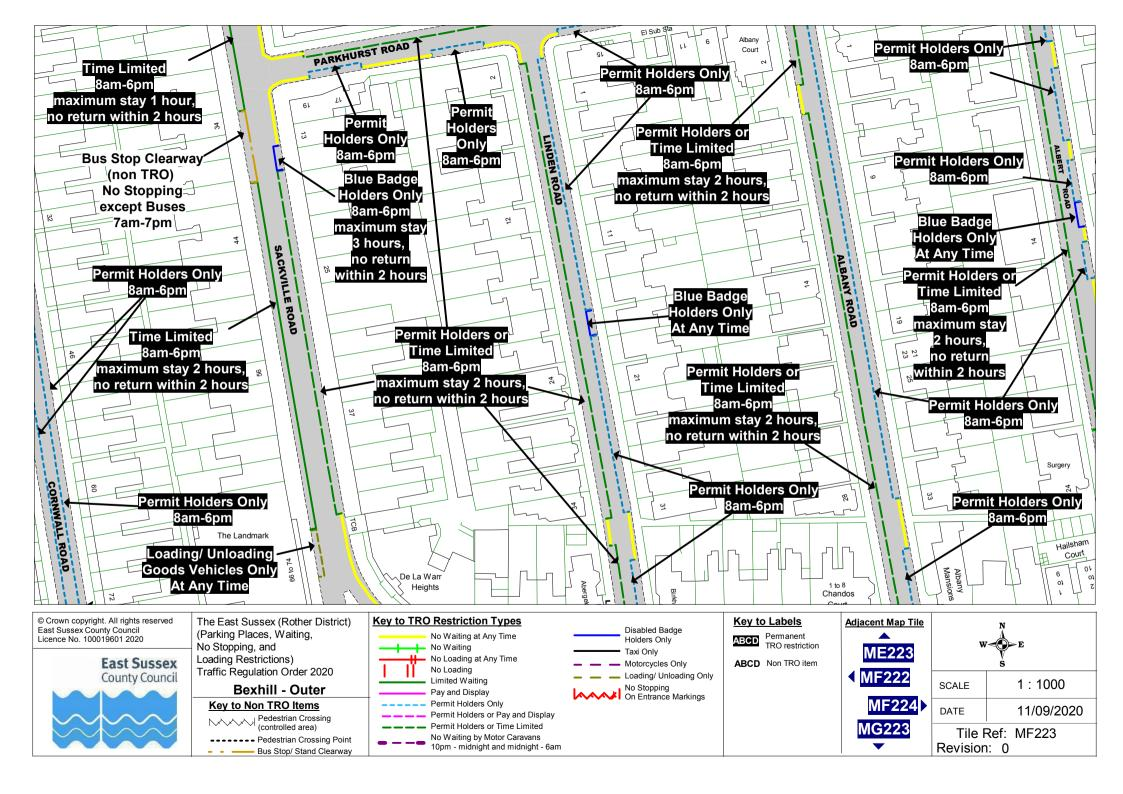


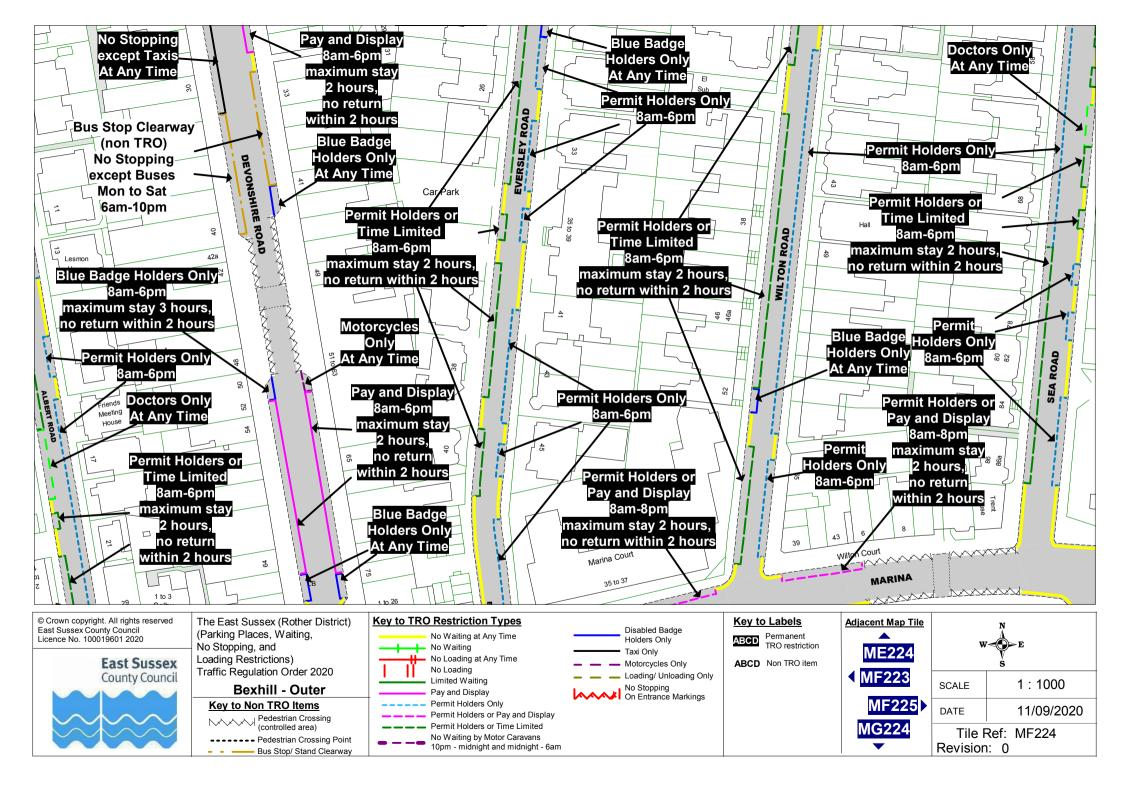


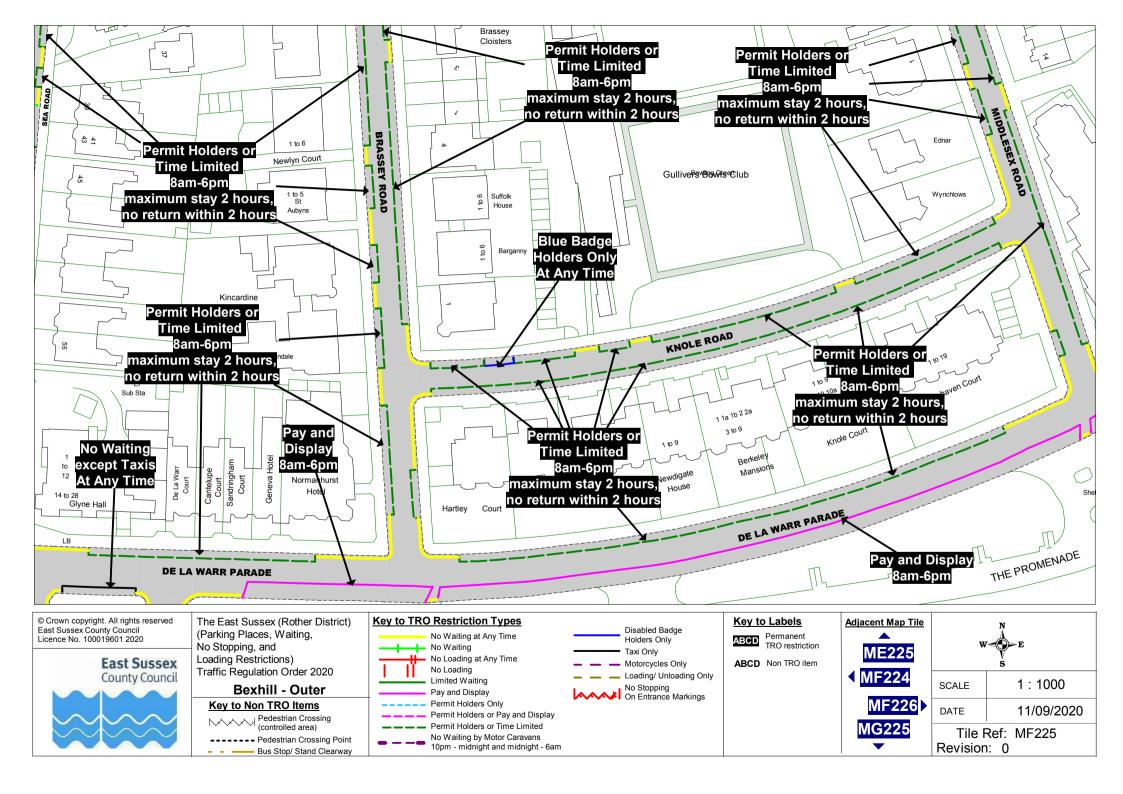


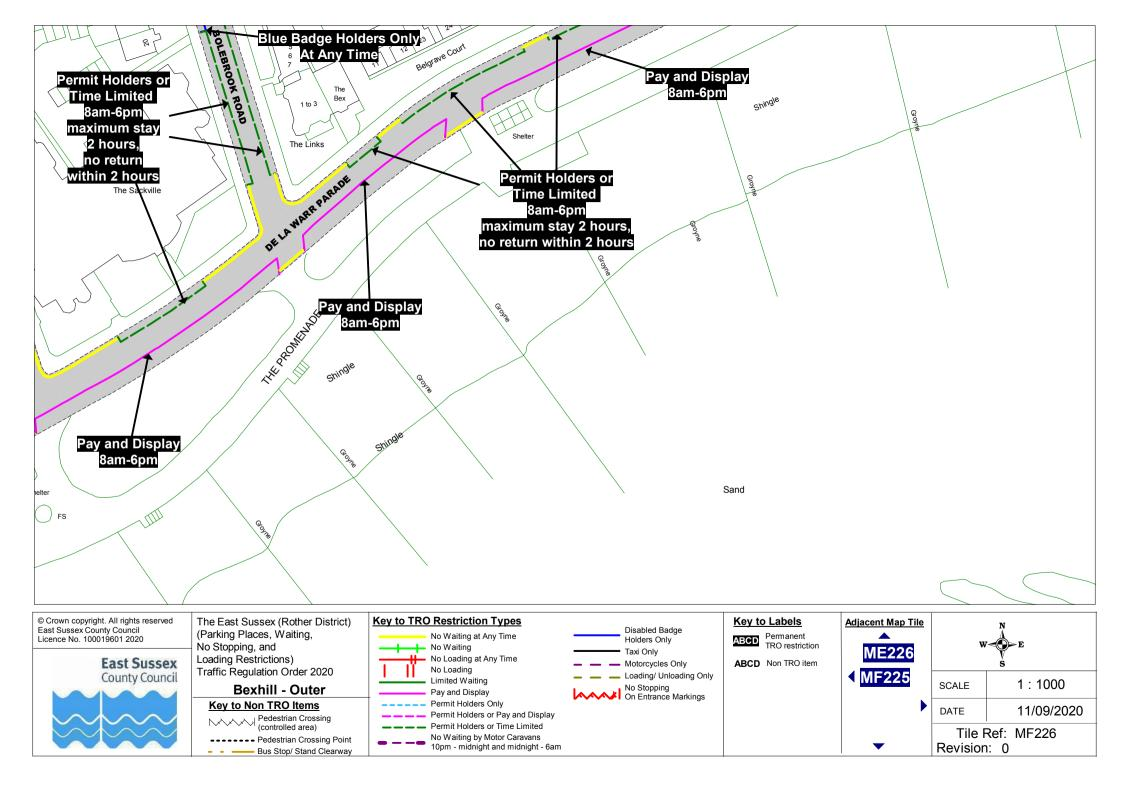


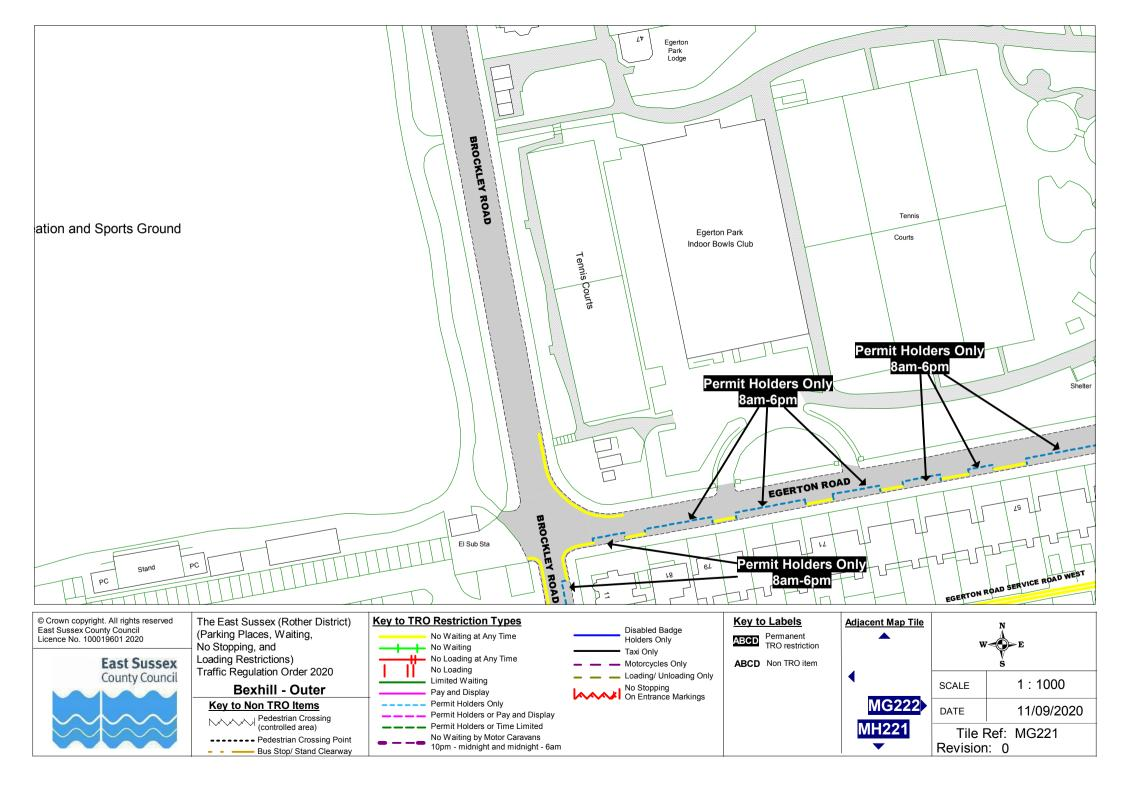


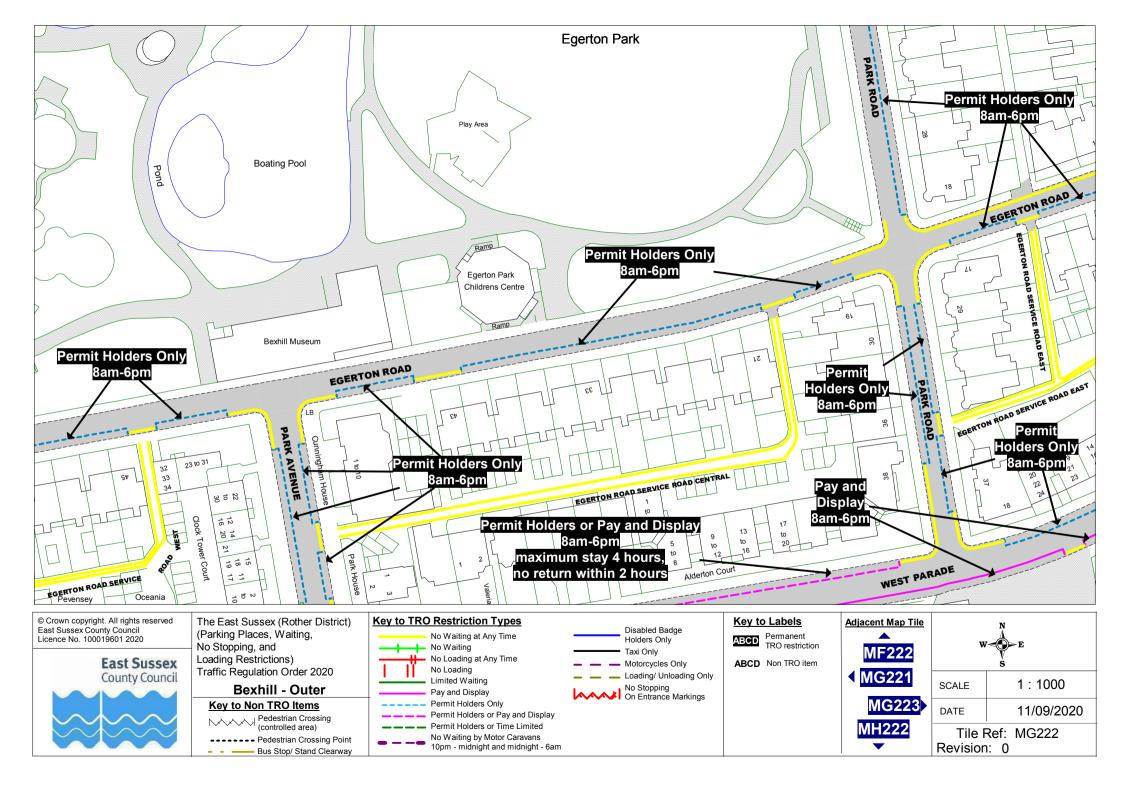


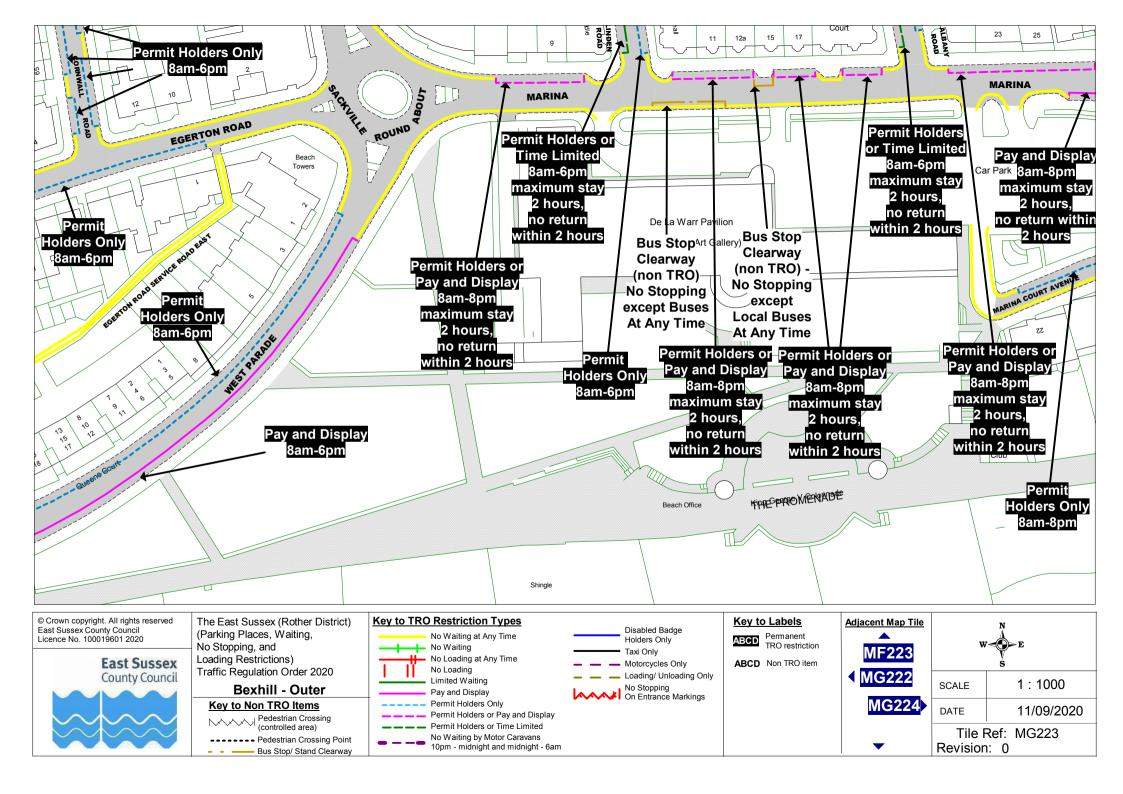


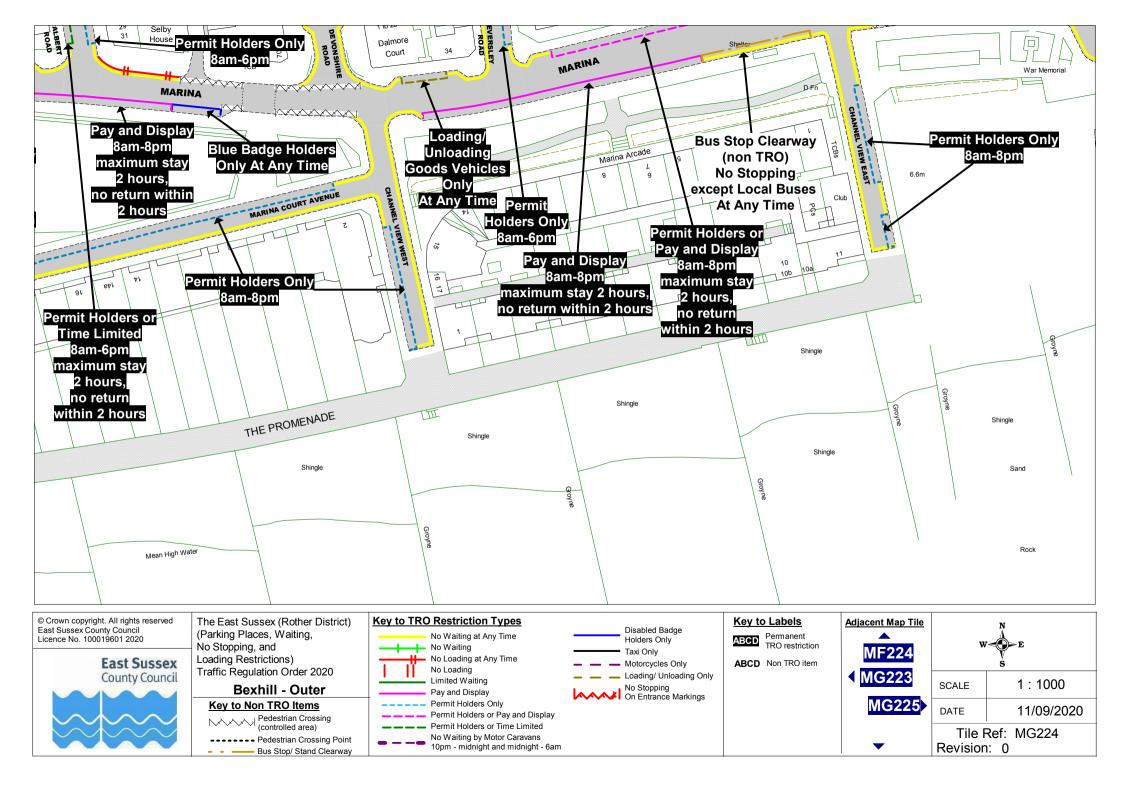


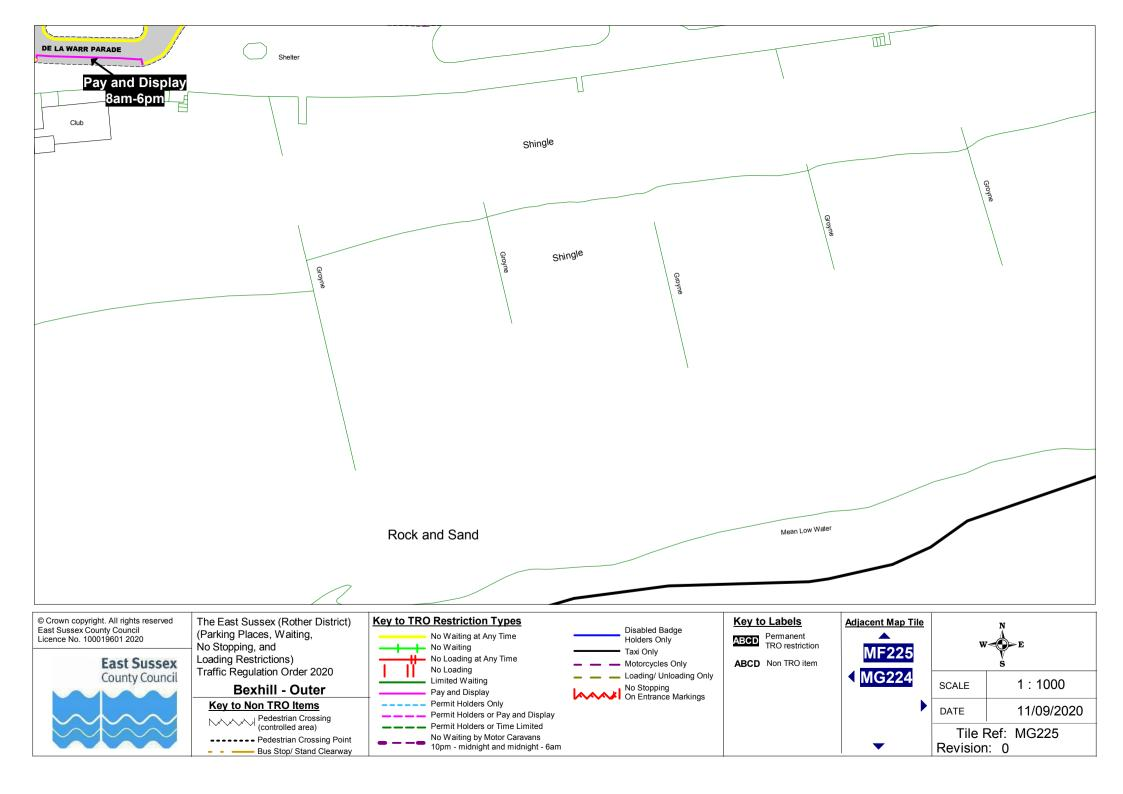


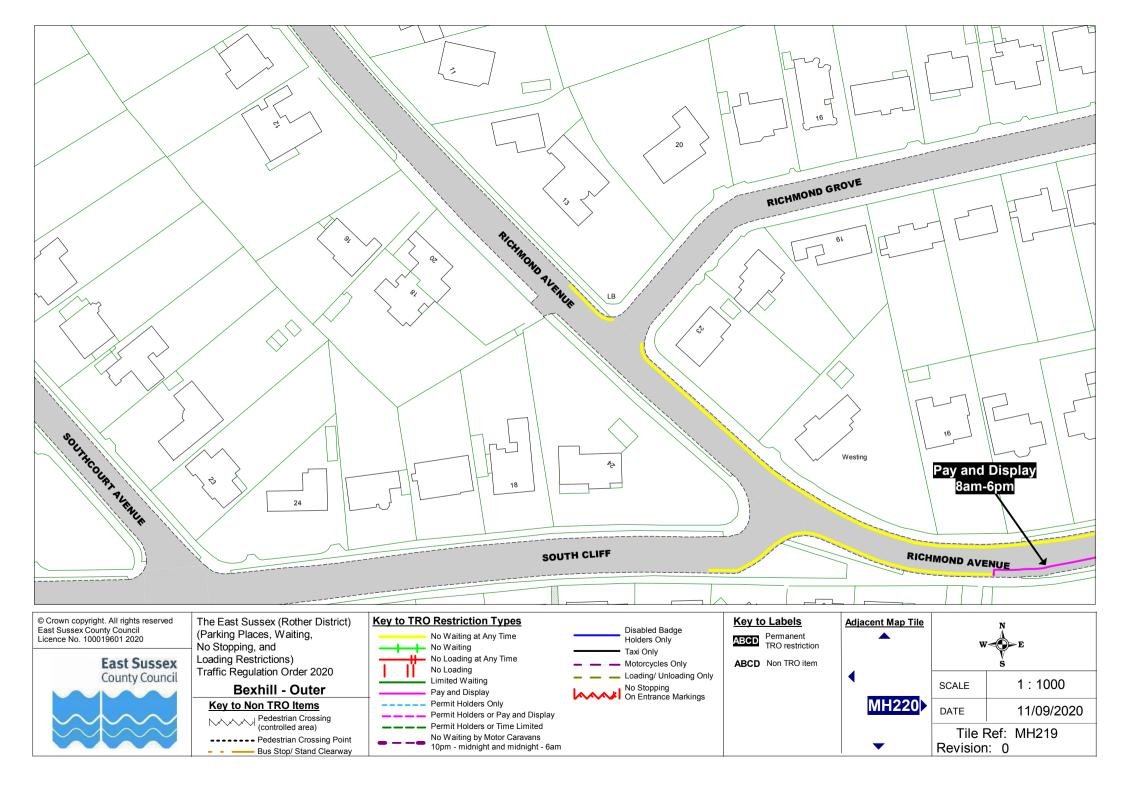


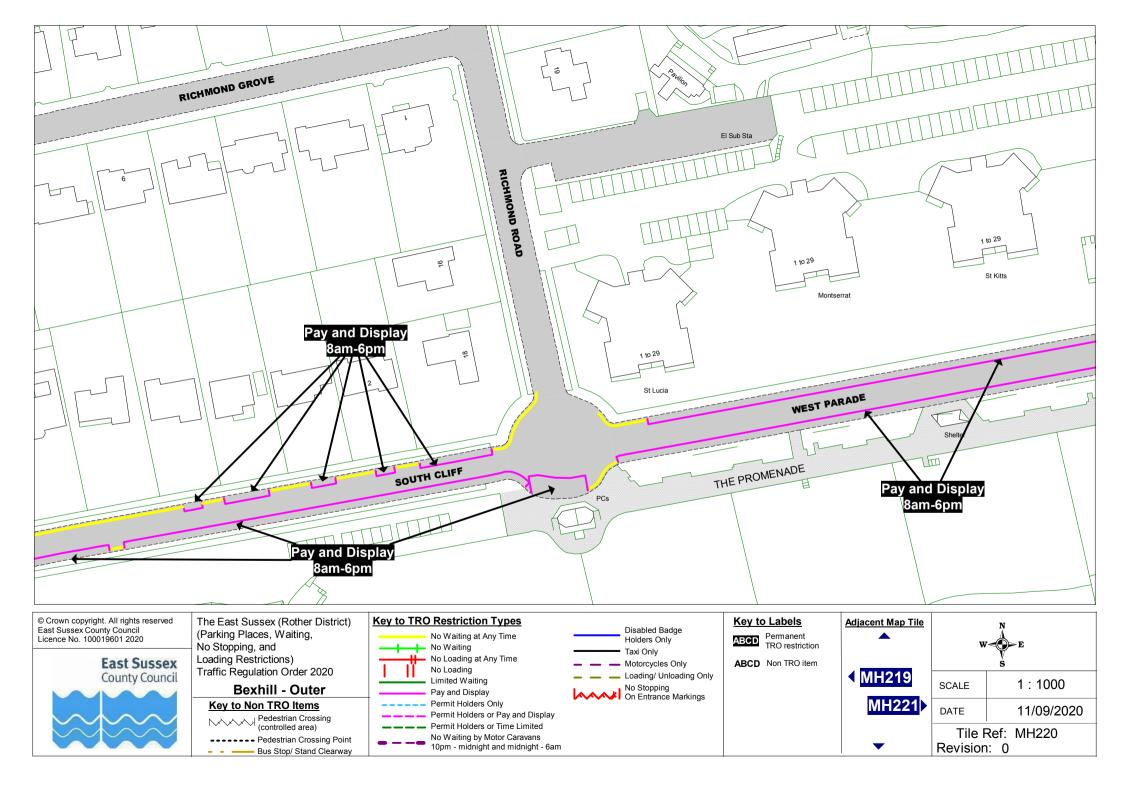


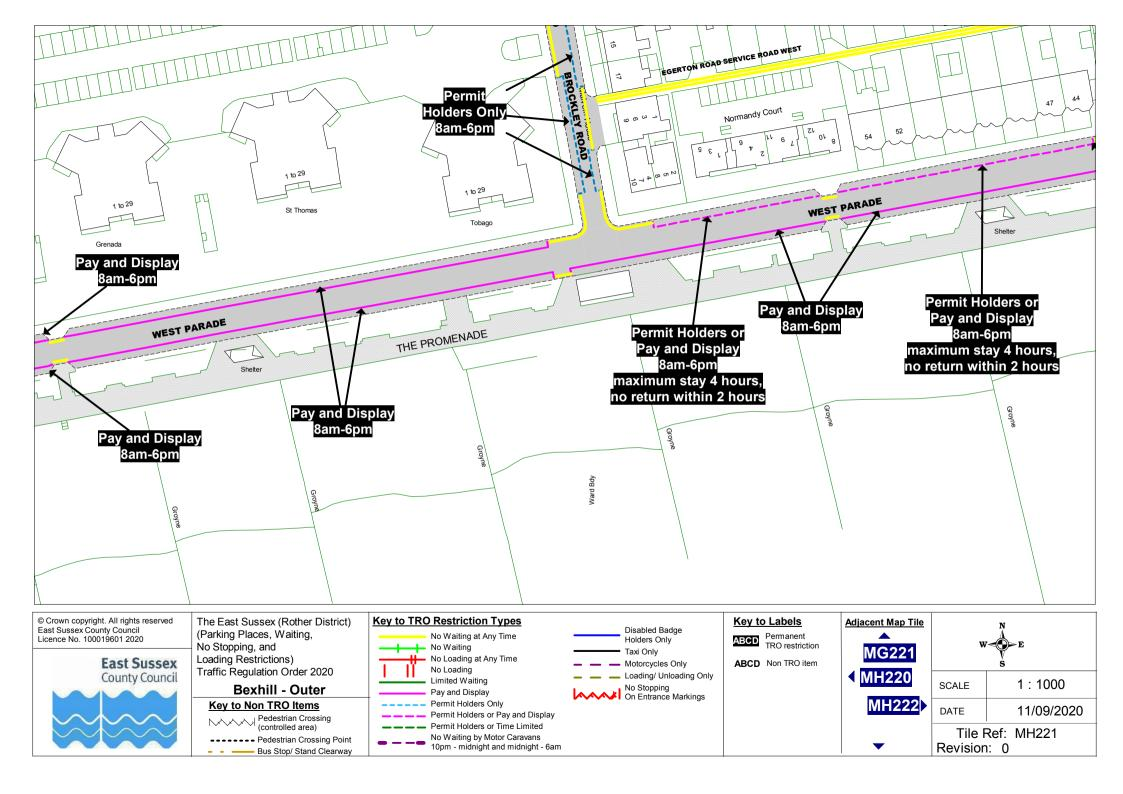


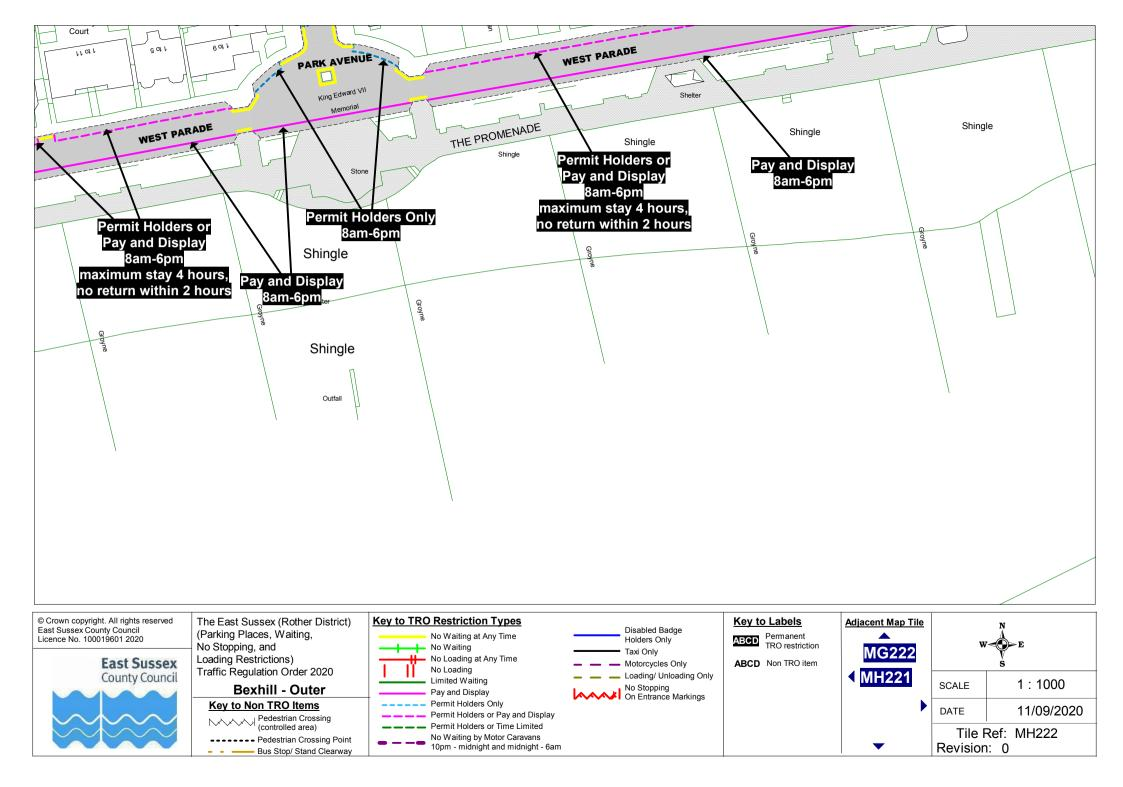


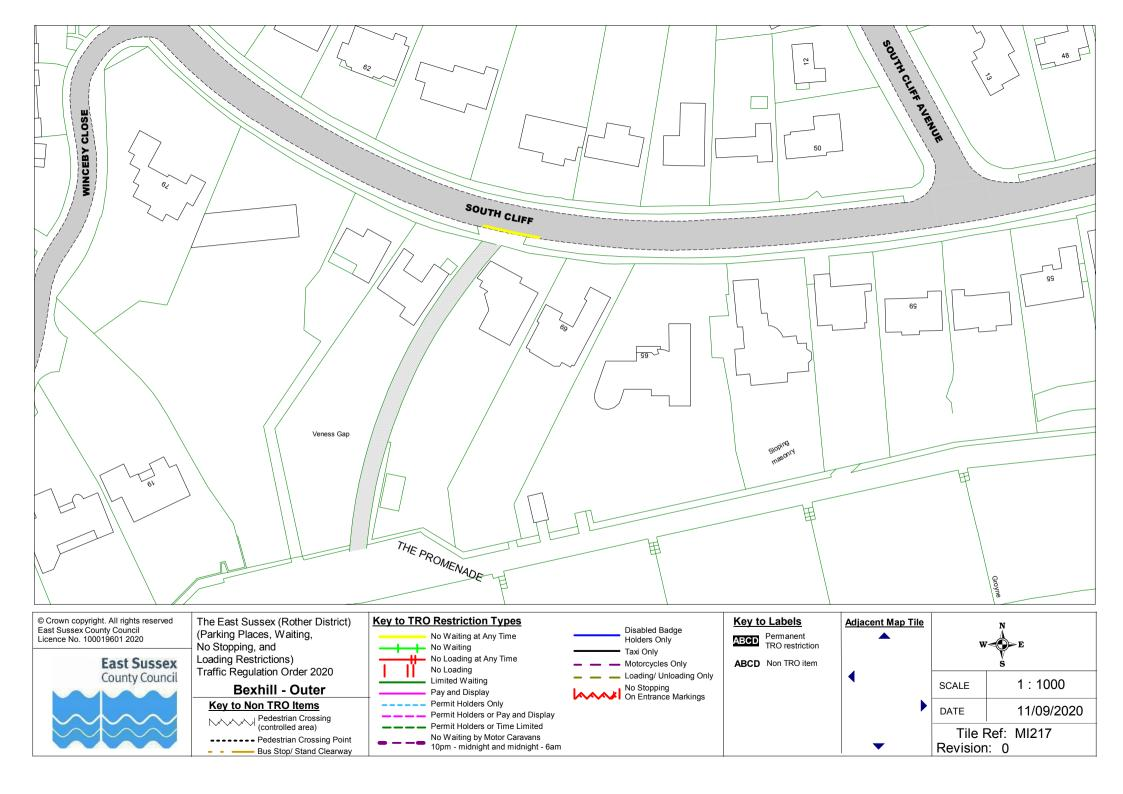


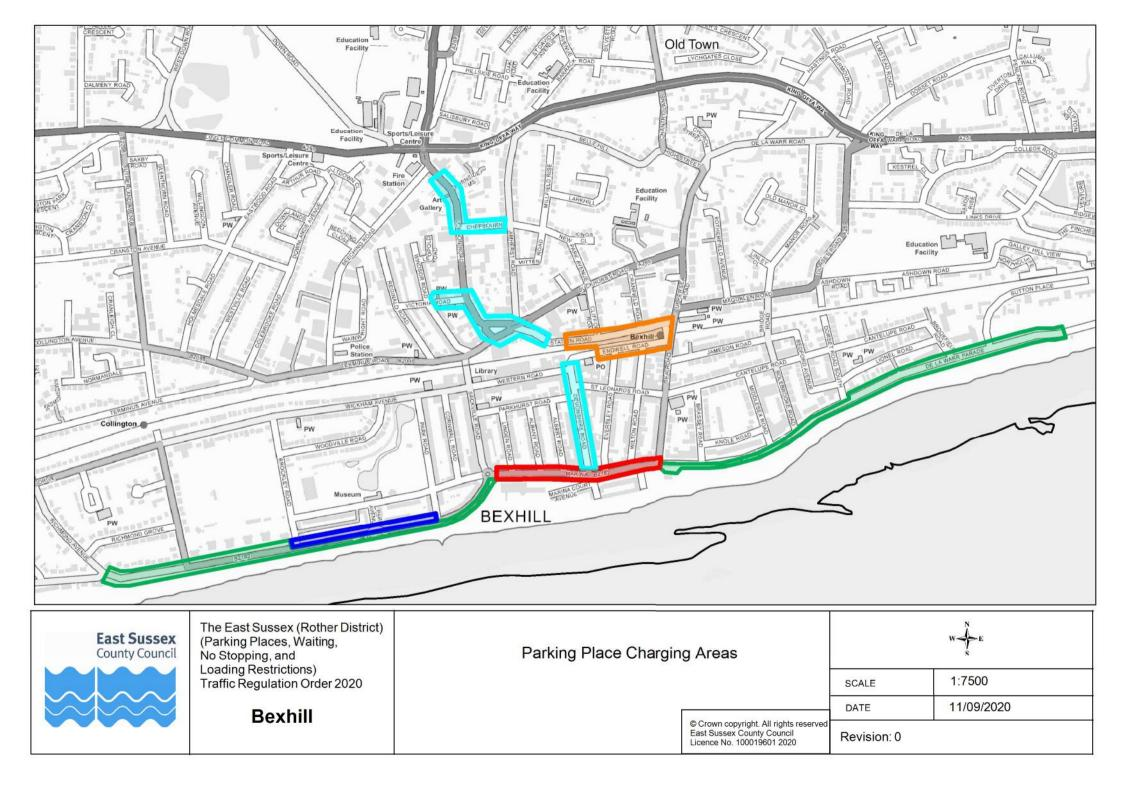


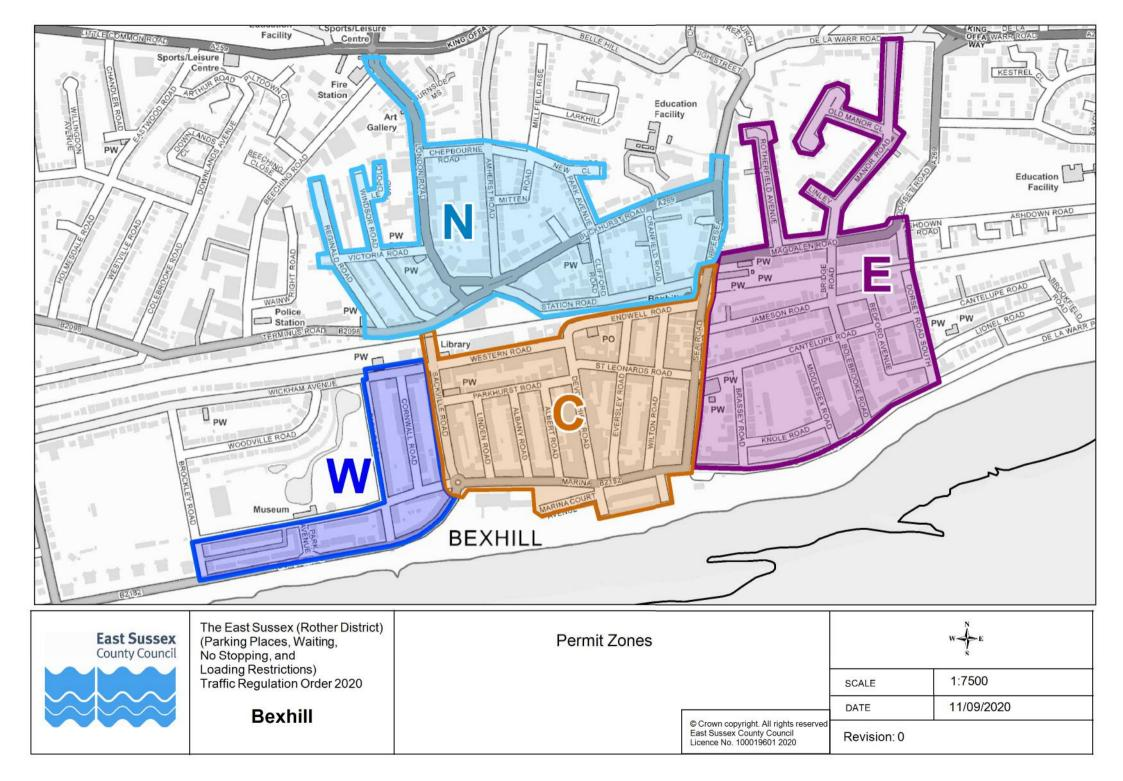


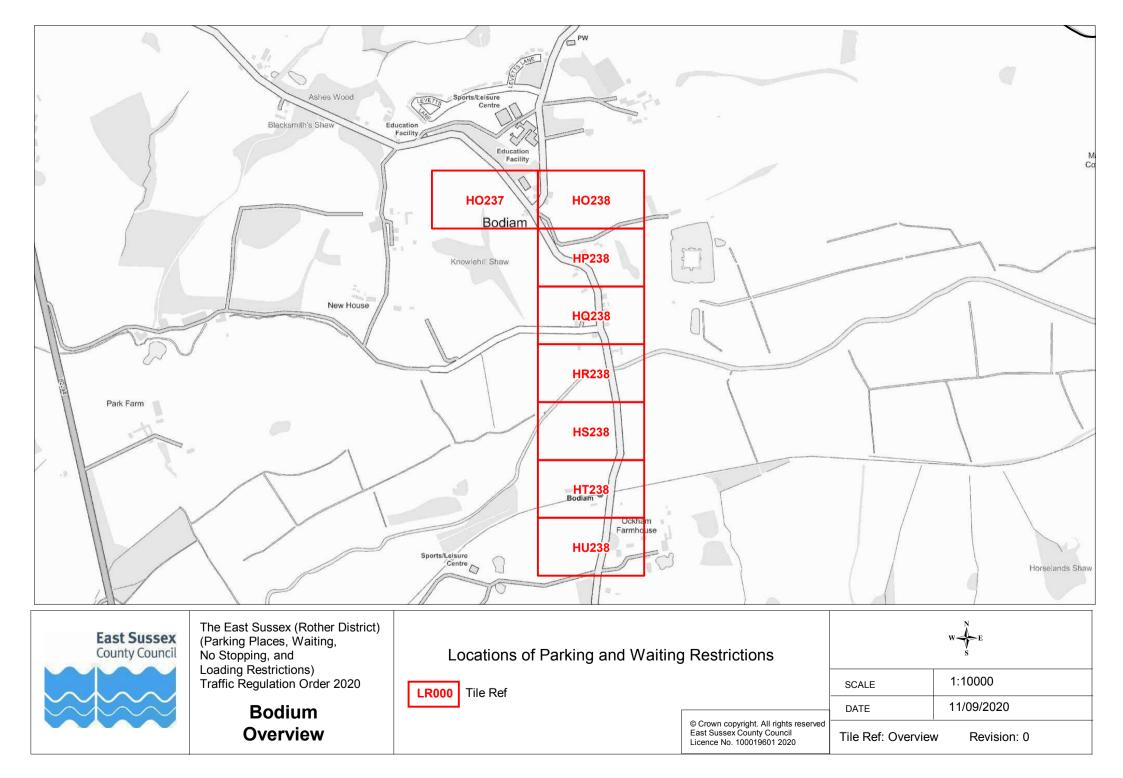


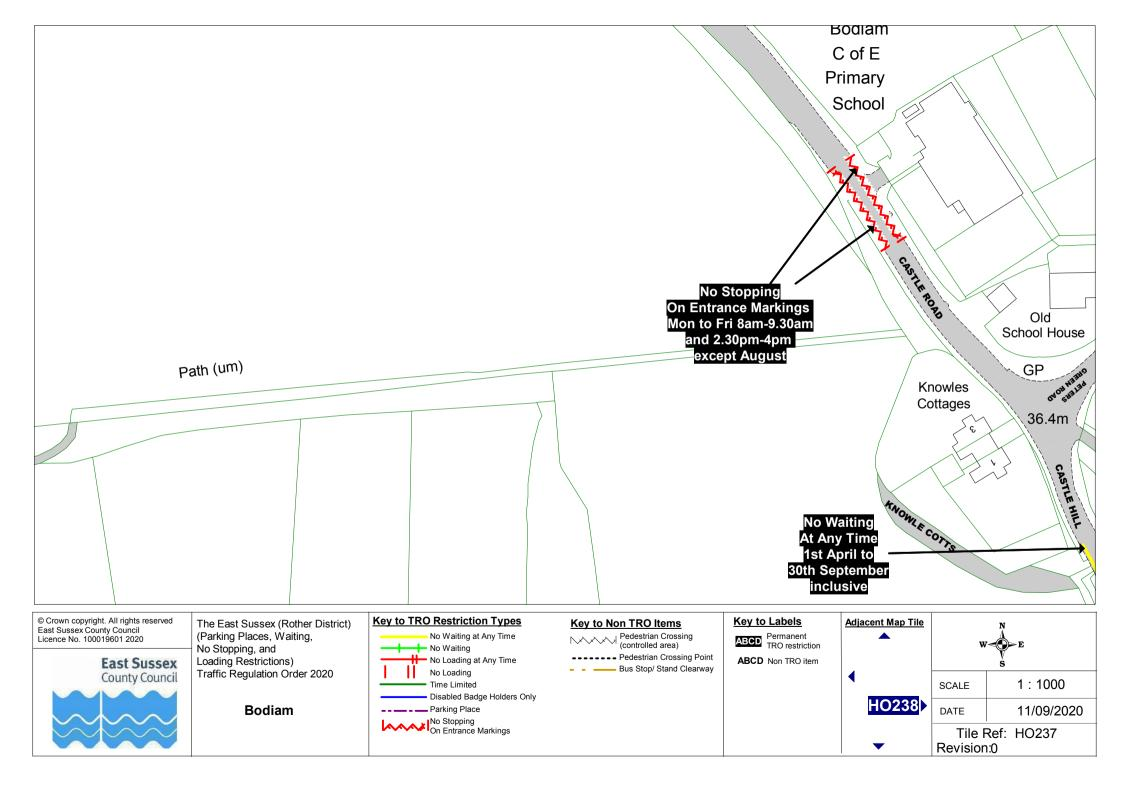


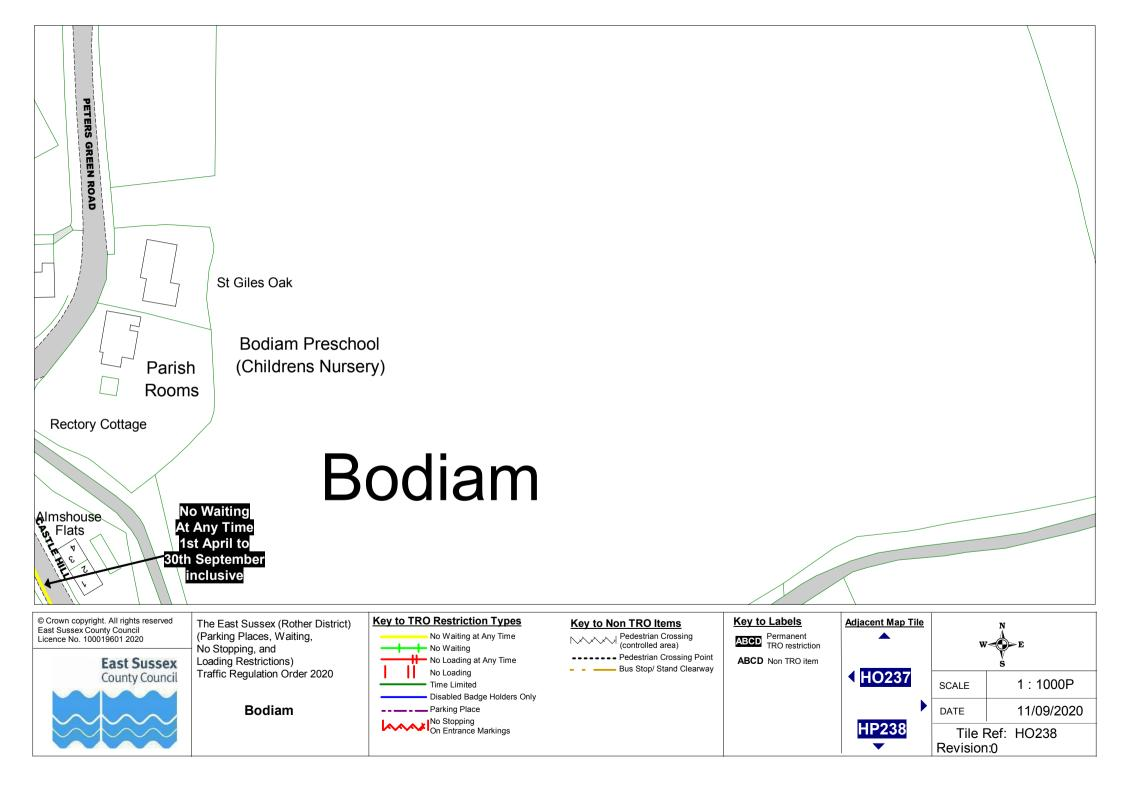


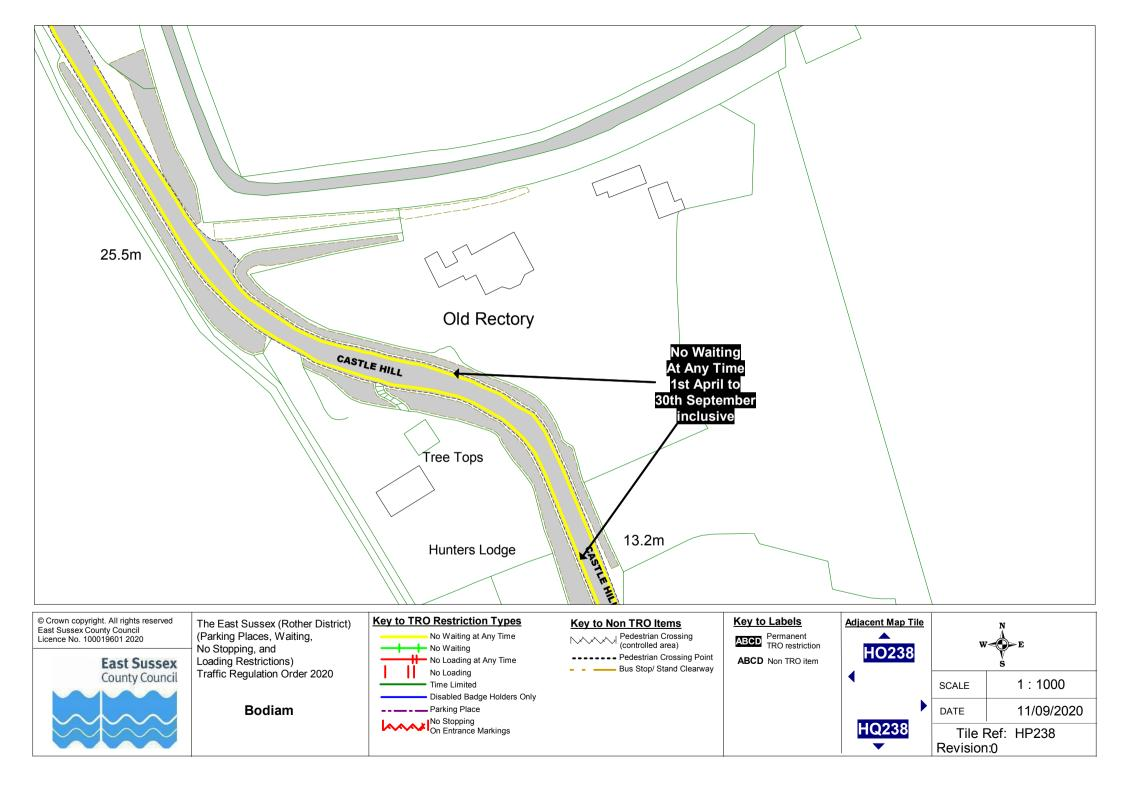


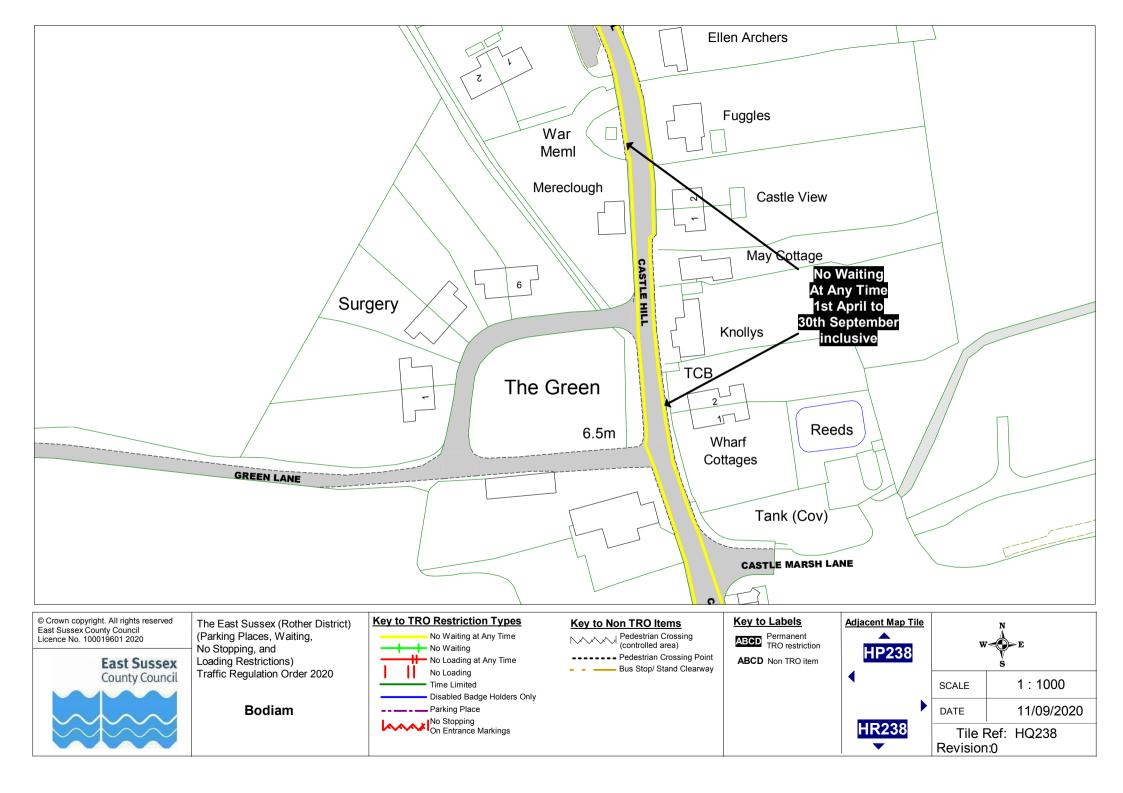


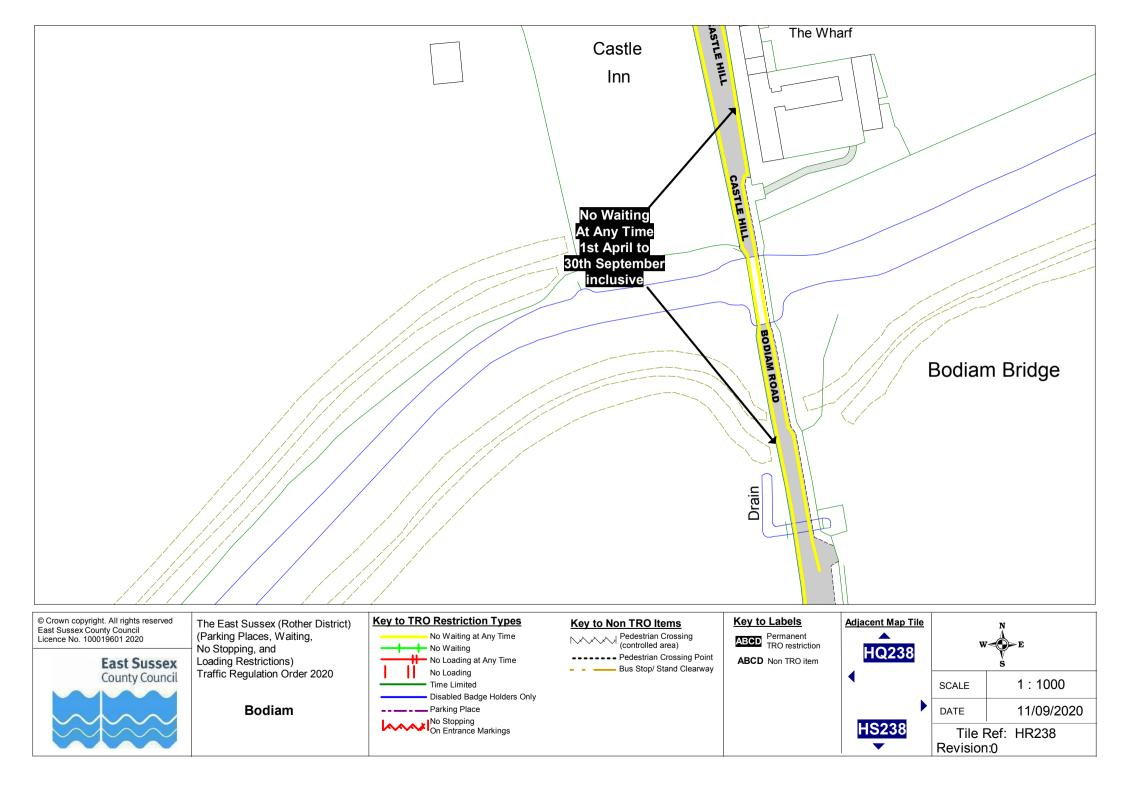


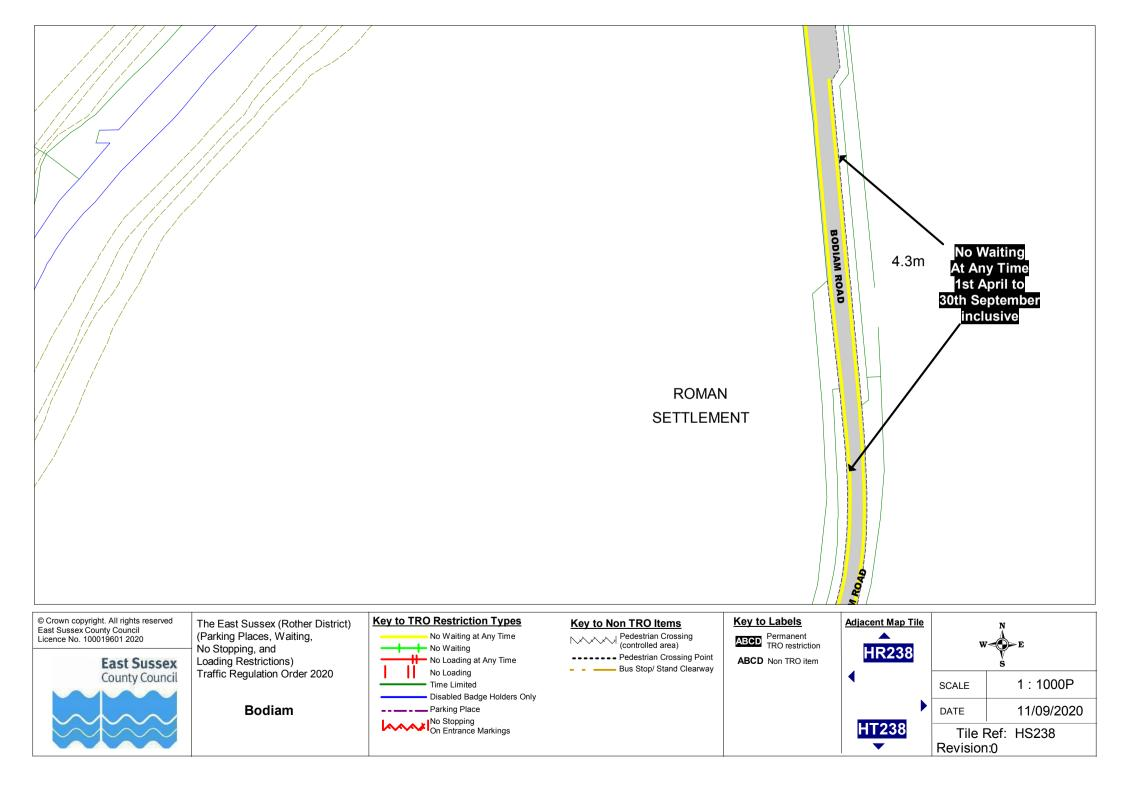


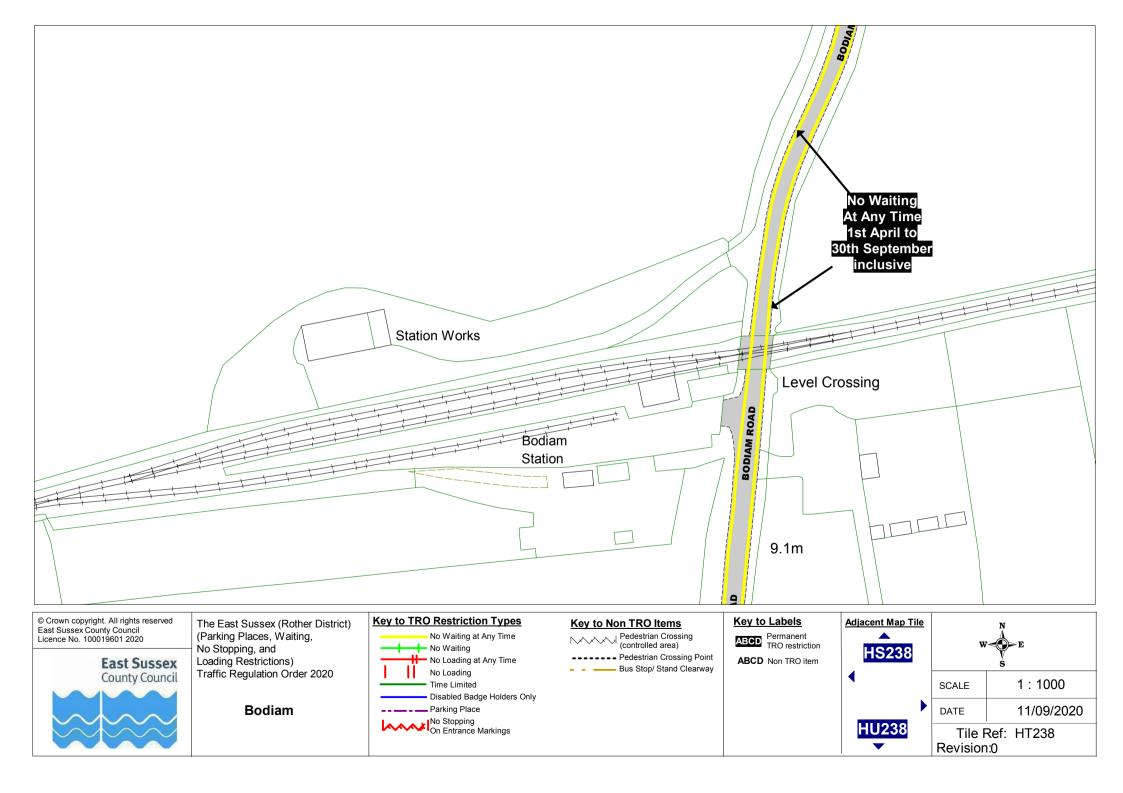


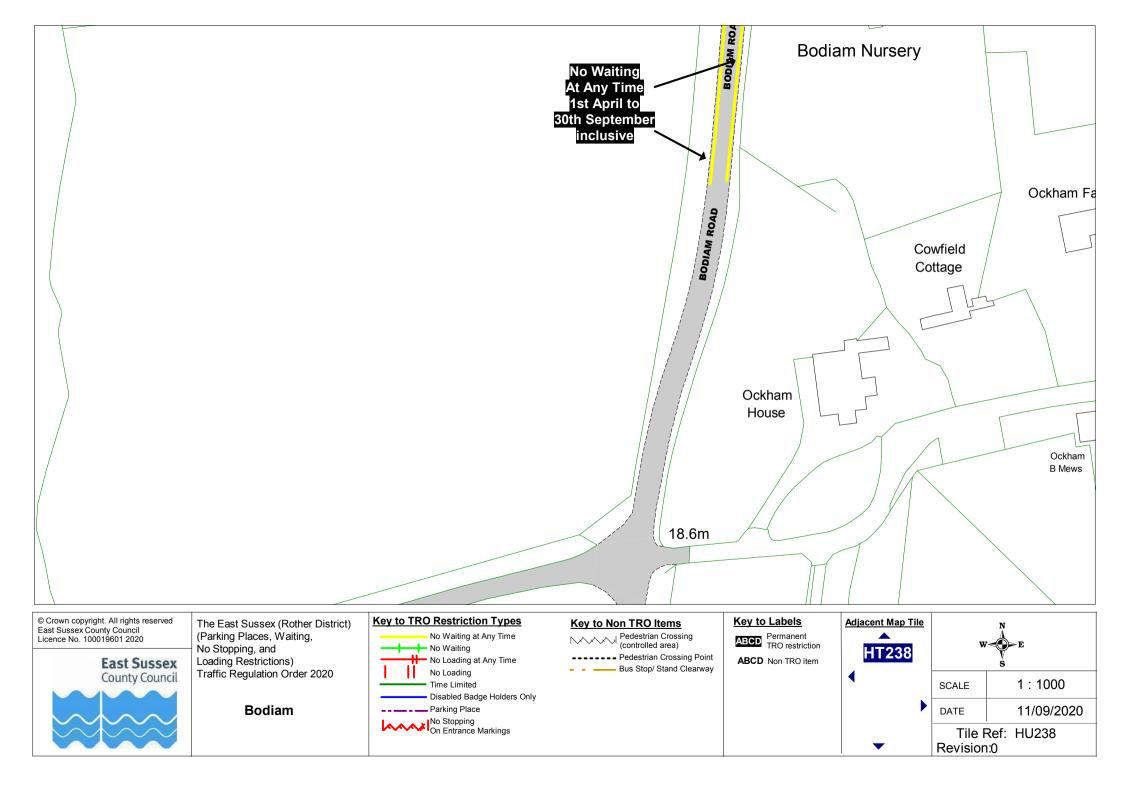






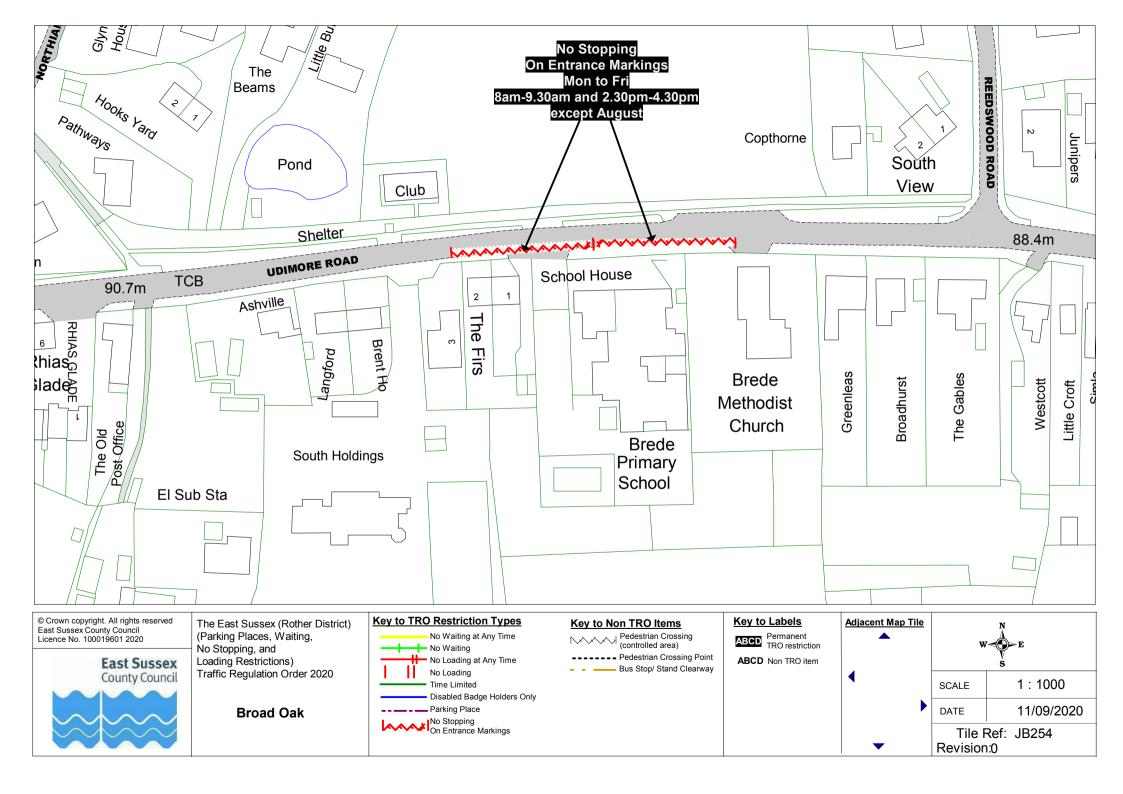


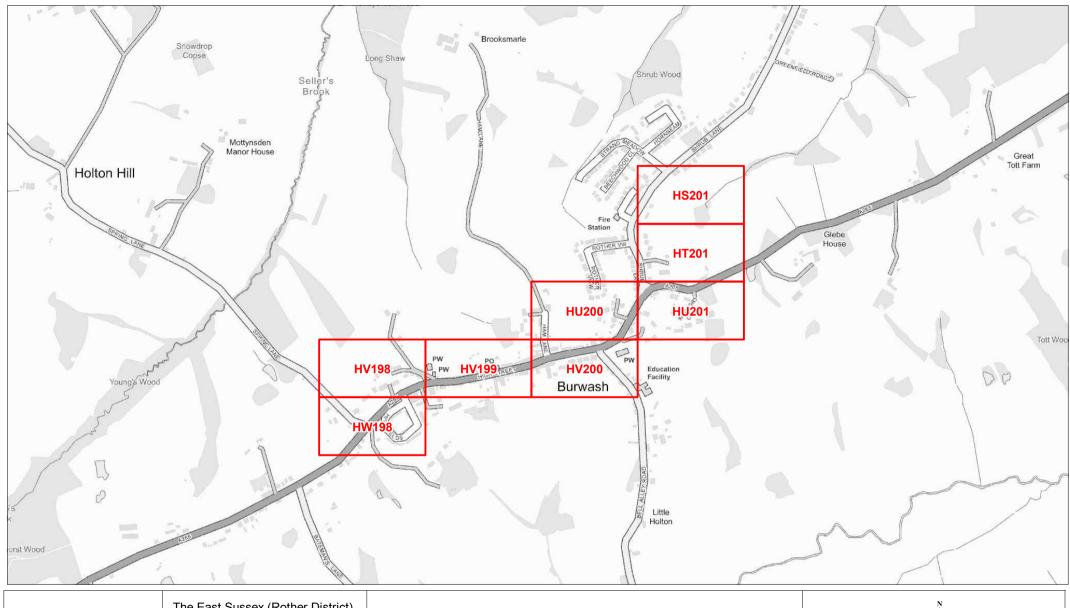




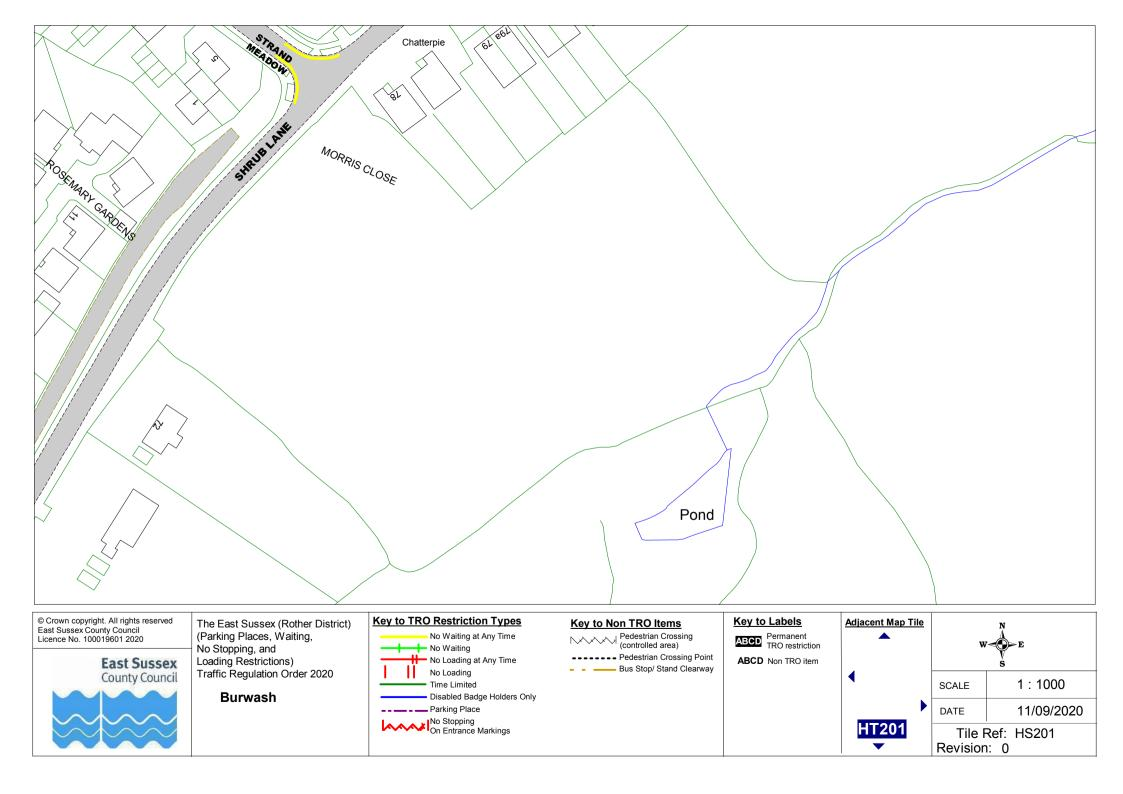


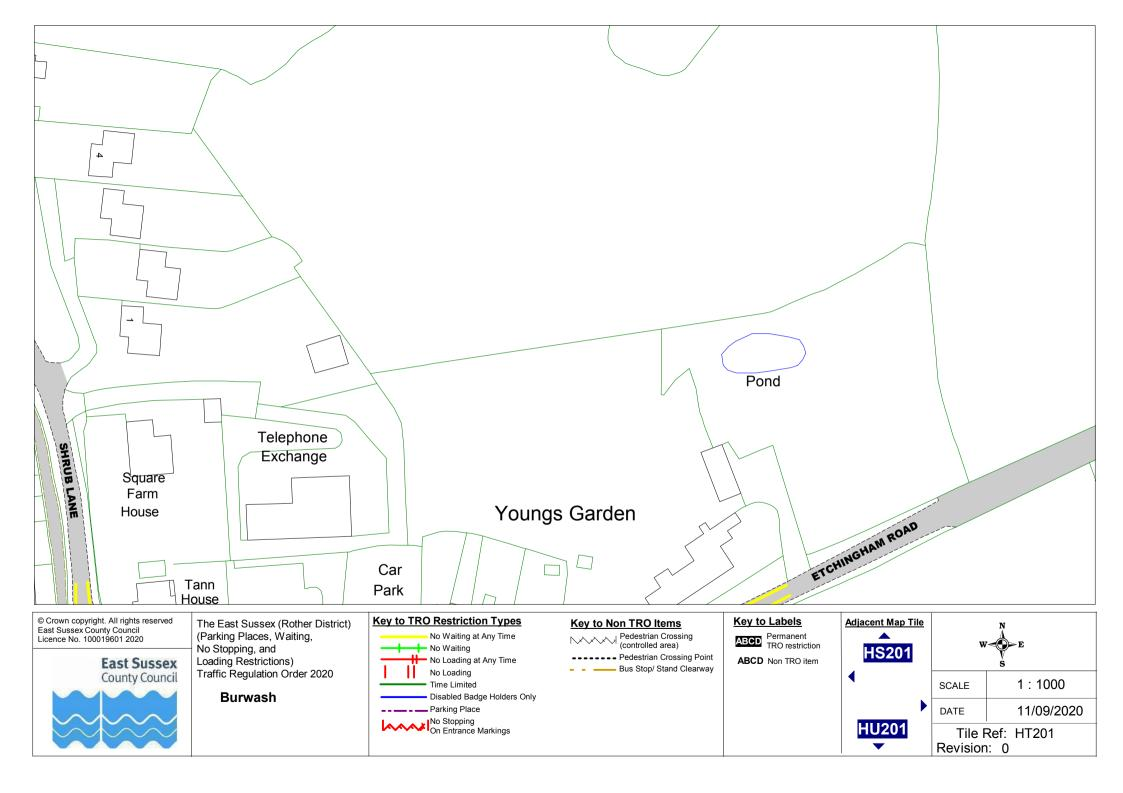
East Sussex County Council	The East Sussex (Rother District) (Parking Places, Waiting, No Stopping, and Loading Restrictions) Traffic Regulation Order 2020 Broad Oak Overview	Locations of Parking and Waiting Restrictions		W S E	
		LR000 Tile Ref		SCALE	1:10000
			© Crown copyright. All rights reserved East Sussex County Council Licence No. 100019601 2020	DATE	11/09/2020
				Tile Ref: Overview	Revision: 0

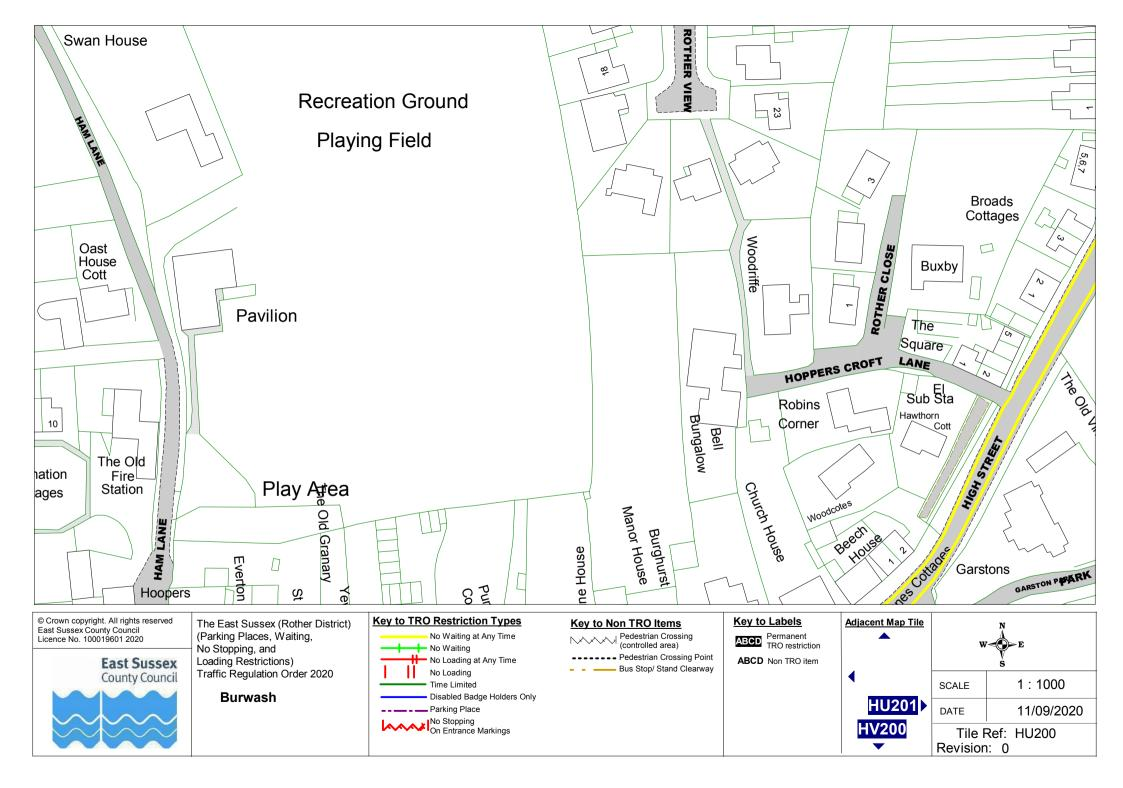


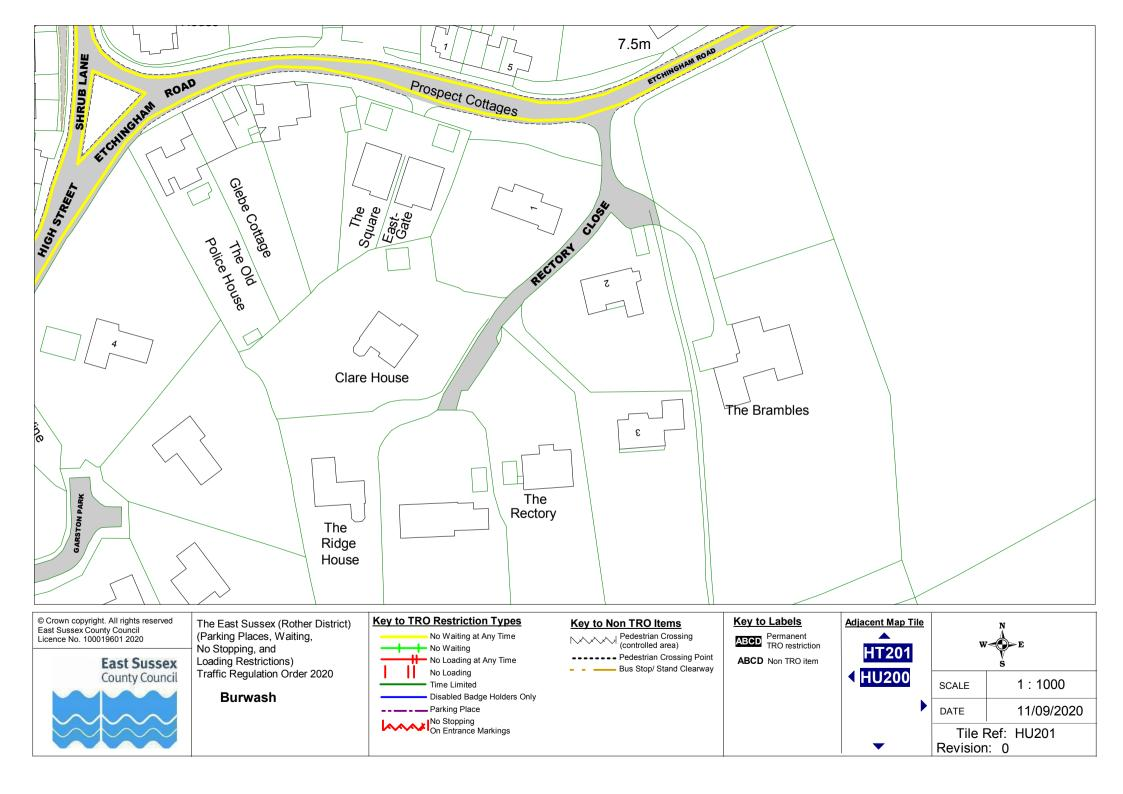


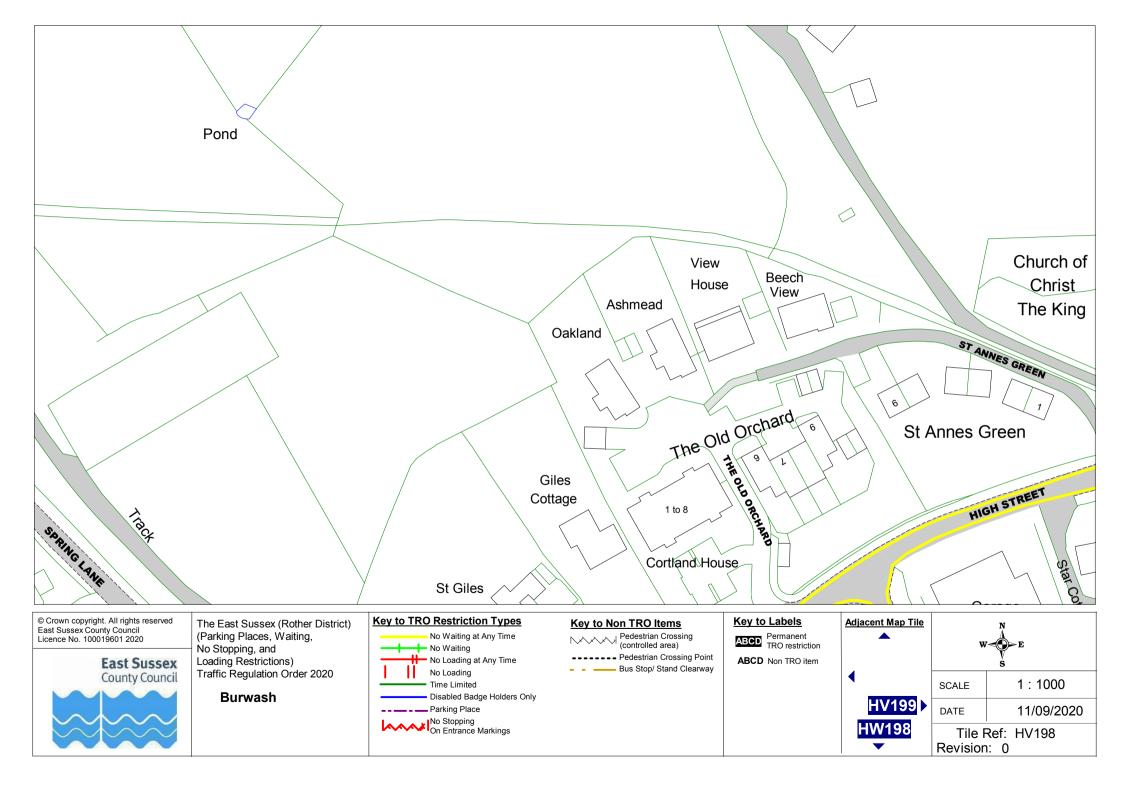
East Sussex County Council	The East Sussex (Rother District) (Parking Places, Waiting, No Stopping, and Loading Restrictions) Traffic Regulation Order 2020 Burwash	Locations of Parking and Waiting Restrictions			
		LR000 Tile Ref		SCALE	1:10000
				DATE	11/09/2020
	Overview		© Crown copyright. All rights reserved East Sussex County Council Licence No. 100019601 2020	Tile Ref: Overview Revision: 0	

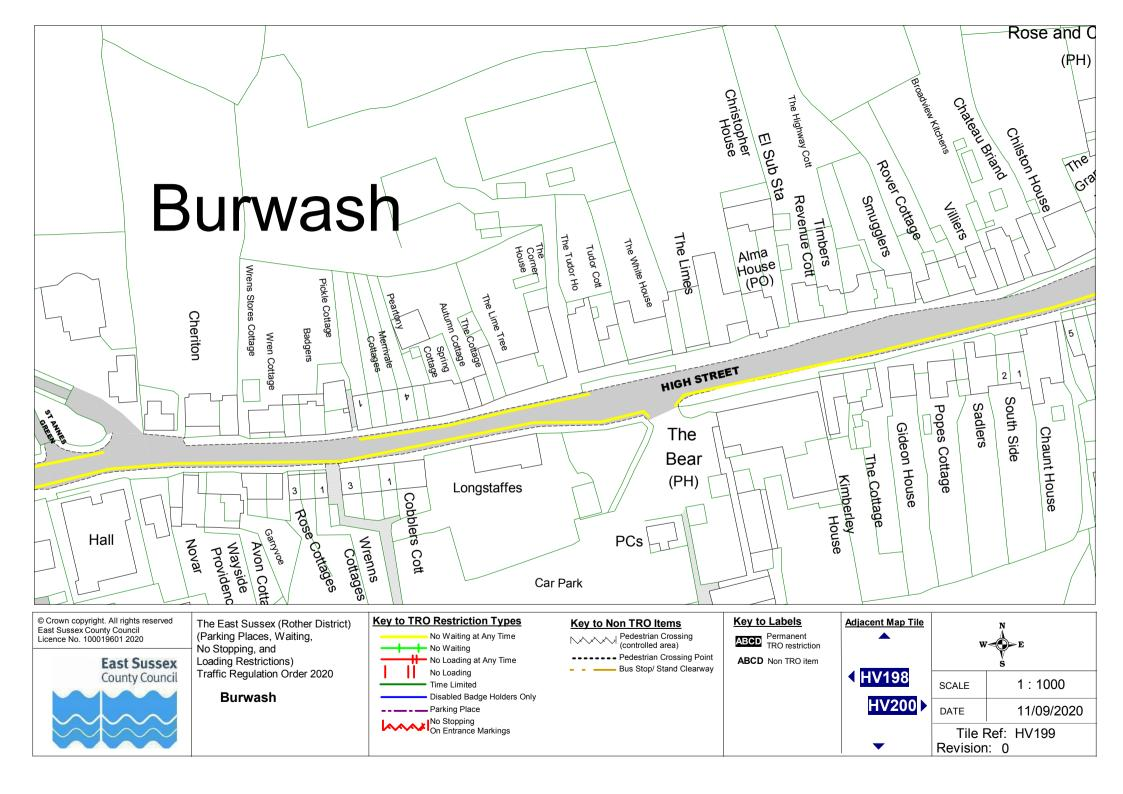


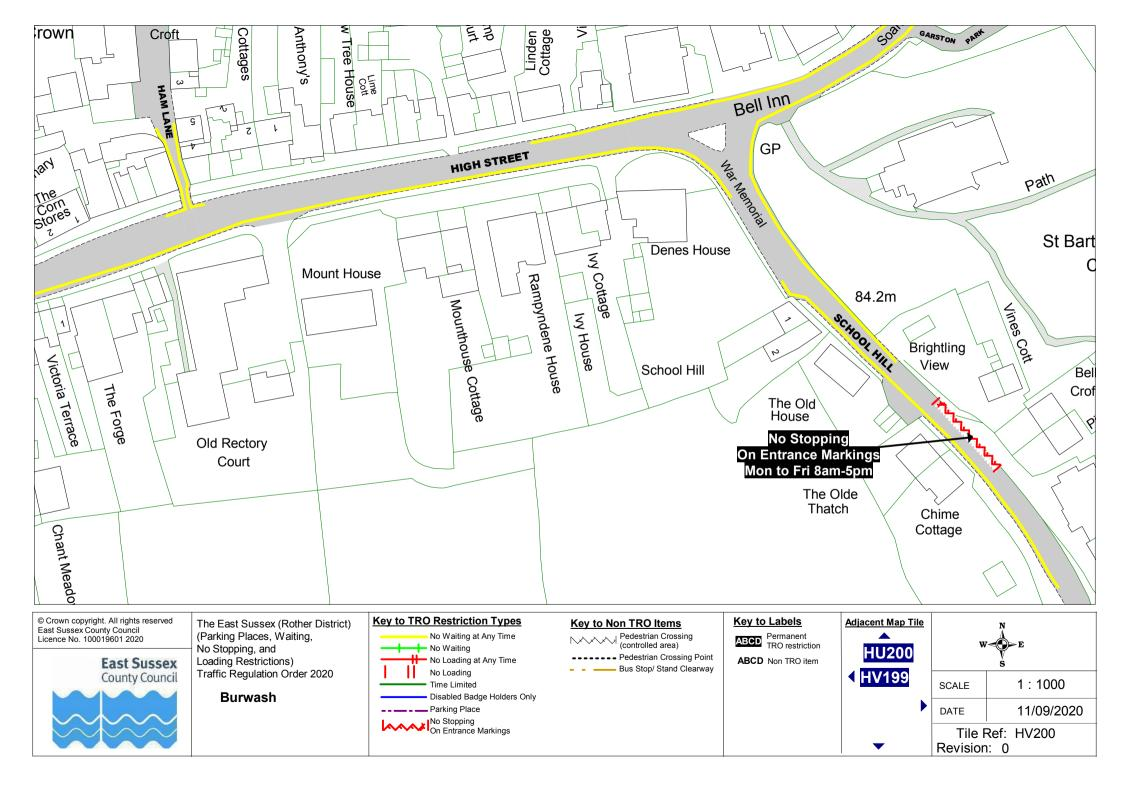


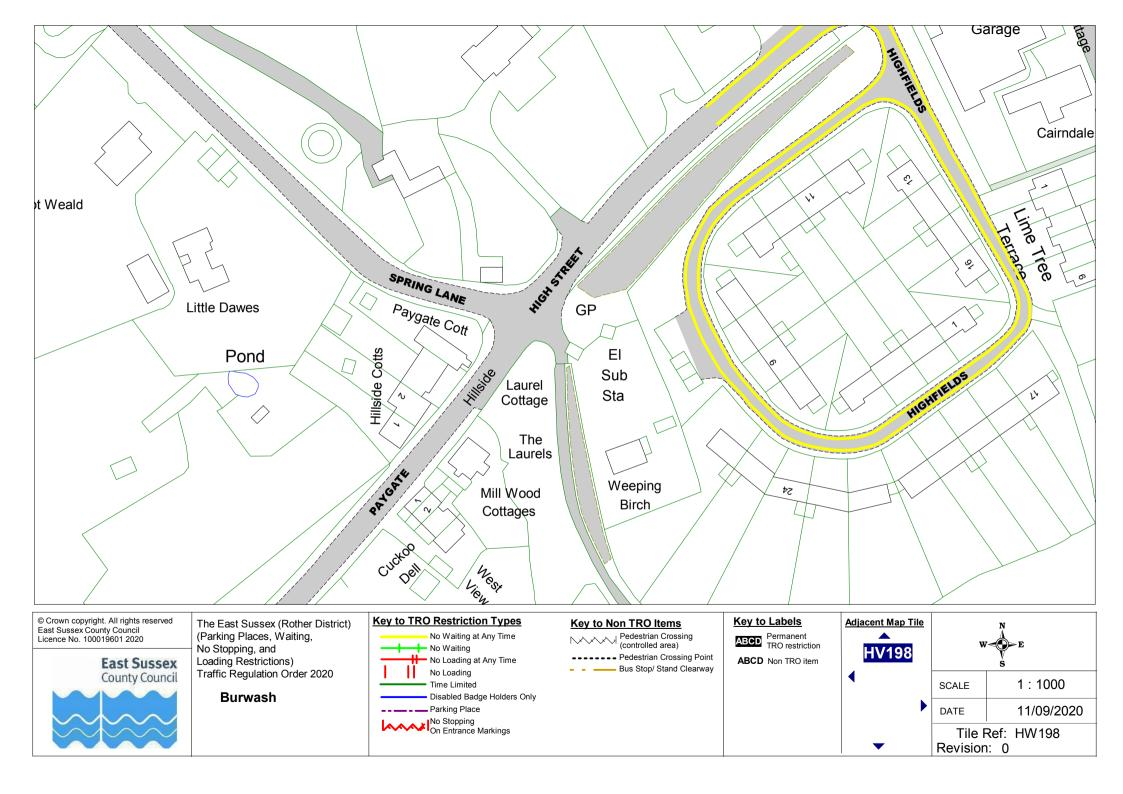


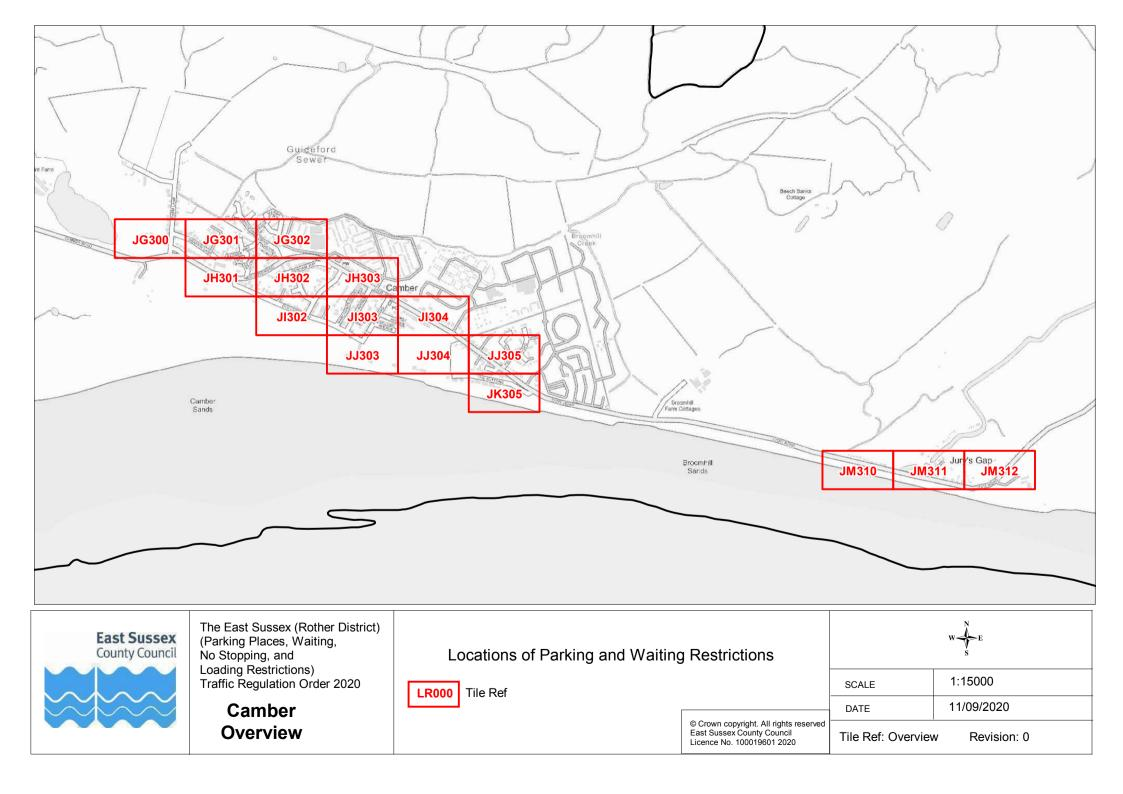


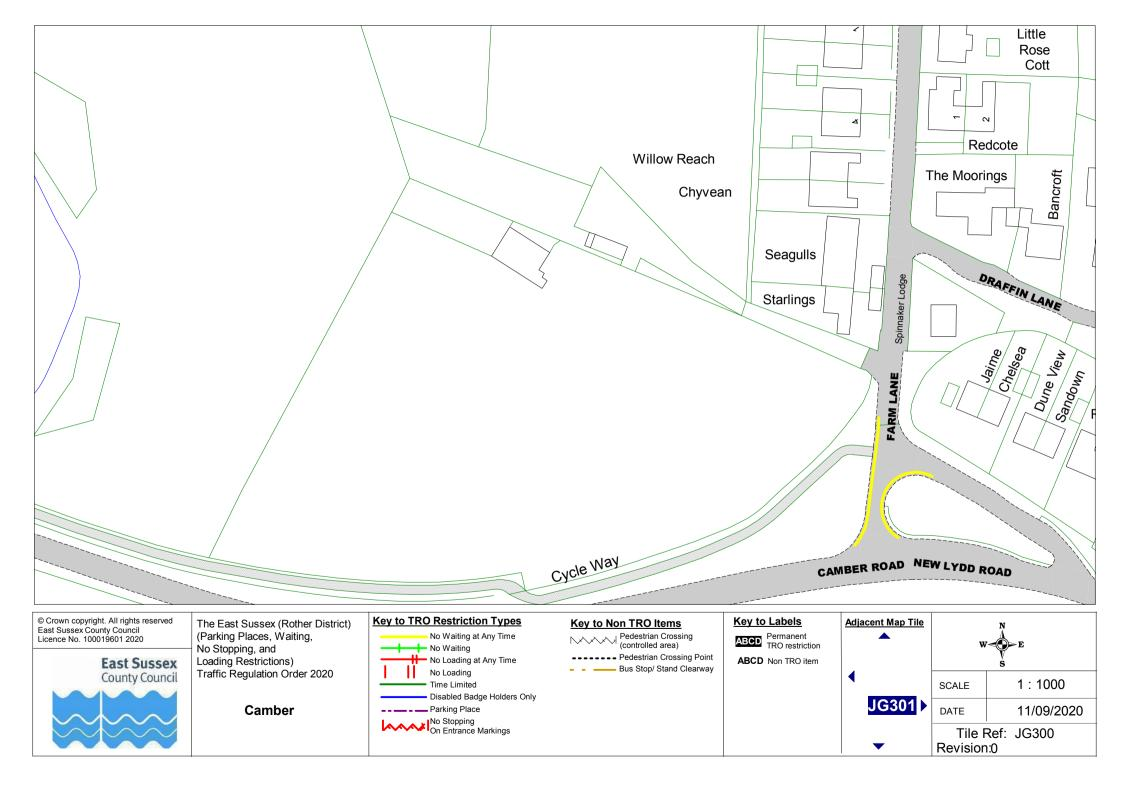


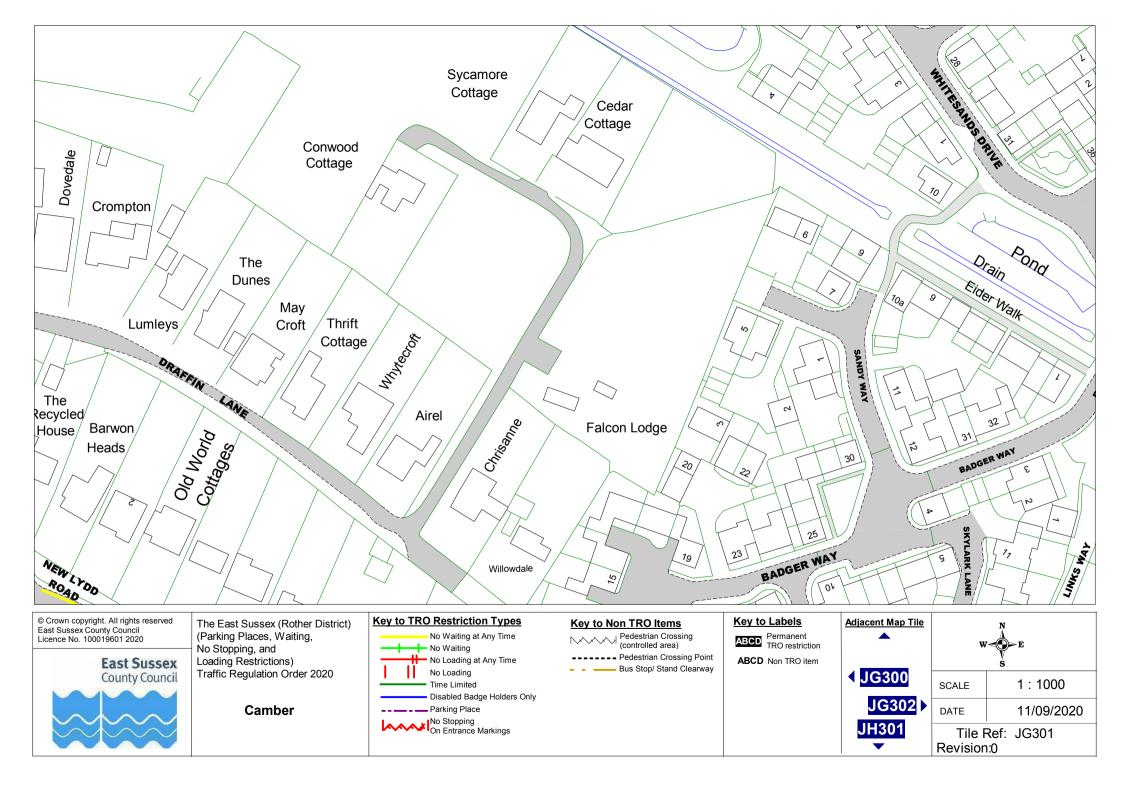


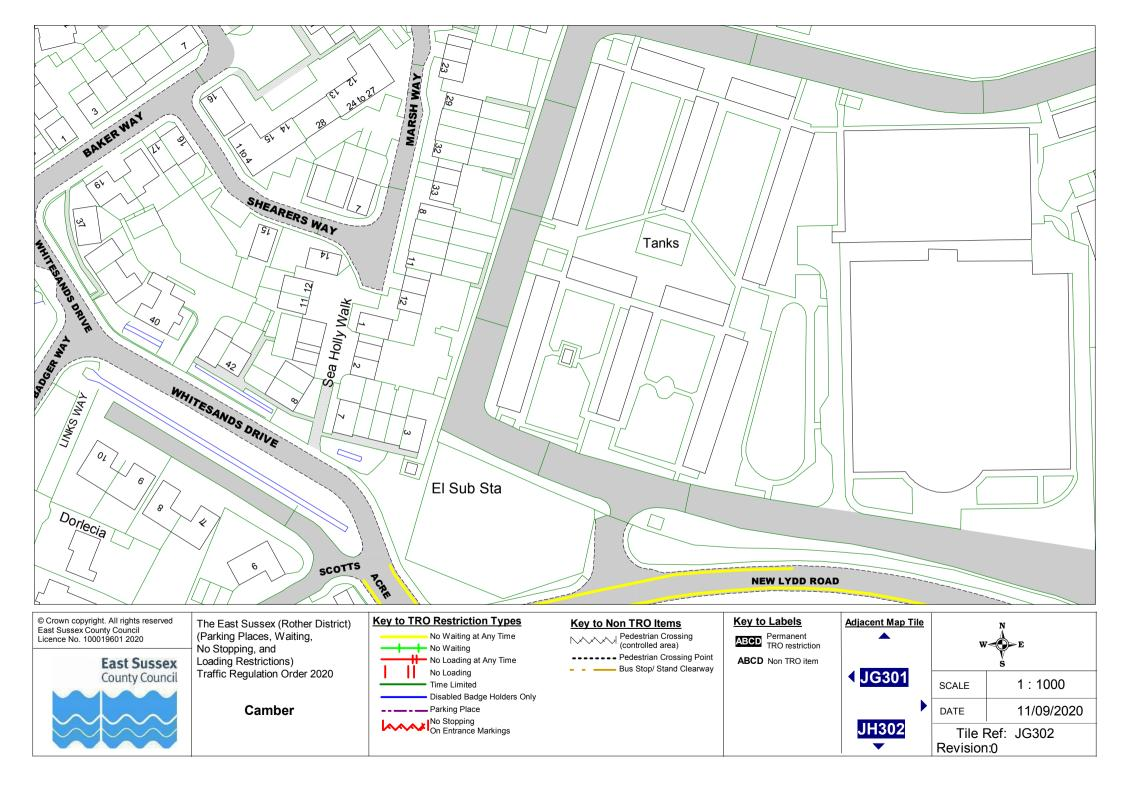


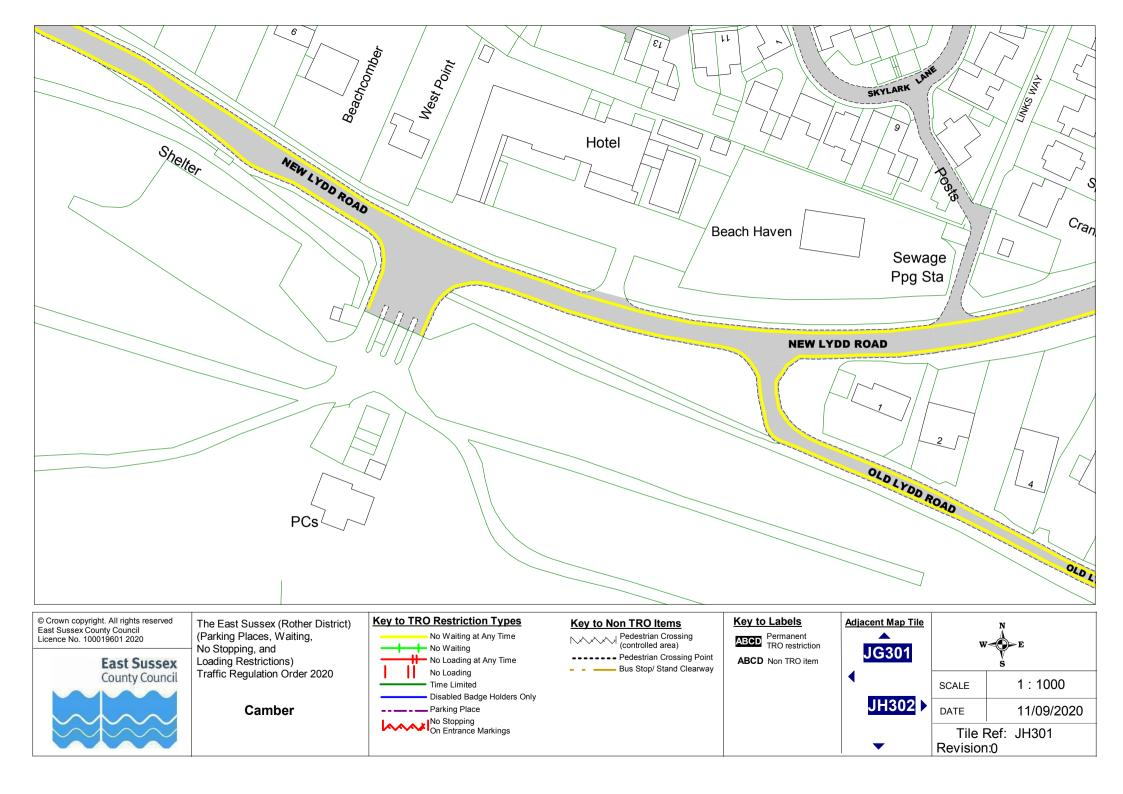


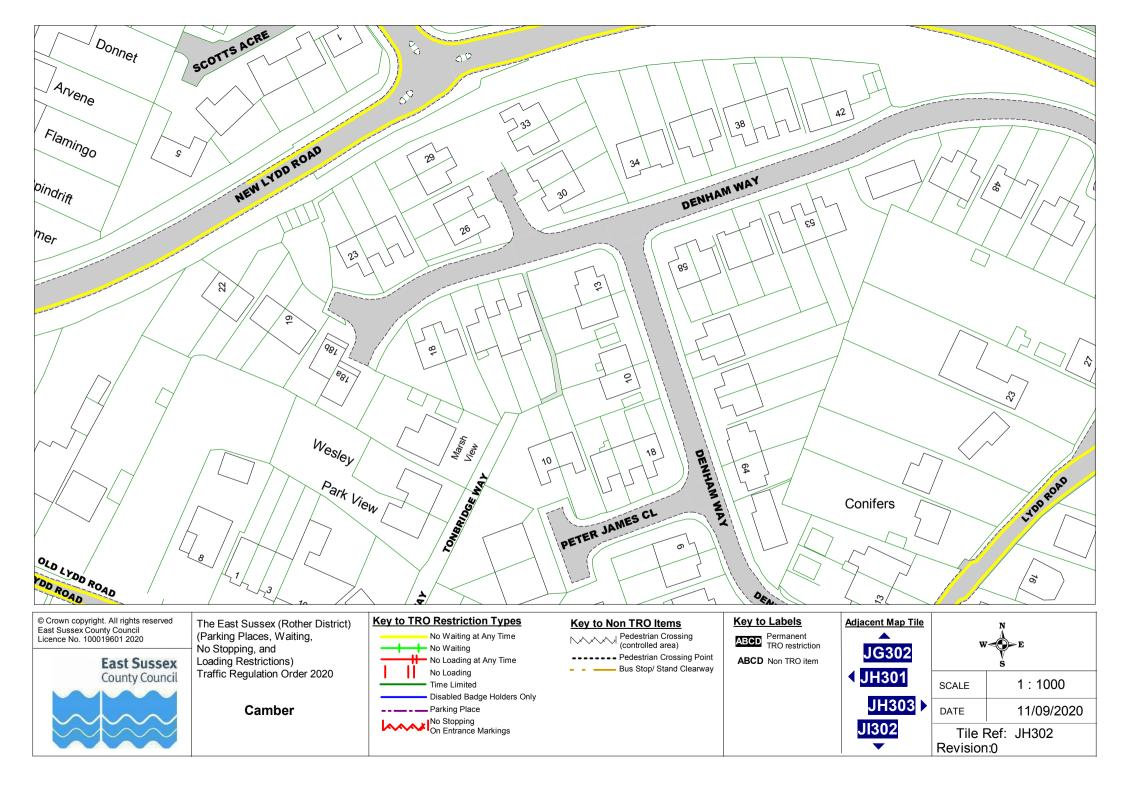


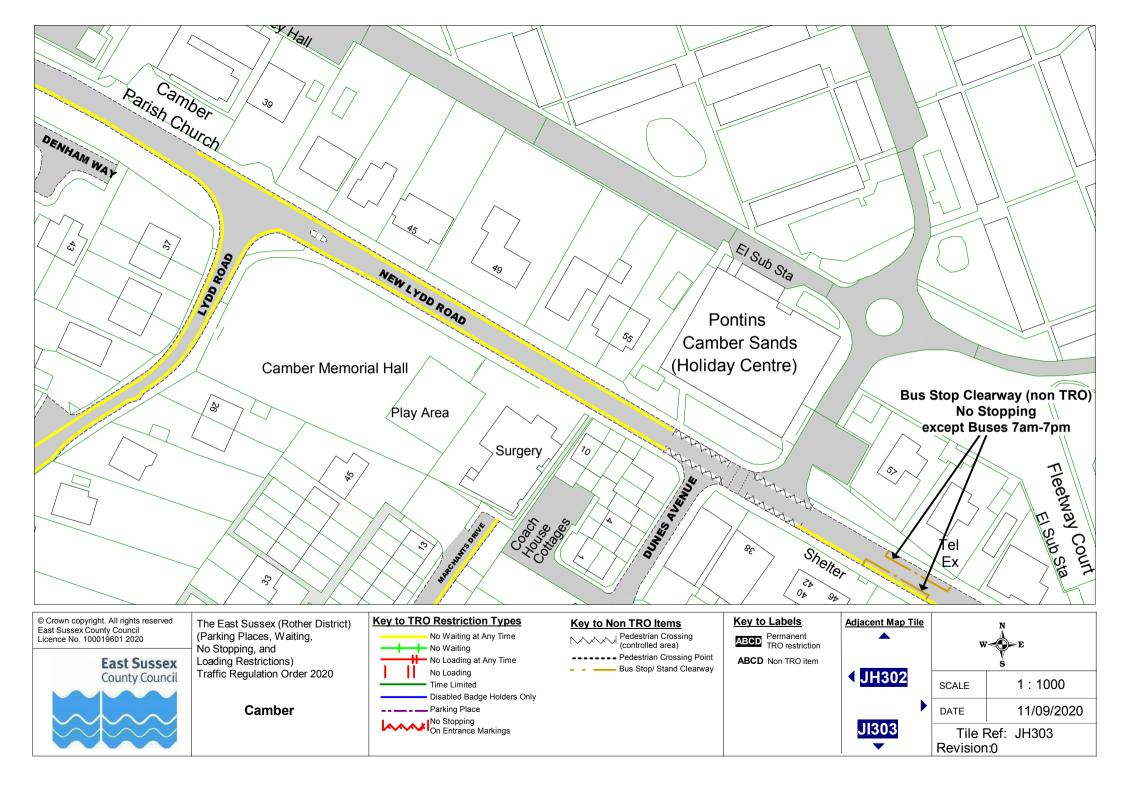


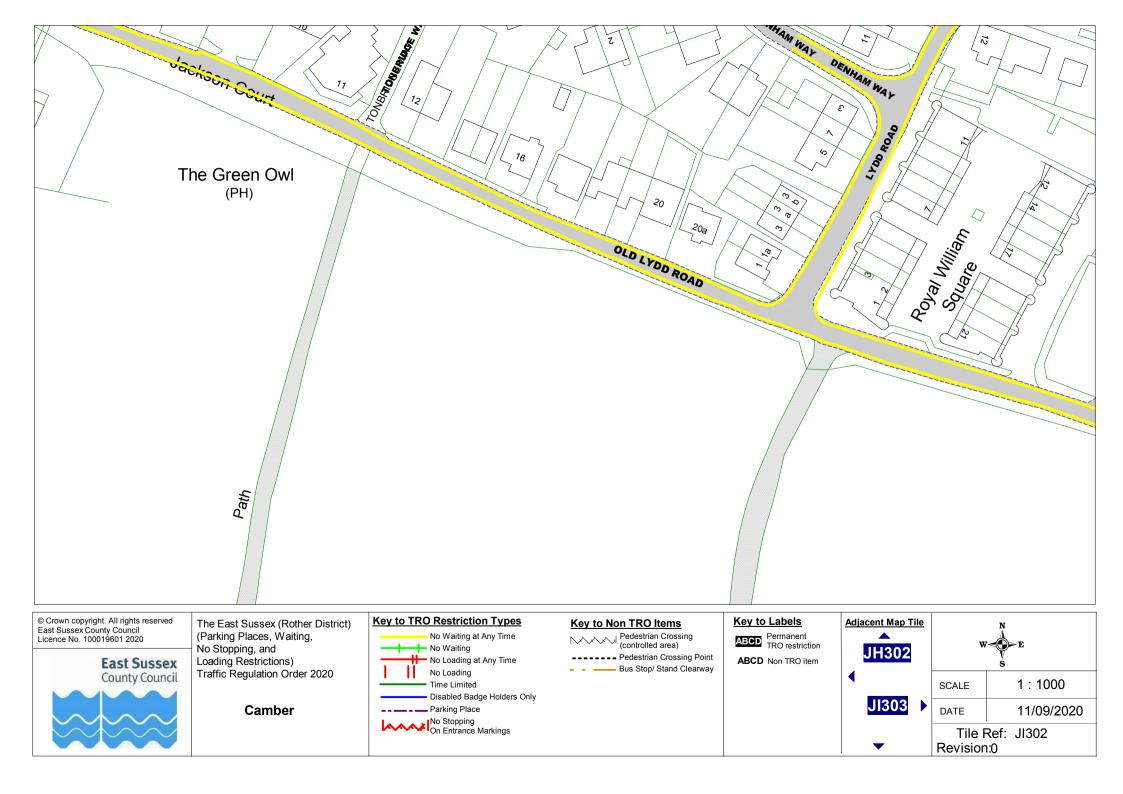


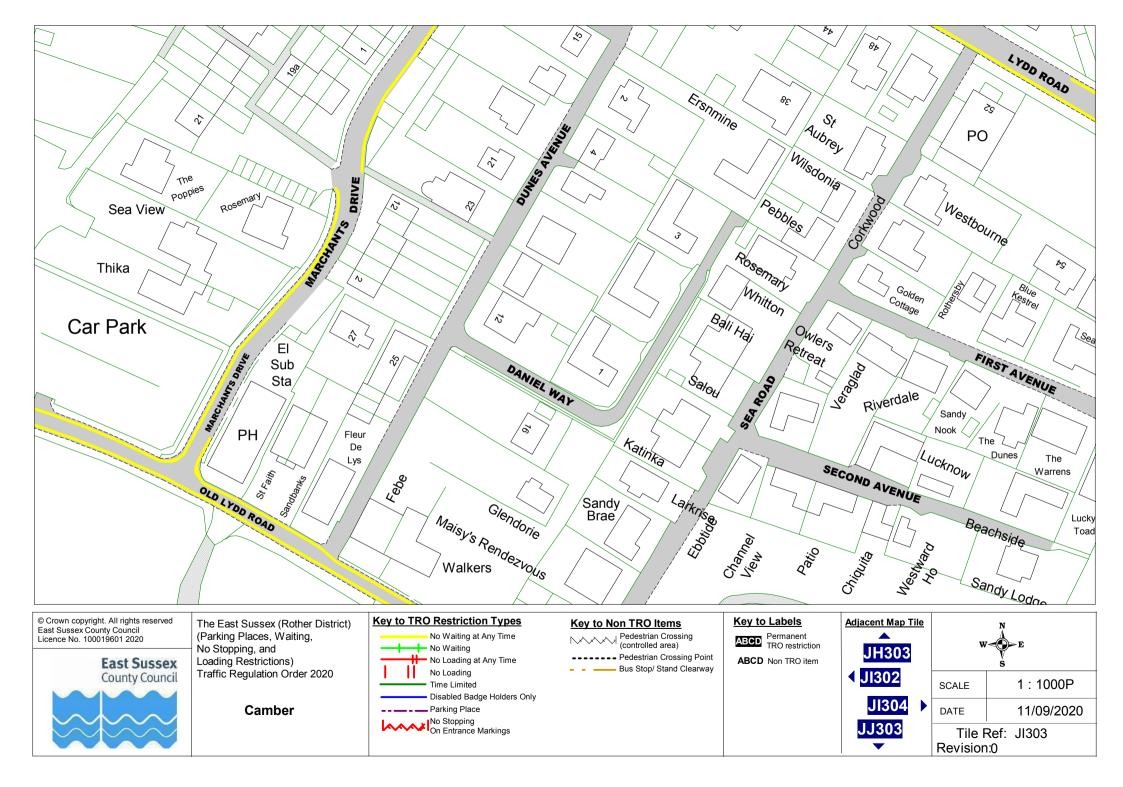


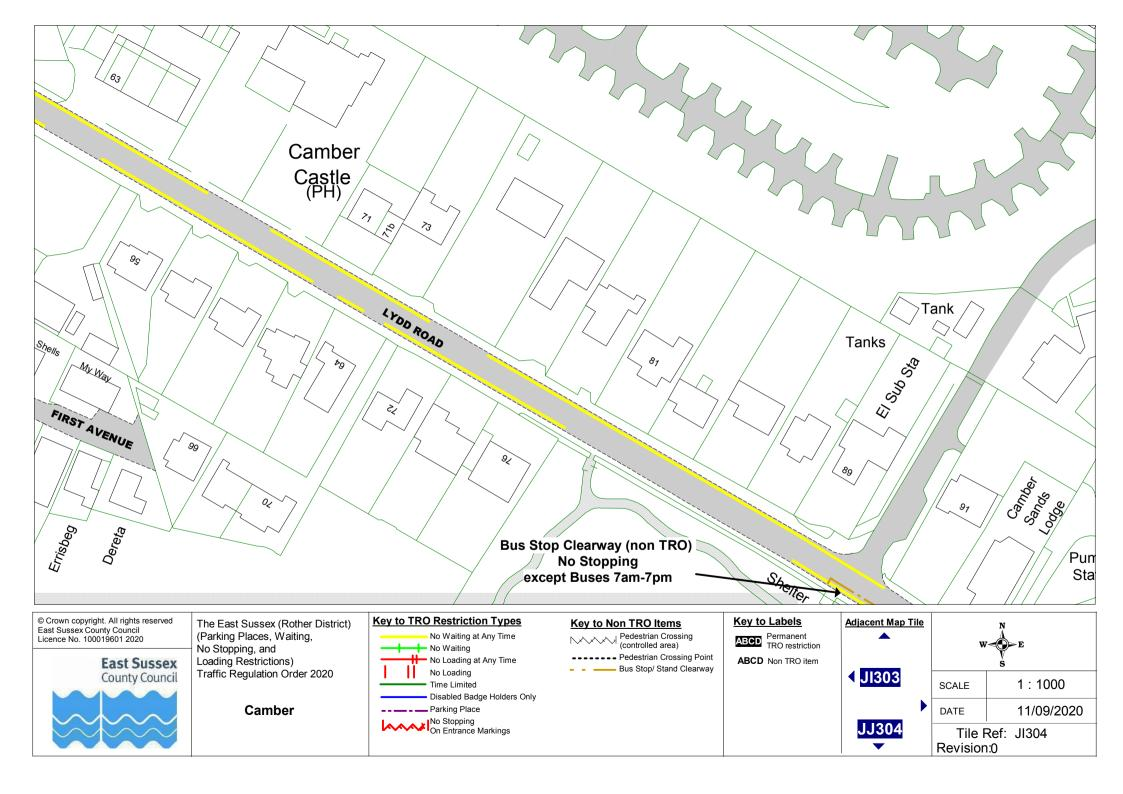


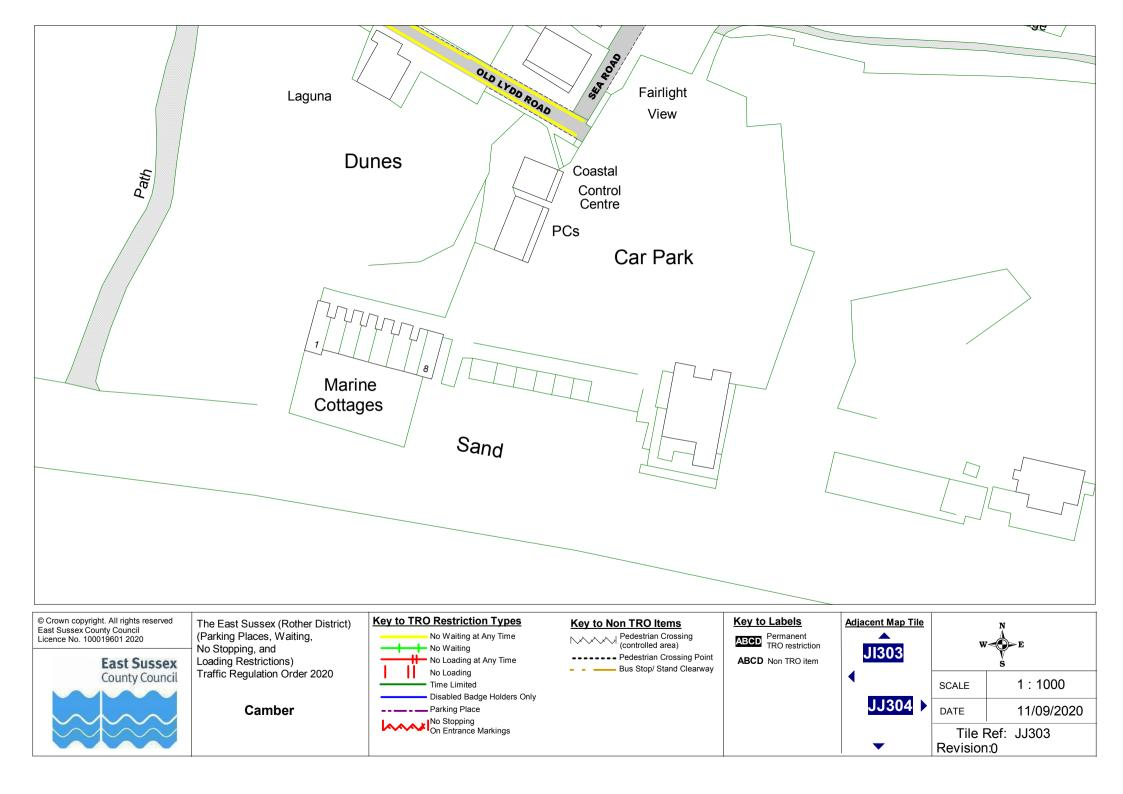


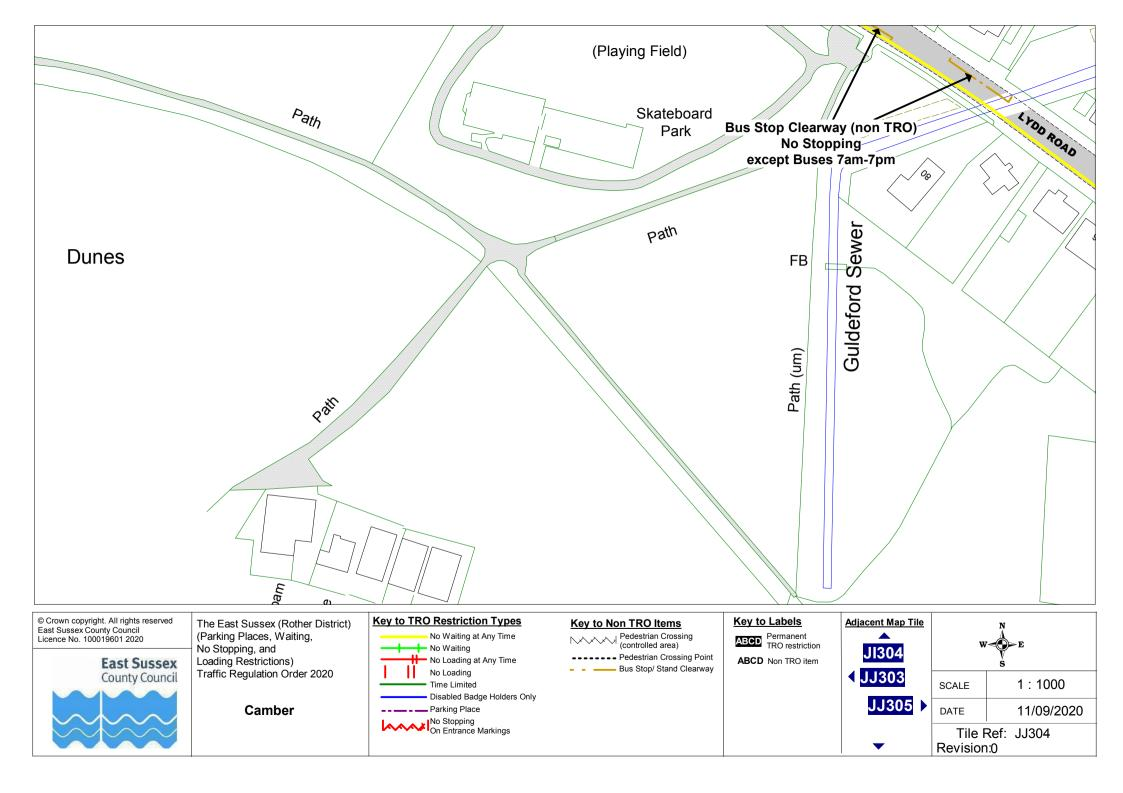


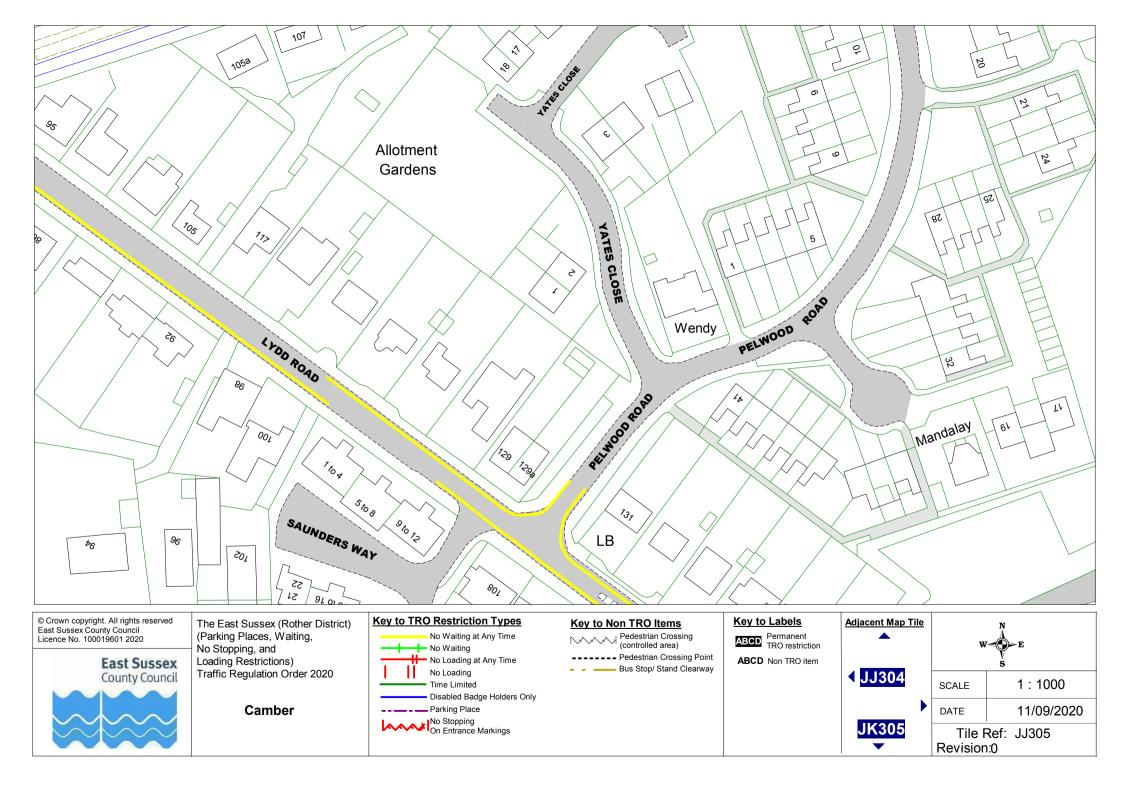


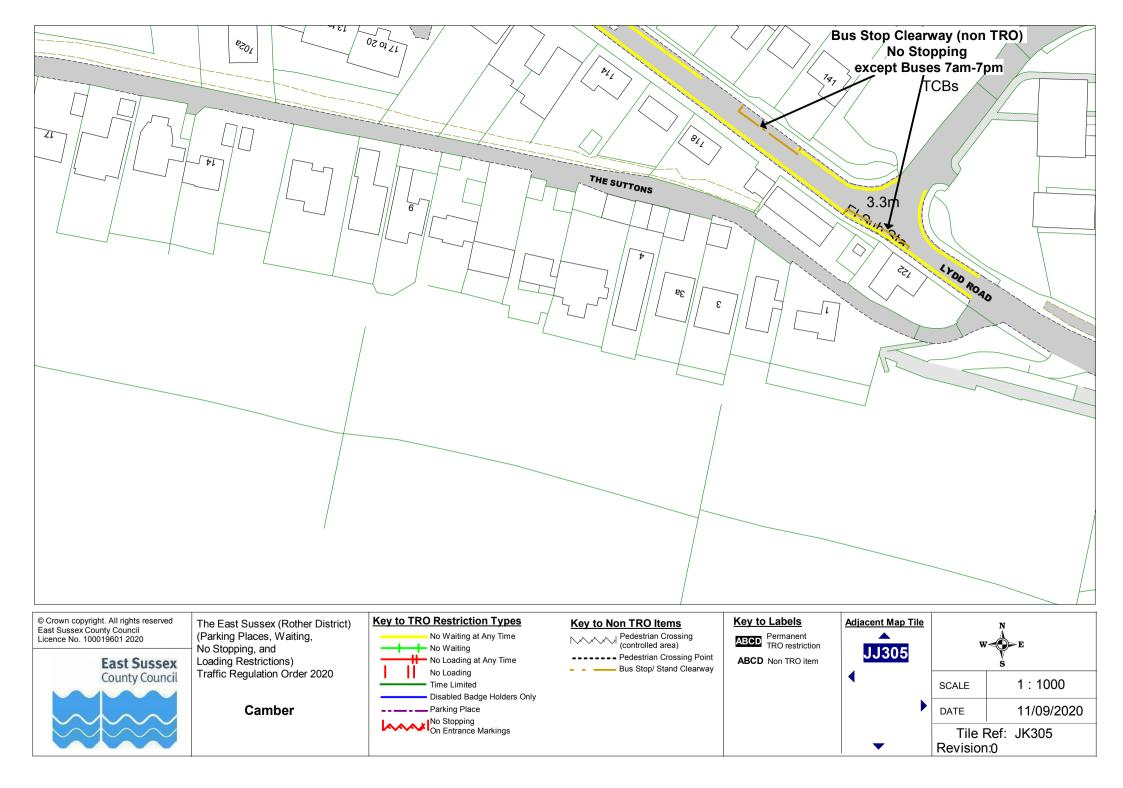


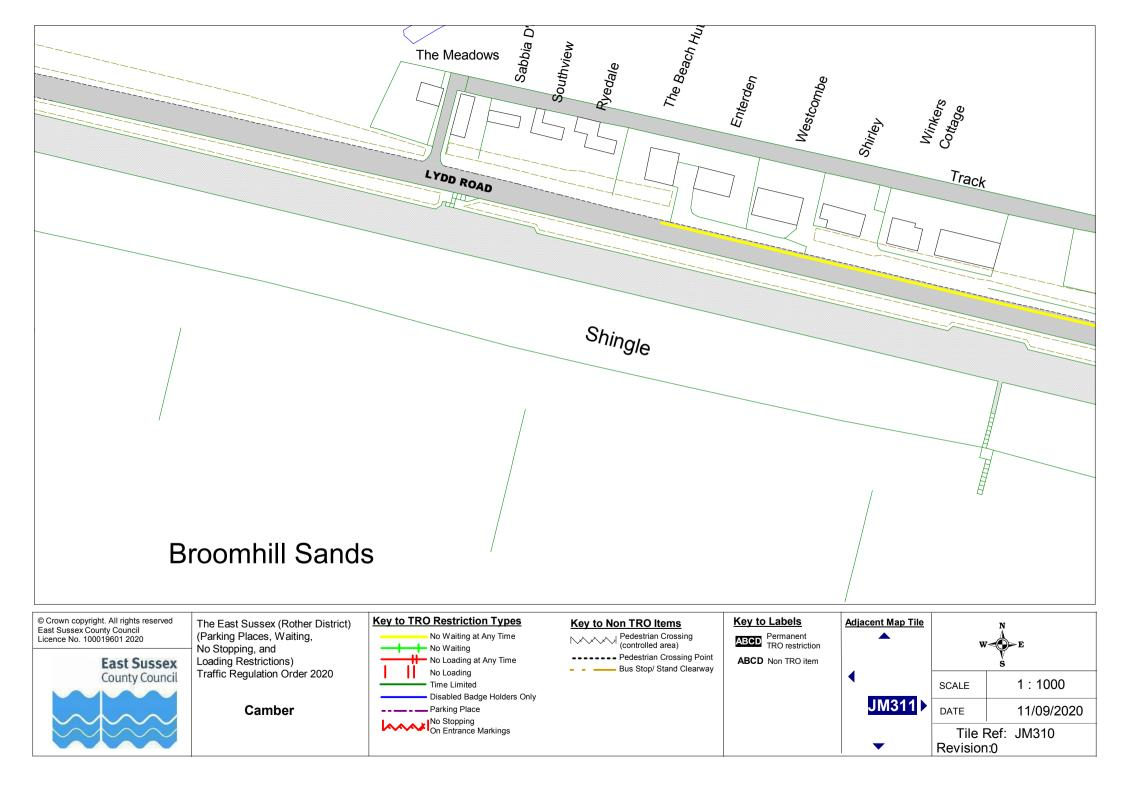


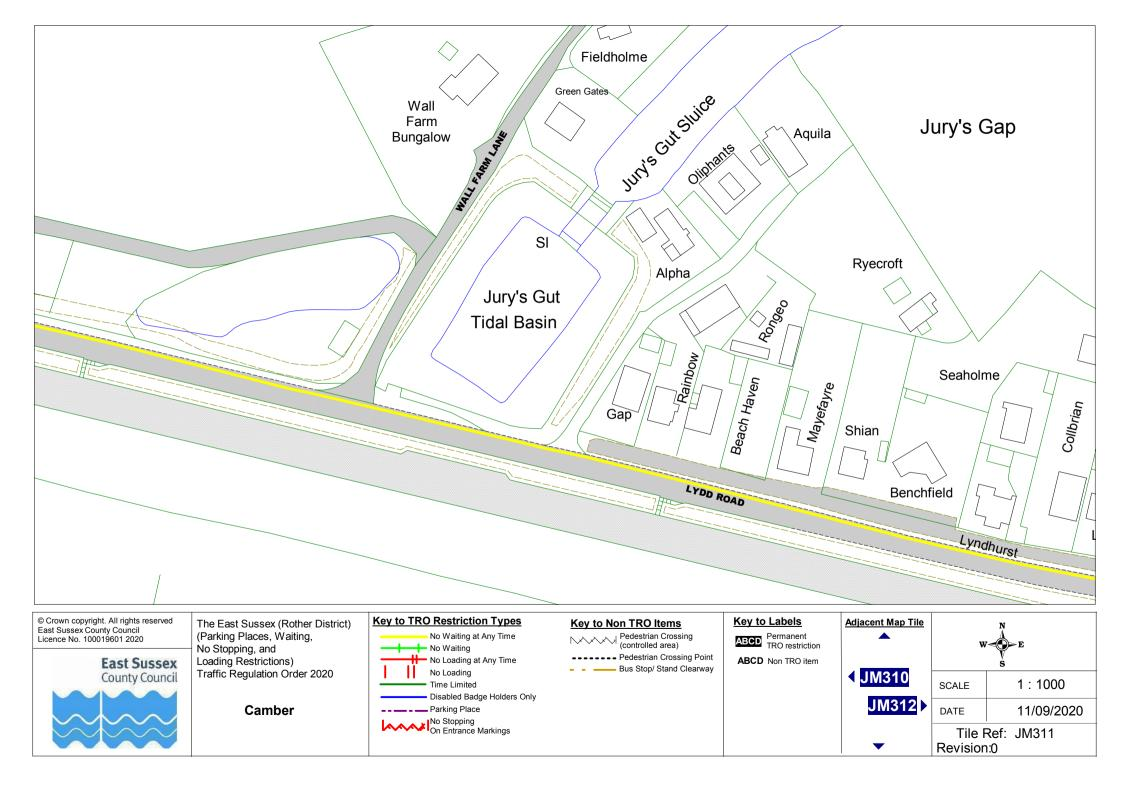


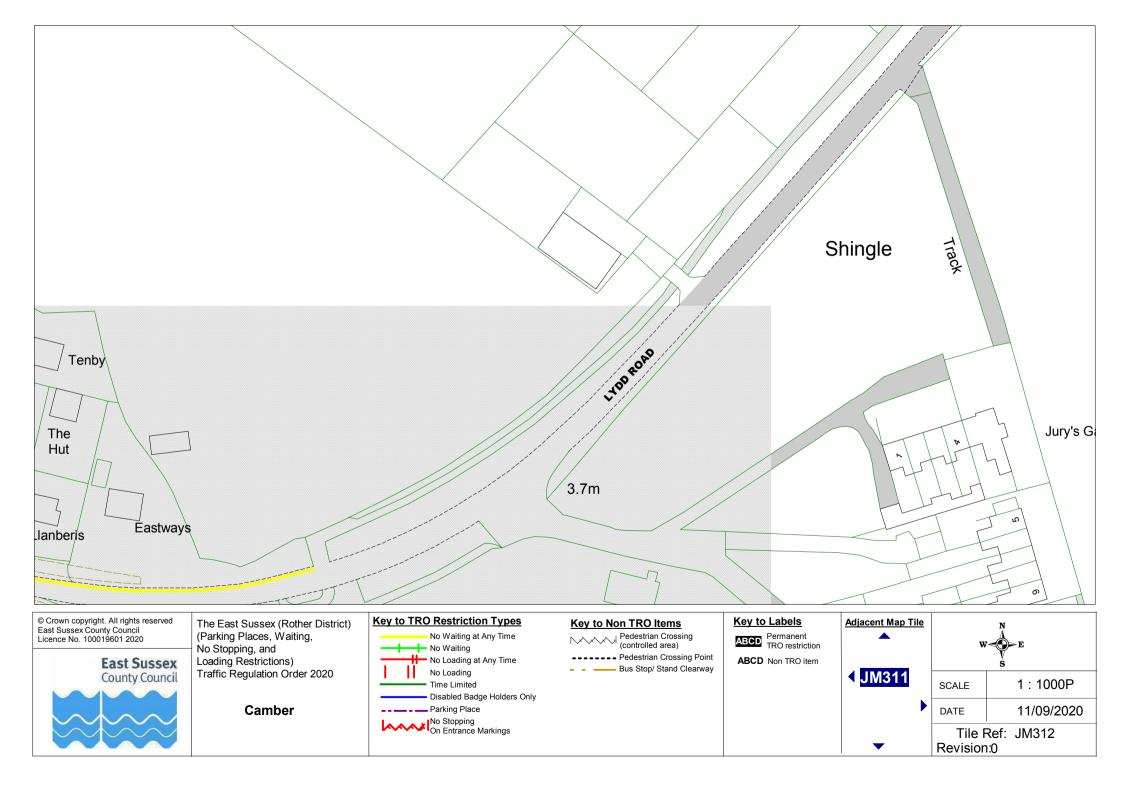


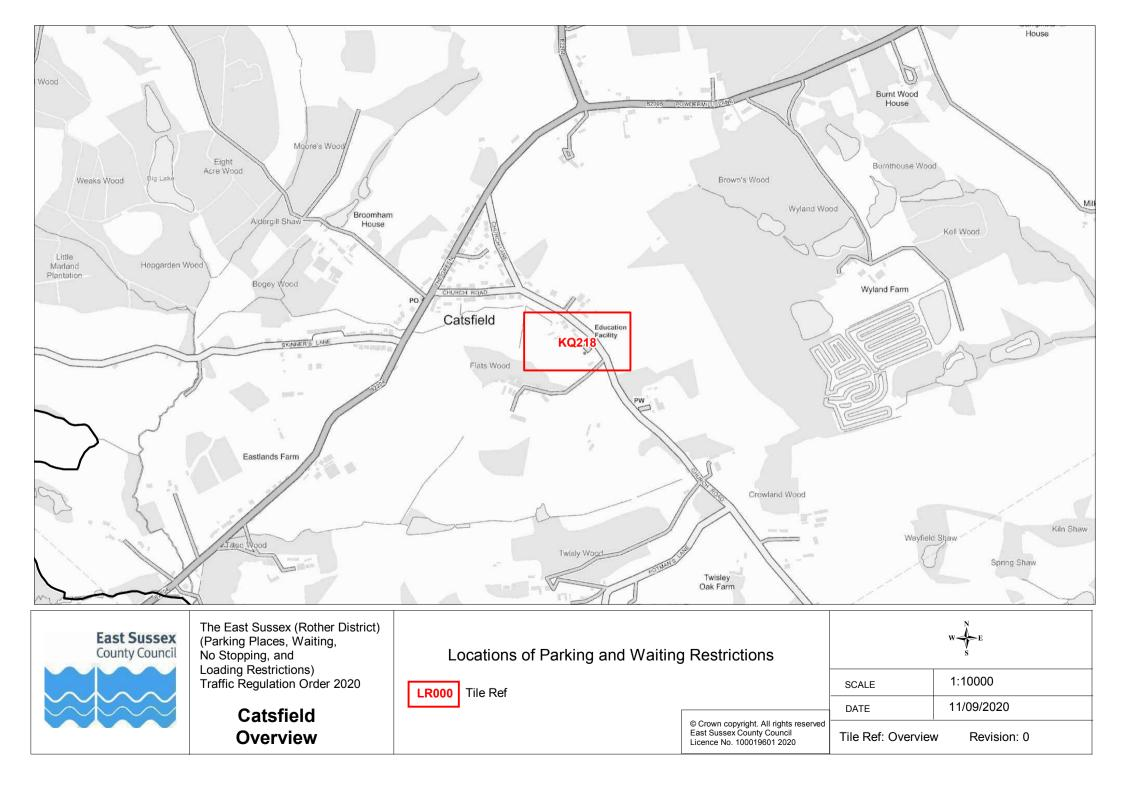


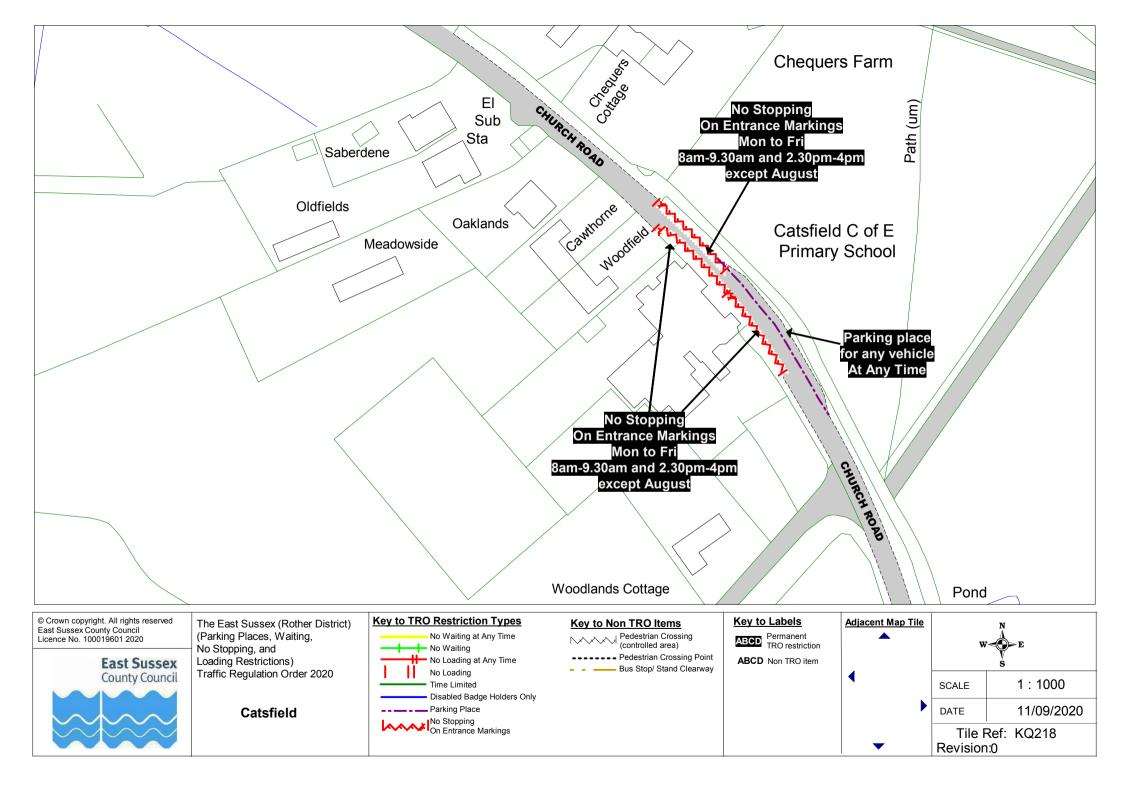














LR000 Tile Ref

SCALE

DATE

Tile Ref: Overview

© Crown copyright. All rights reserved East Sussex County Council

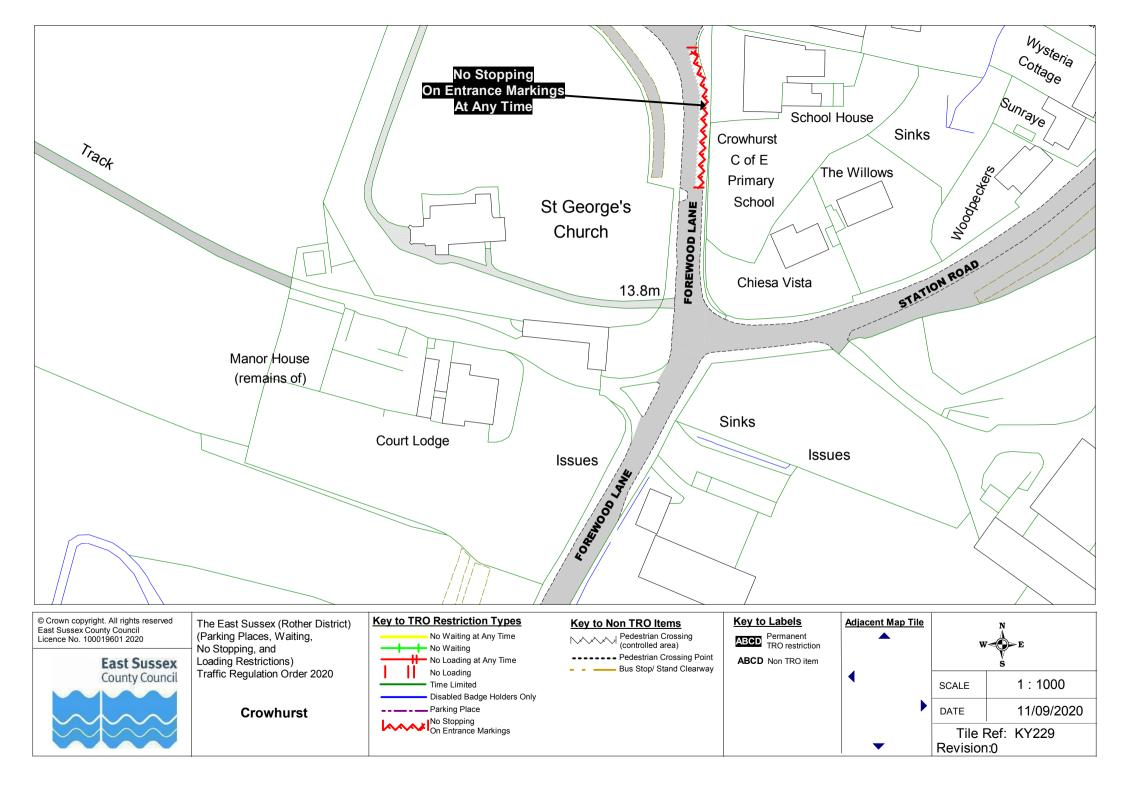
Licence No. 100019601 2020

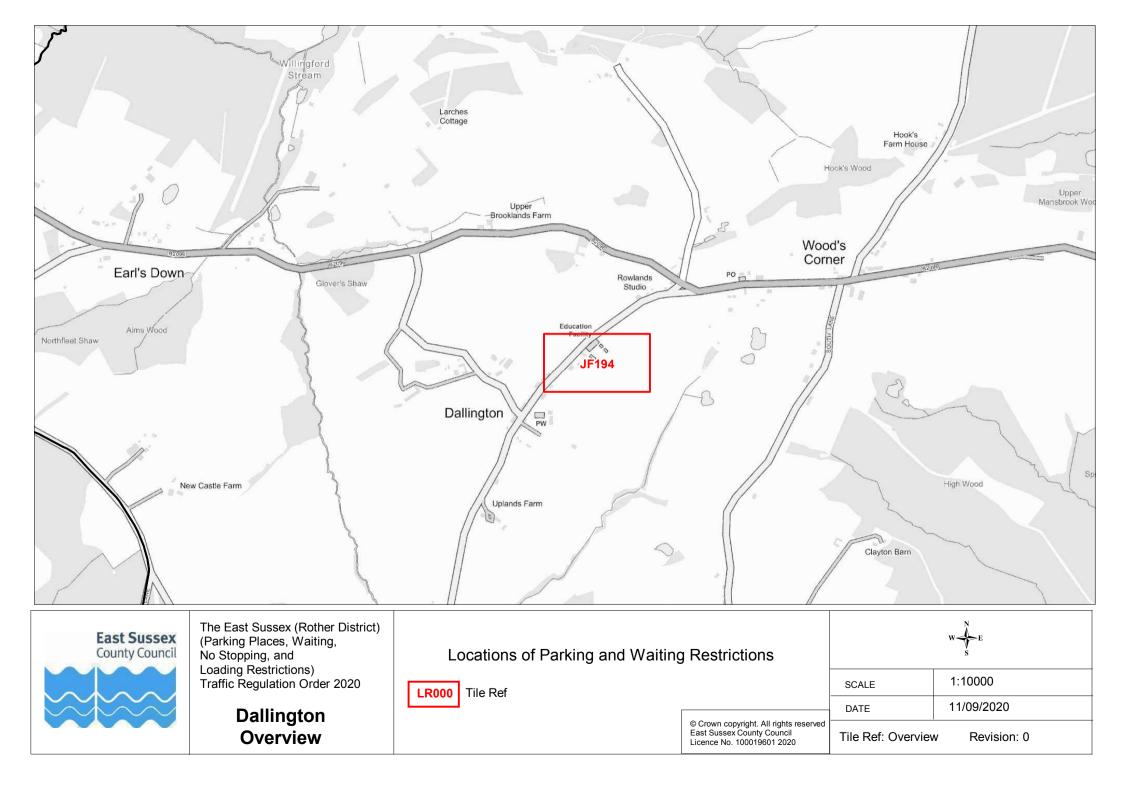
11/09/2020

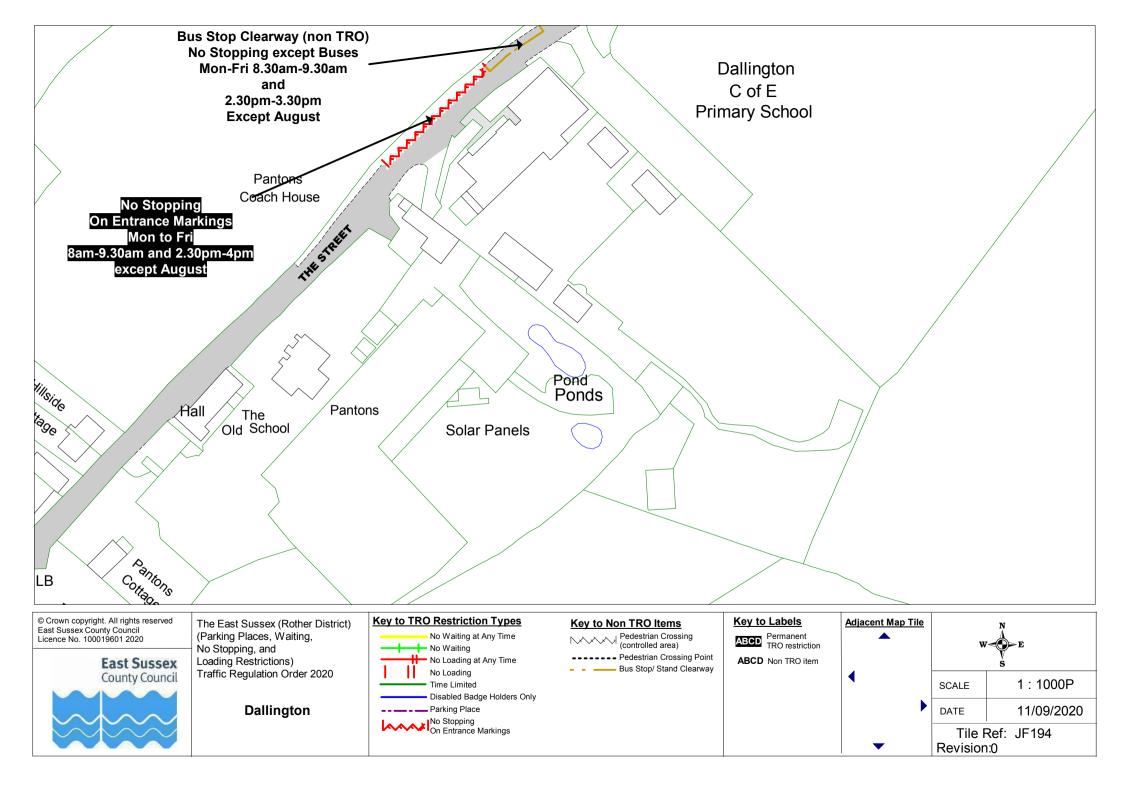
Revision: 0

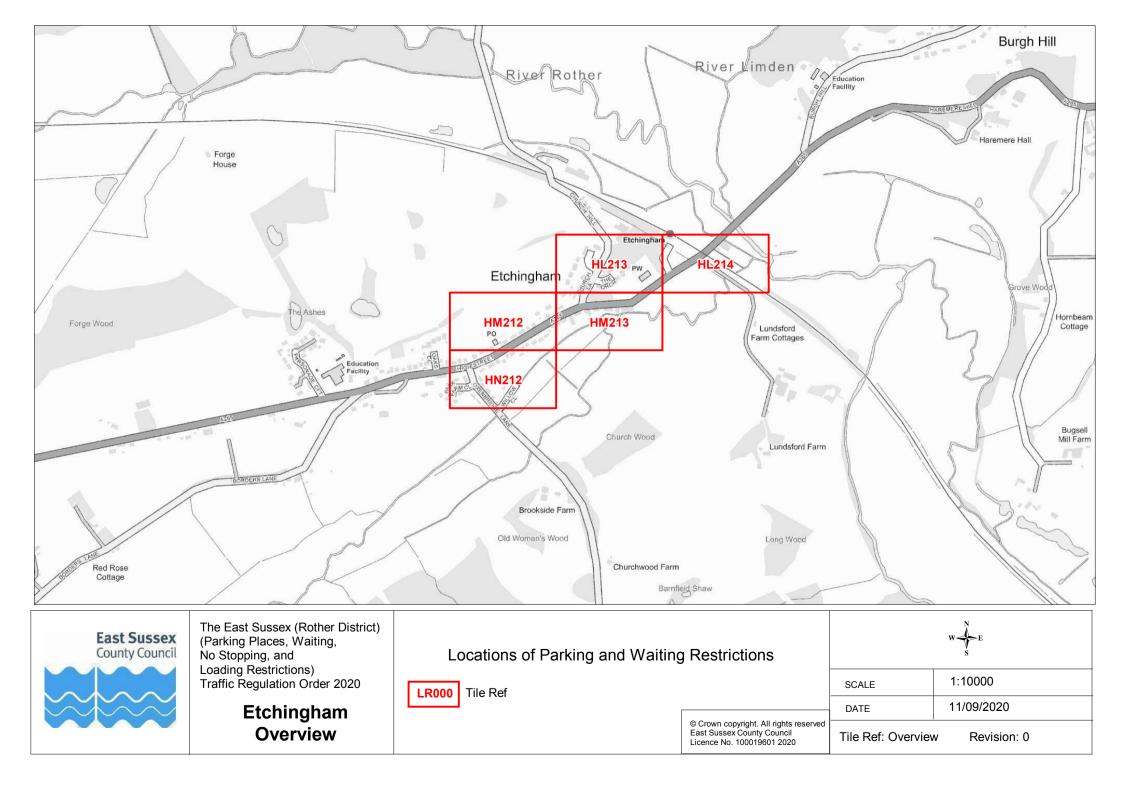
Loading Restrictions) Traffic Regulation Order 2020

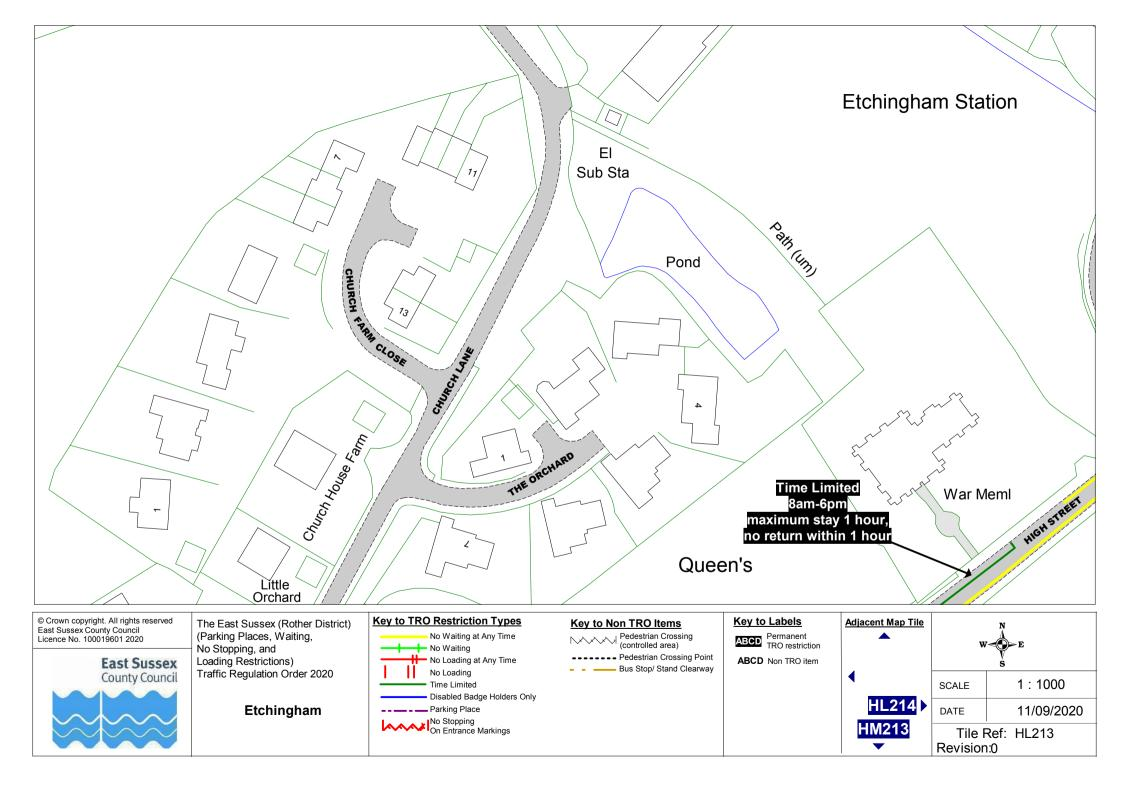
Crowhurst **Overview**

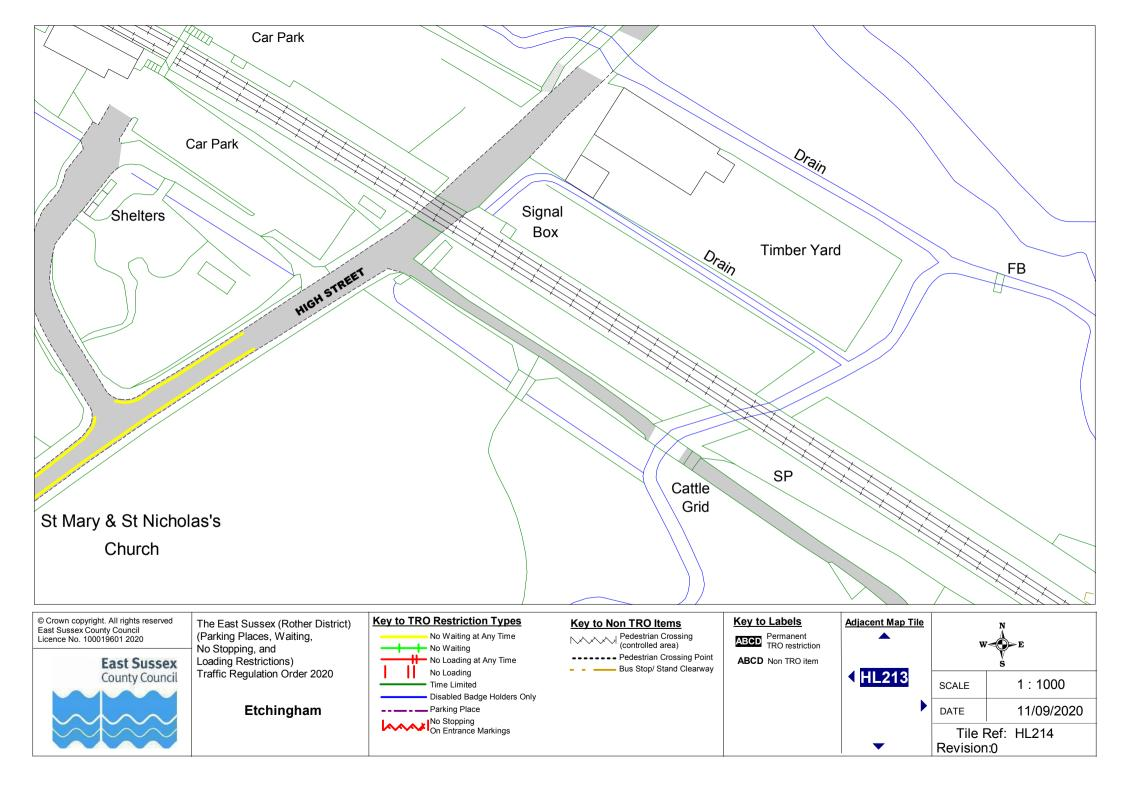


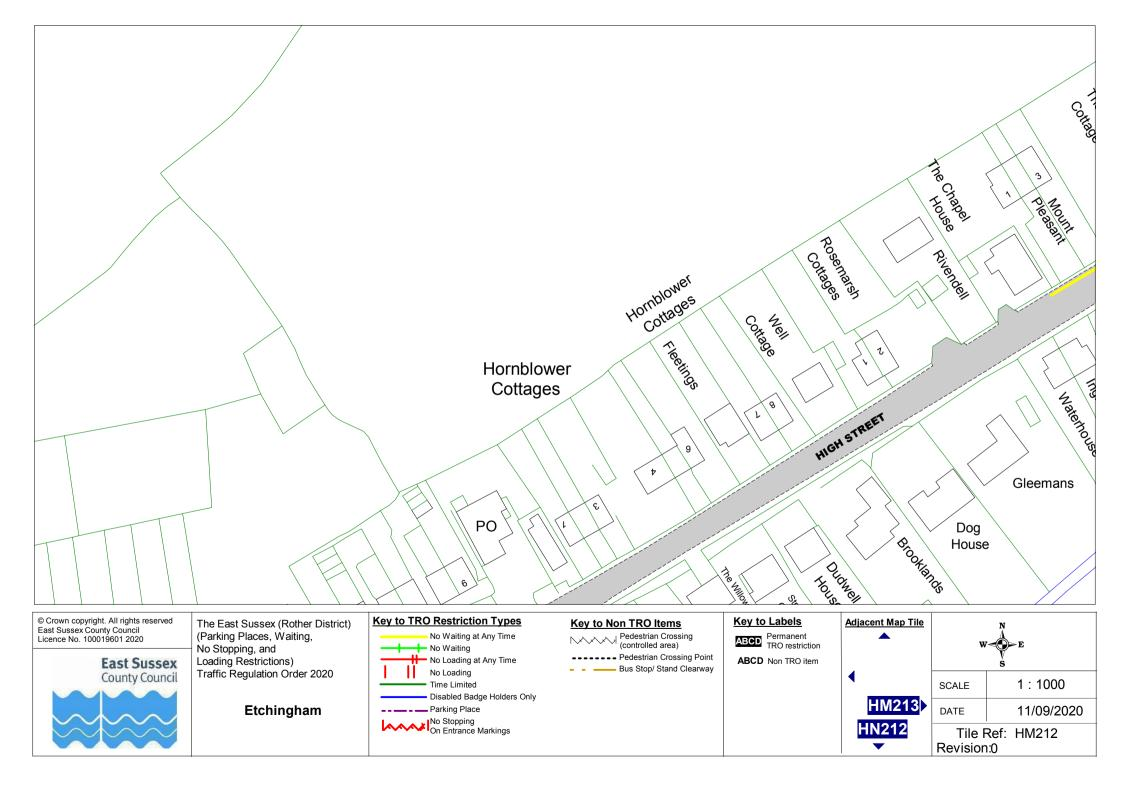


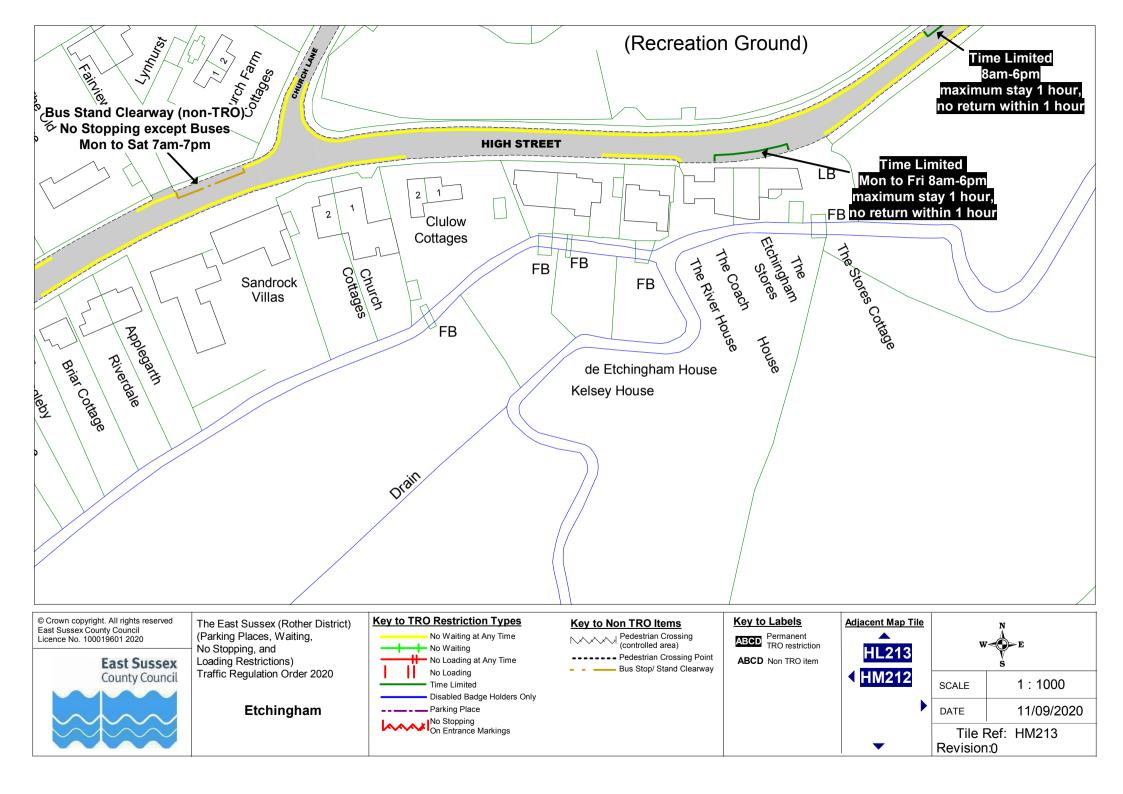


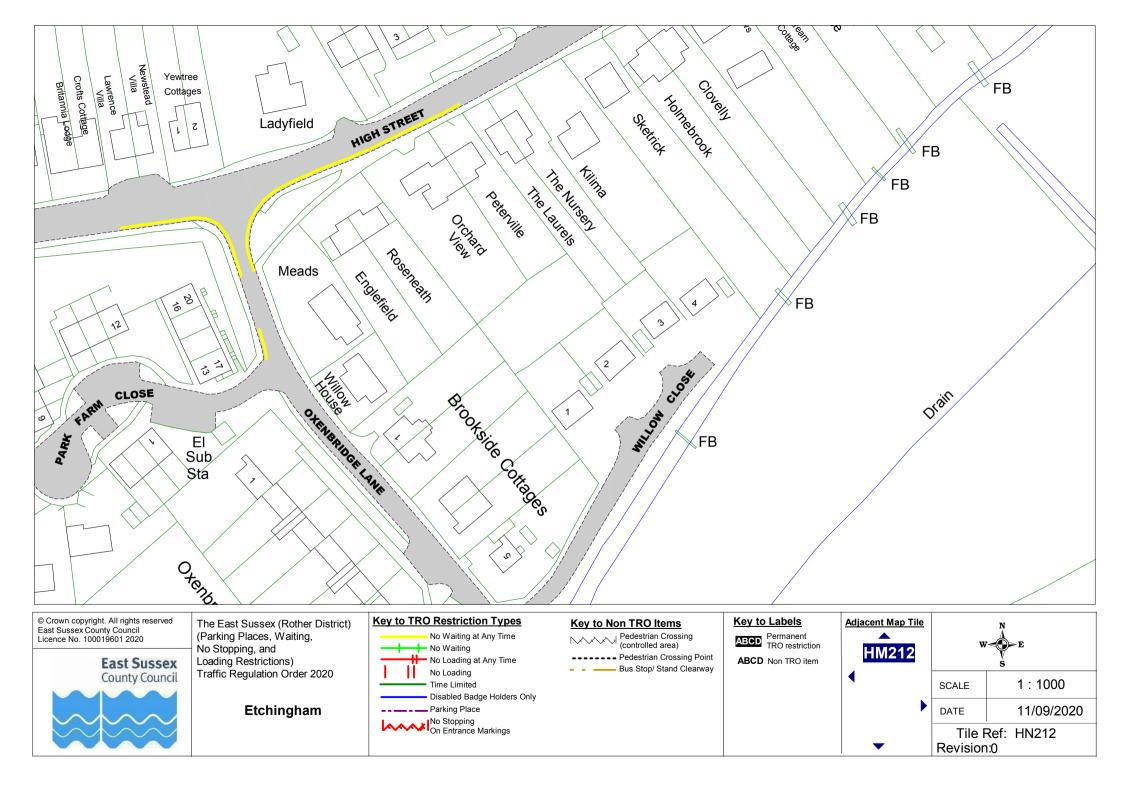


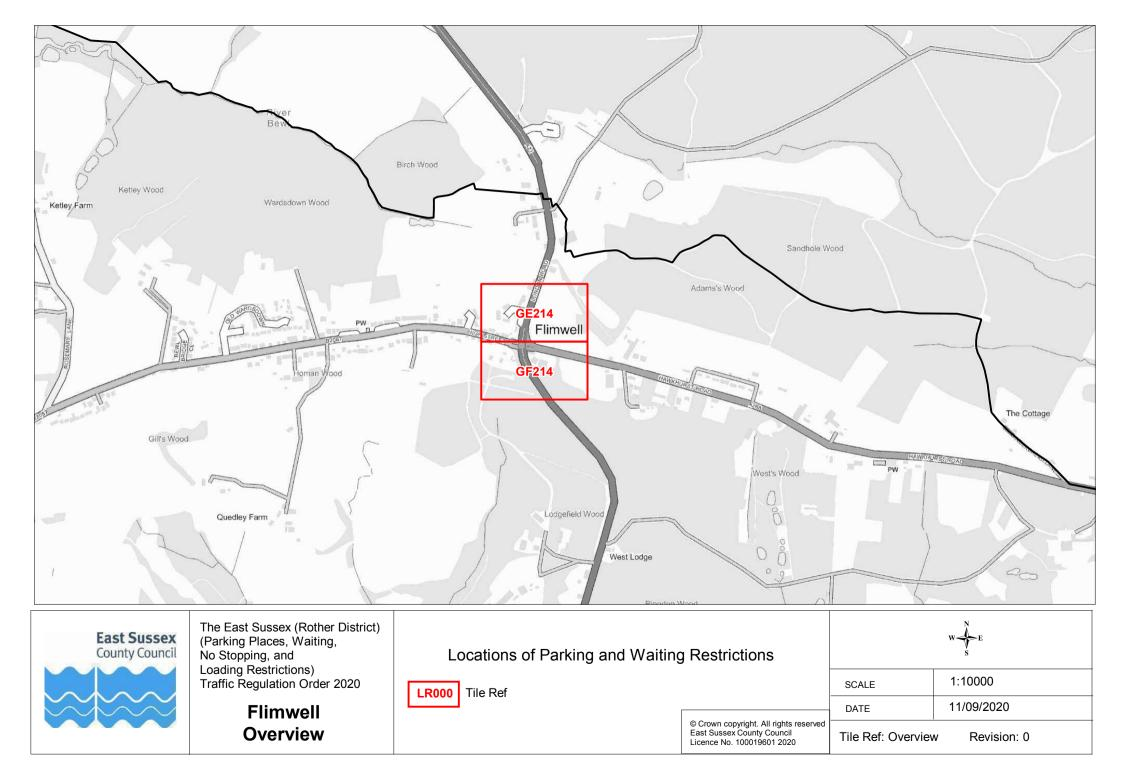


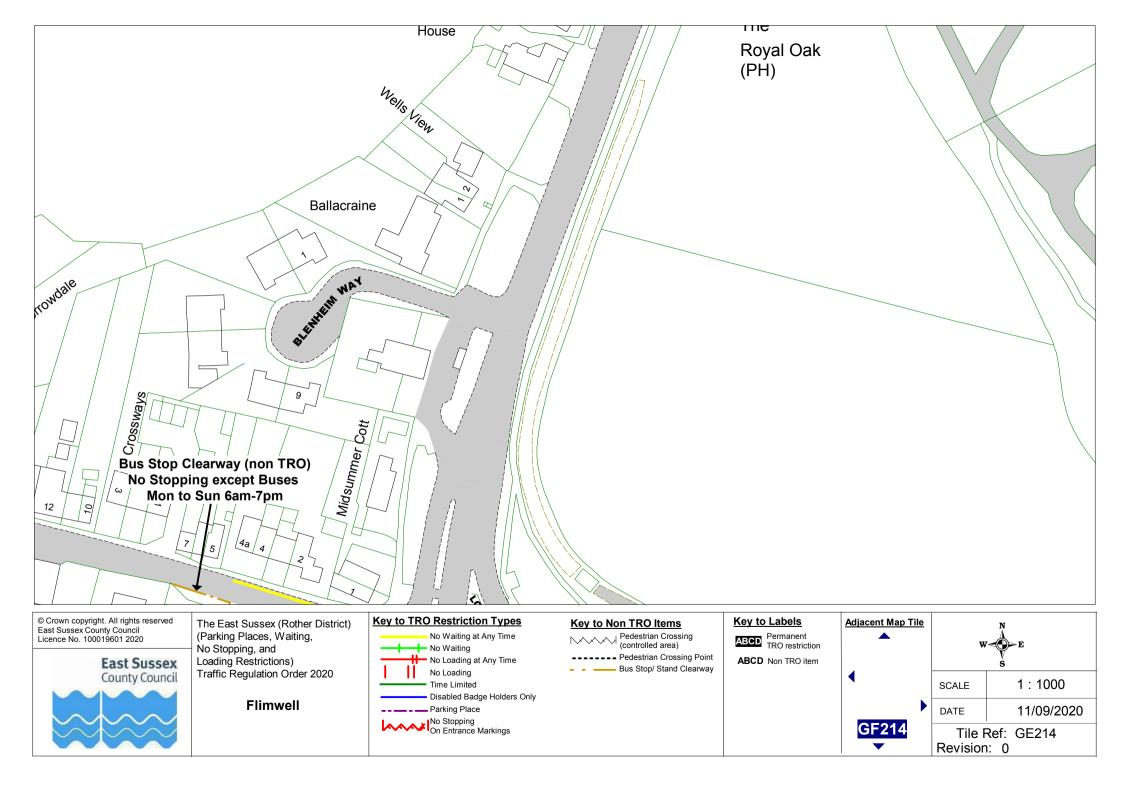


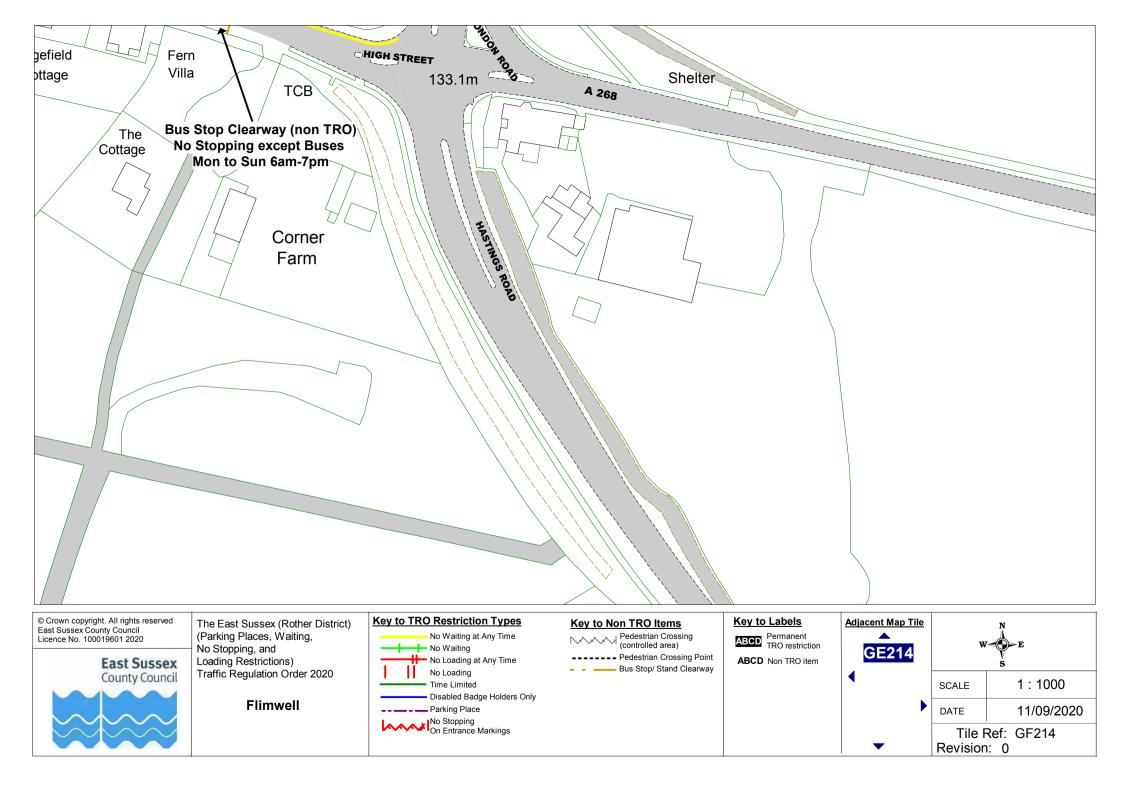


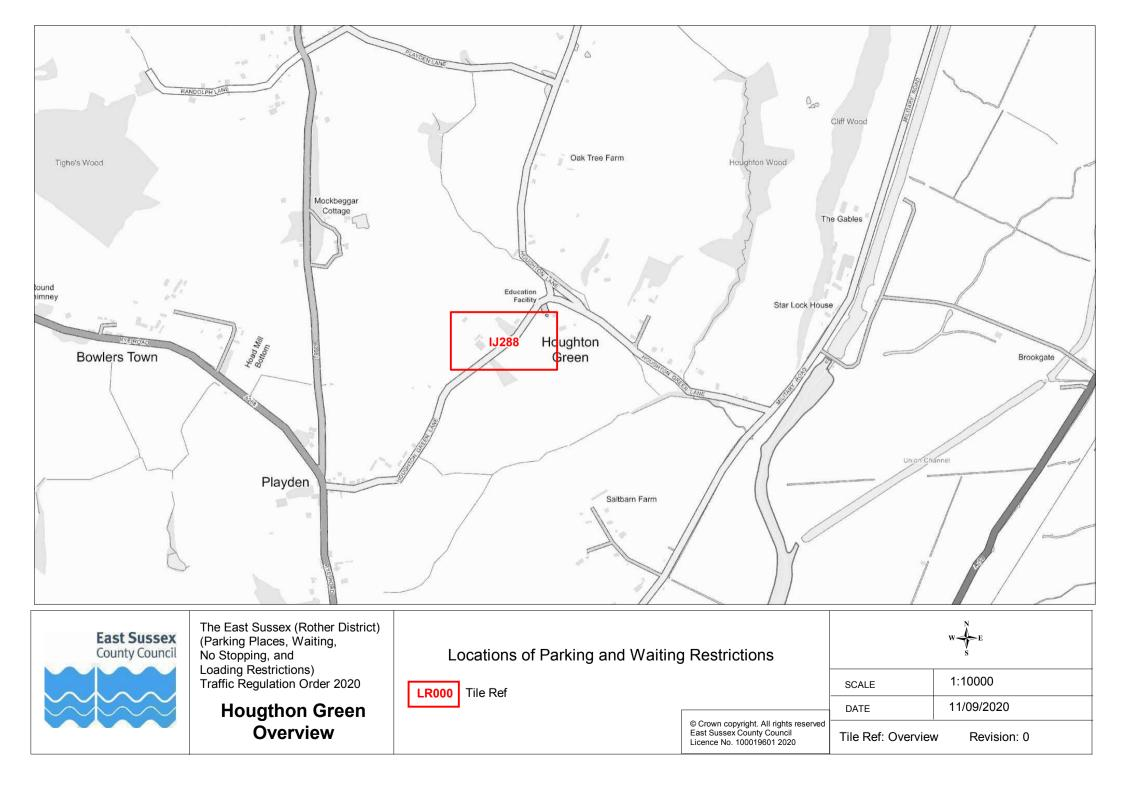




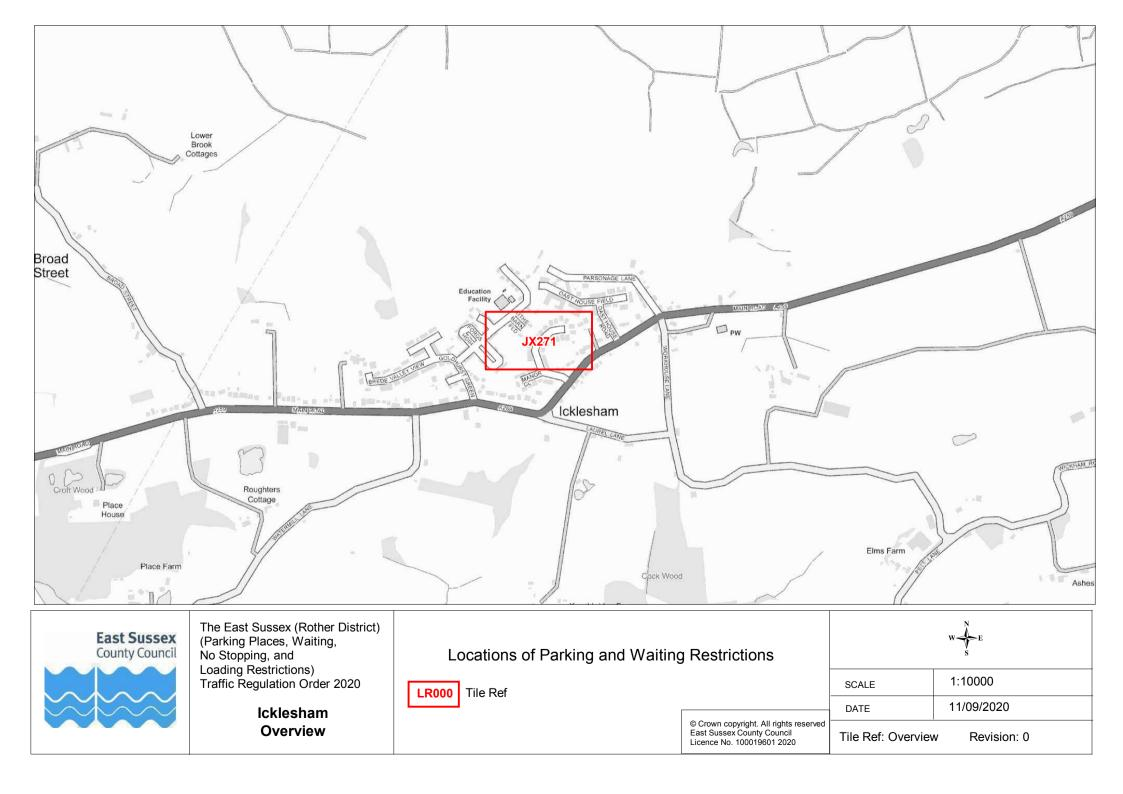


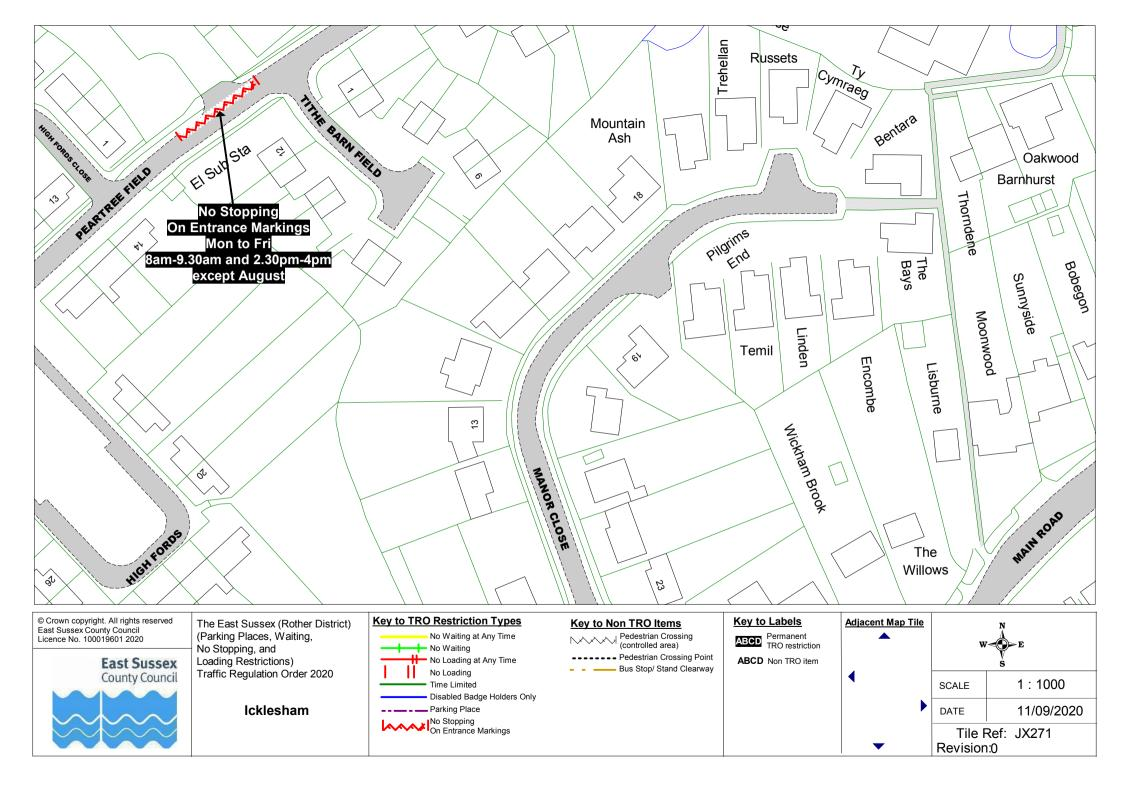


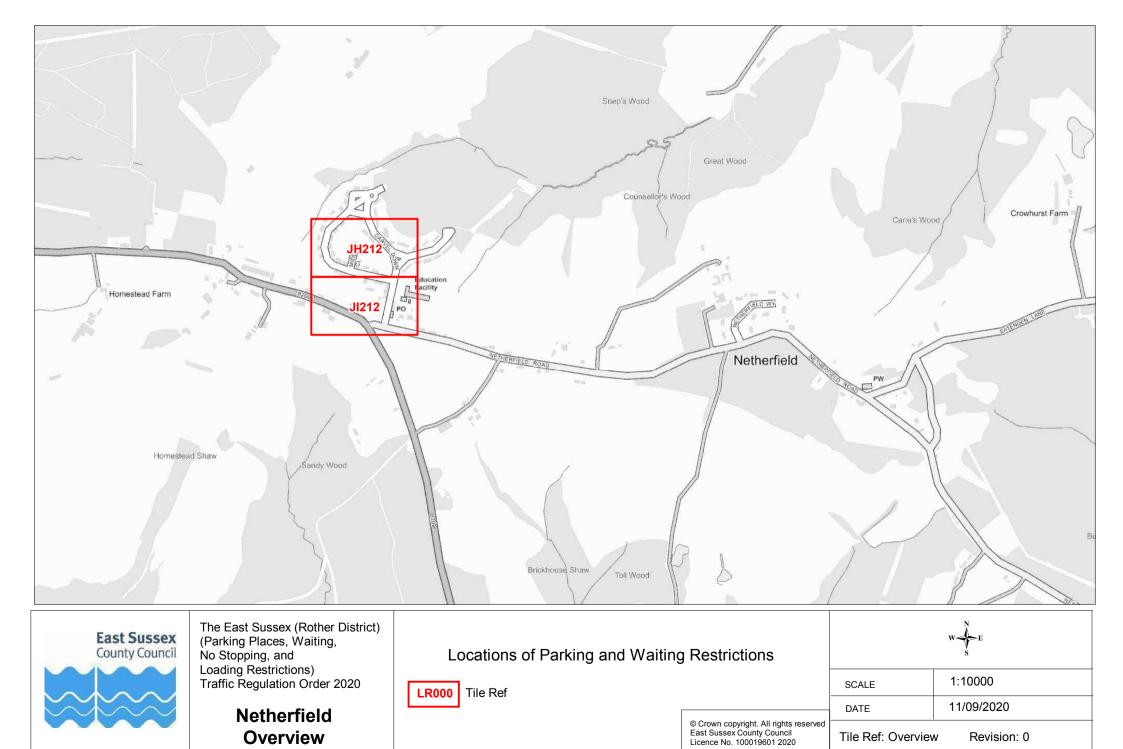


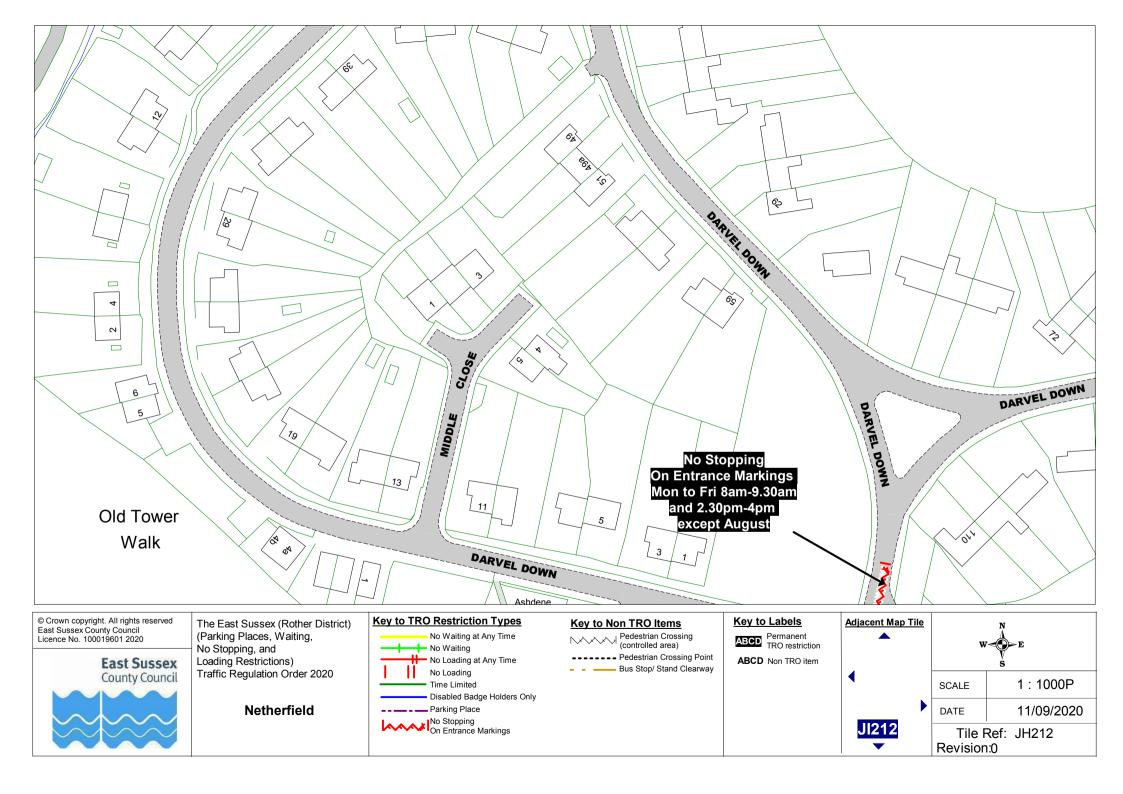


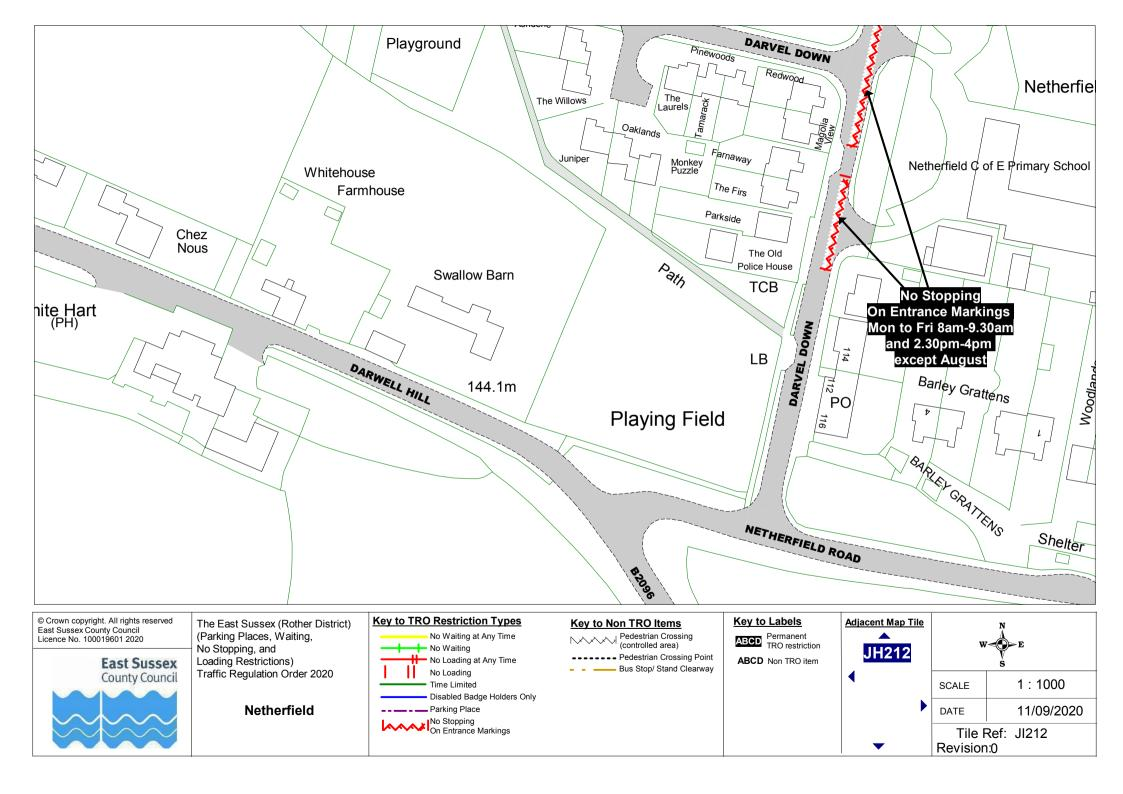
	Houghton Farm		Houghton Farm Bungalow		Entrance Fri 8a 2.	Stopping On Markings Mon to m-9.30am and 30pm-4pm cept August
© Crown copyright. All rights reserved East Sussex County Council Licence No. 100019601 2020	The East Sussex (Rother District) (Parking Places, Waiting, No Stopping, and Loading Restrictions) Traffic Regulation Order 2020 Houghton Green	Key to TRO Restriction Types No Waiting at Any Time No Uading at Any Time No Loading at Any Time No Loading Time Limited Disabled Badge Holders Only Parking Place No Stopping On Entrance Markings	Key to Non TRO Items Pedestrian Crossing (controlled area) Pedestrian Crossing Point Bus Stop/ Stand Clearway	Key to Labels Permanent TRO restriction ABCD Non TRO item	Adjacent Map Tile	N E SCALE 1 : 1000 DATE 11/09/2020 Tile Ref: IJ288 Revision:0 Units

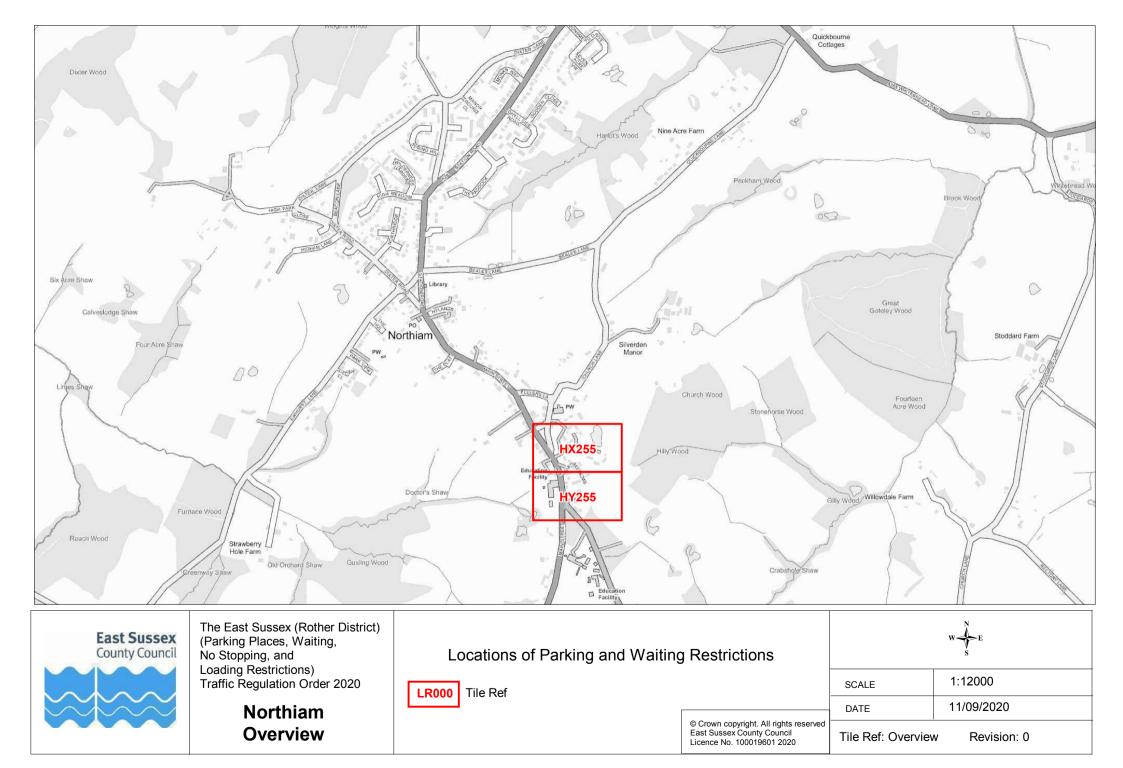


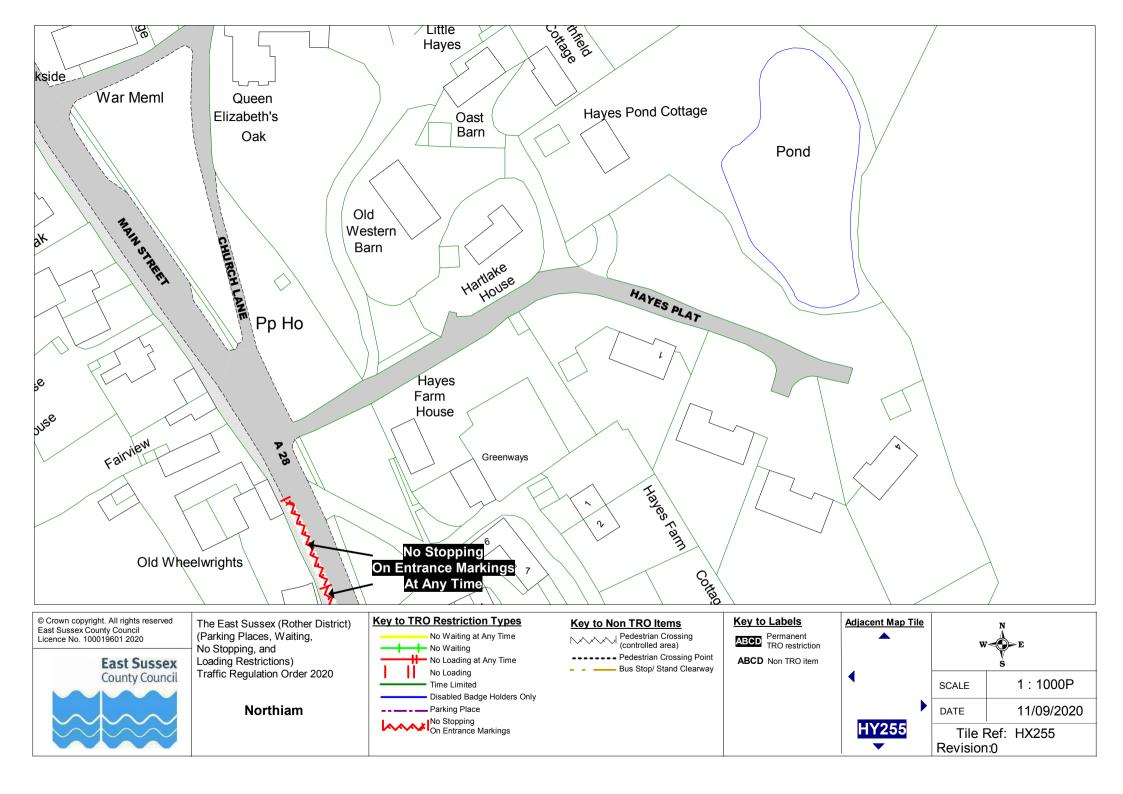


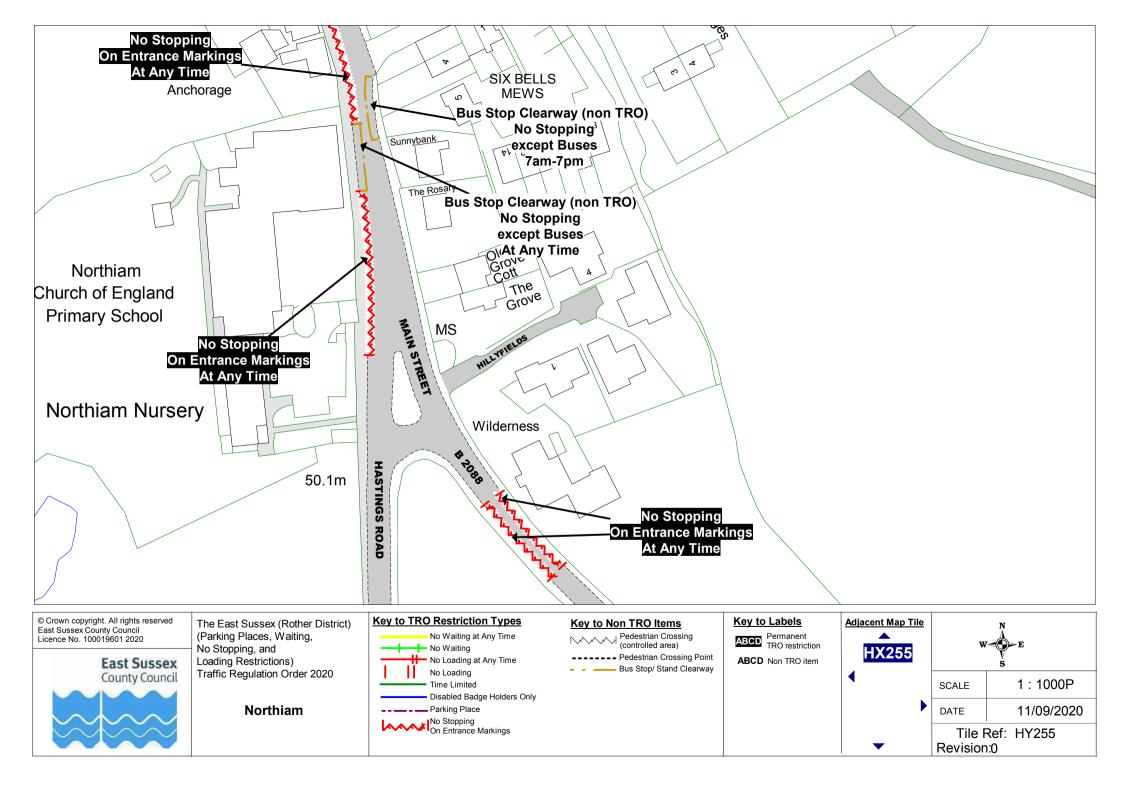


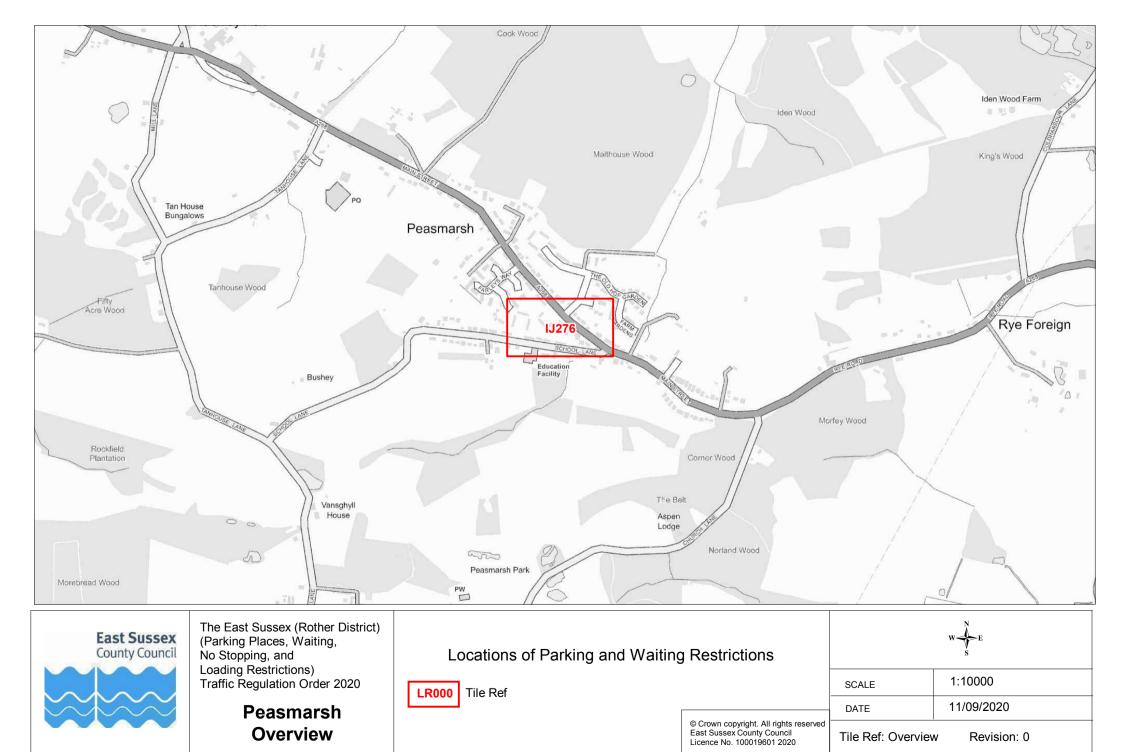


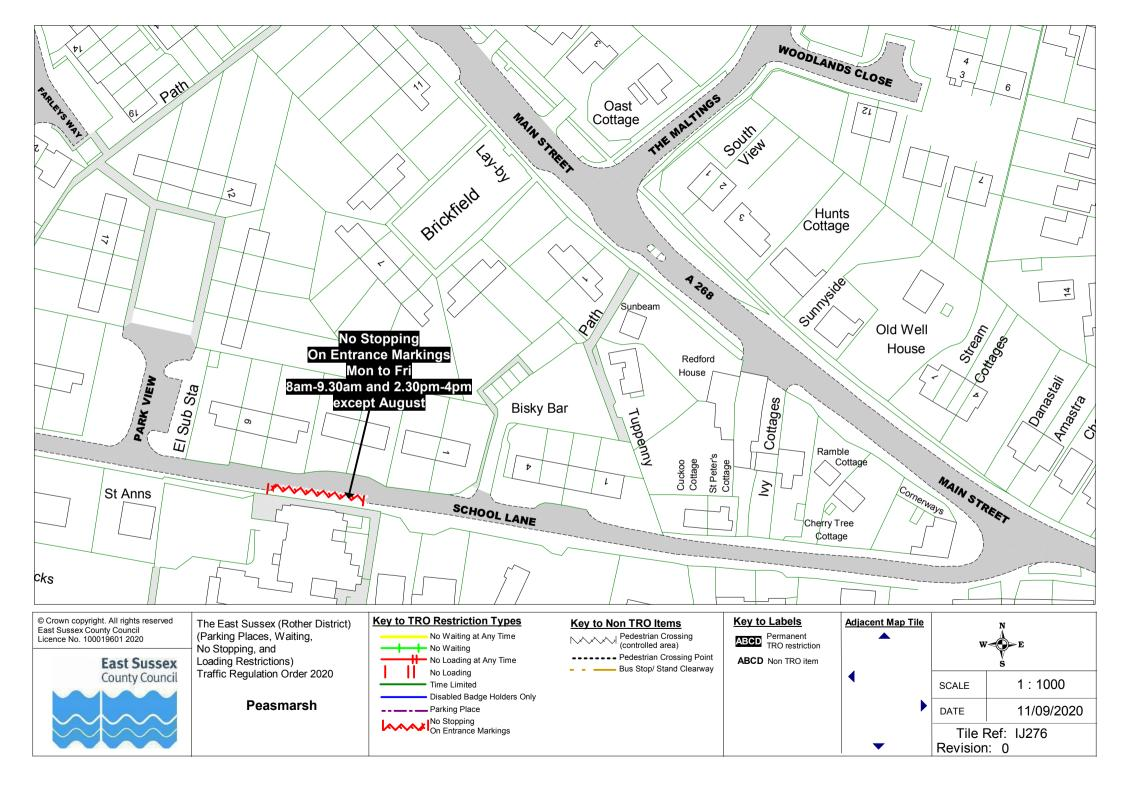


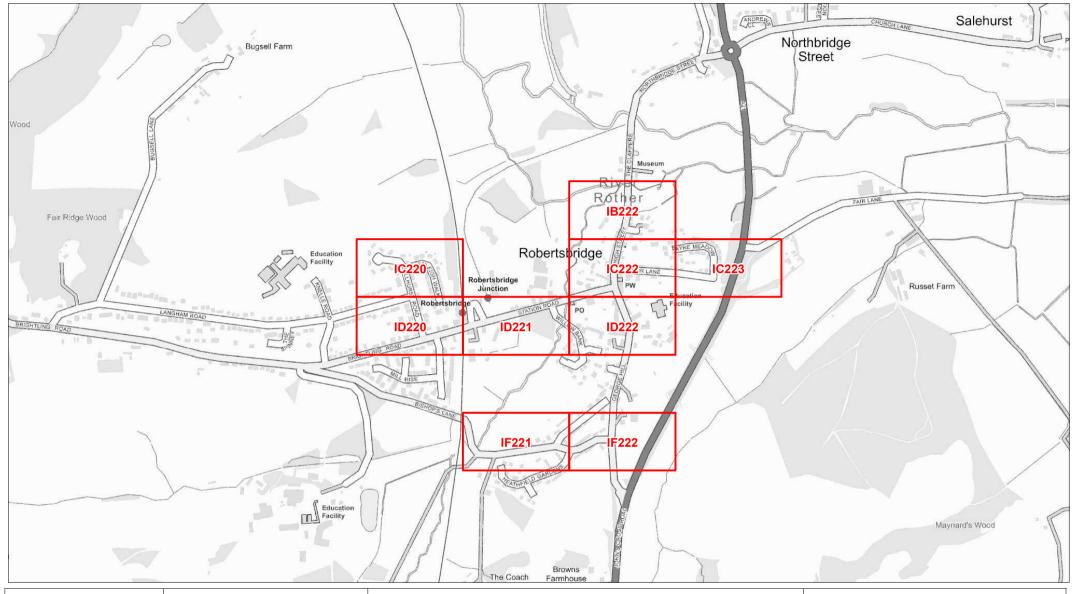




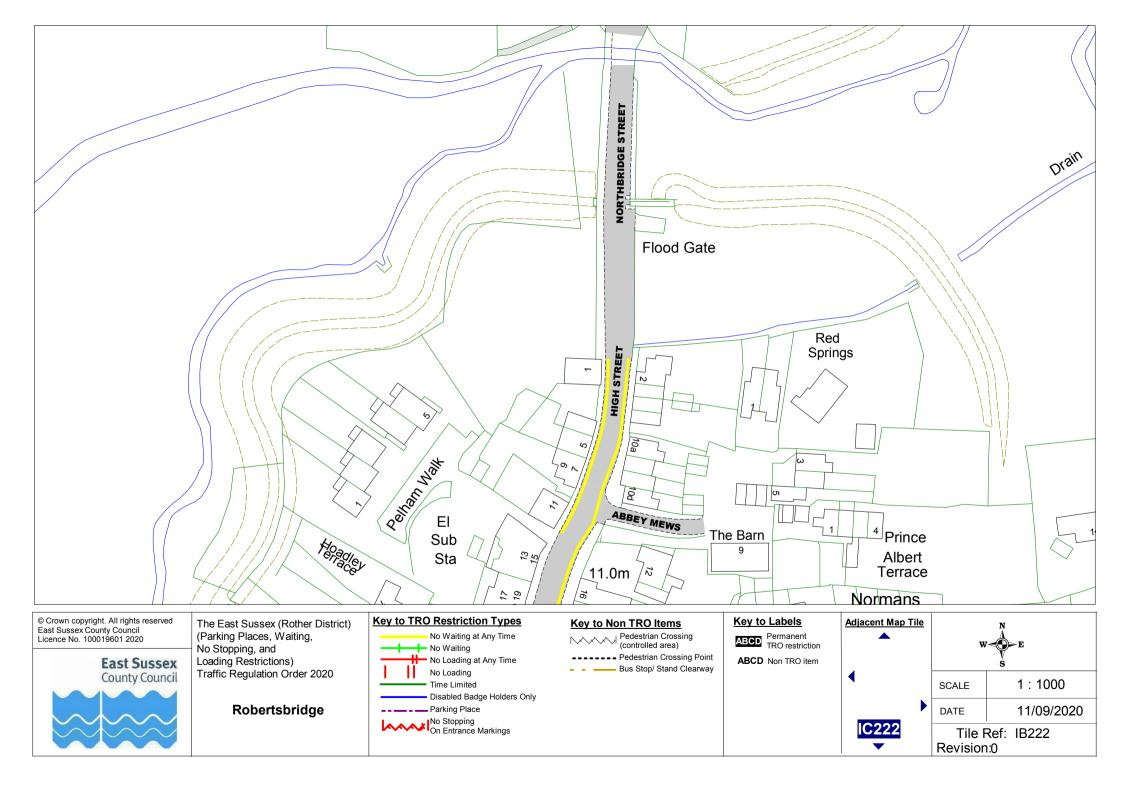


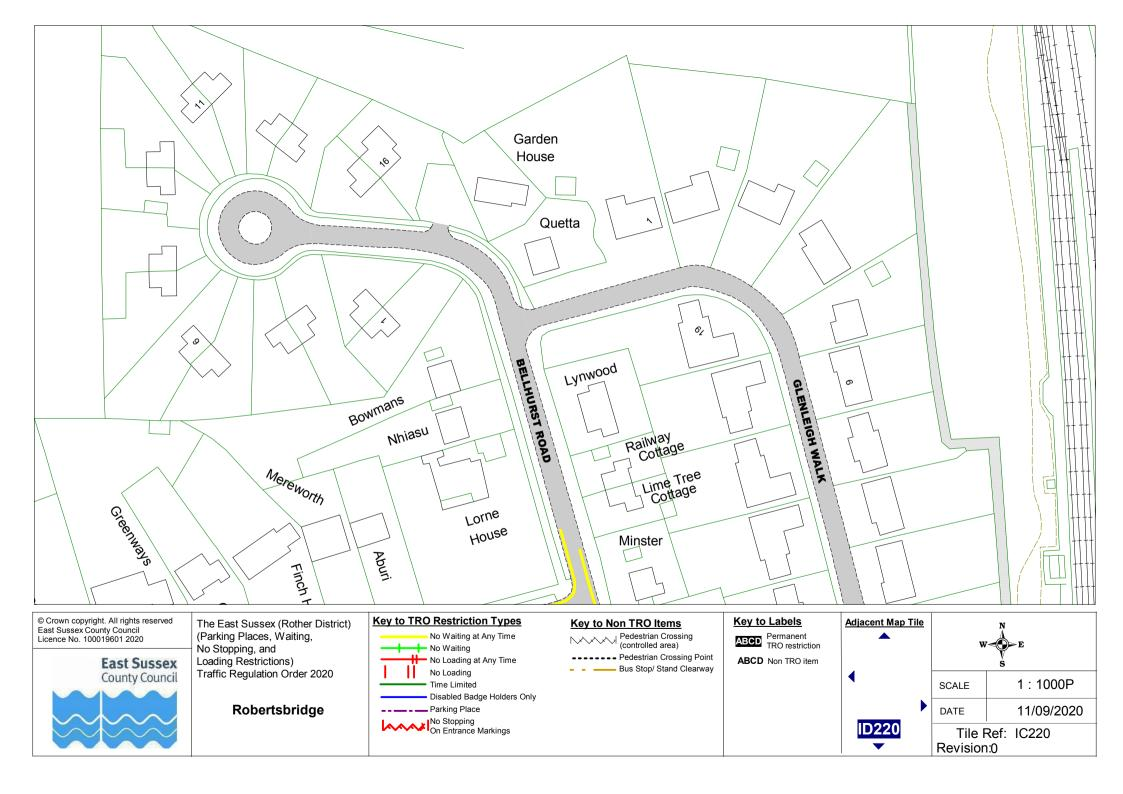


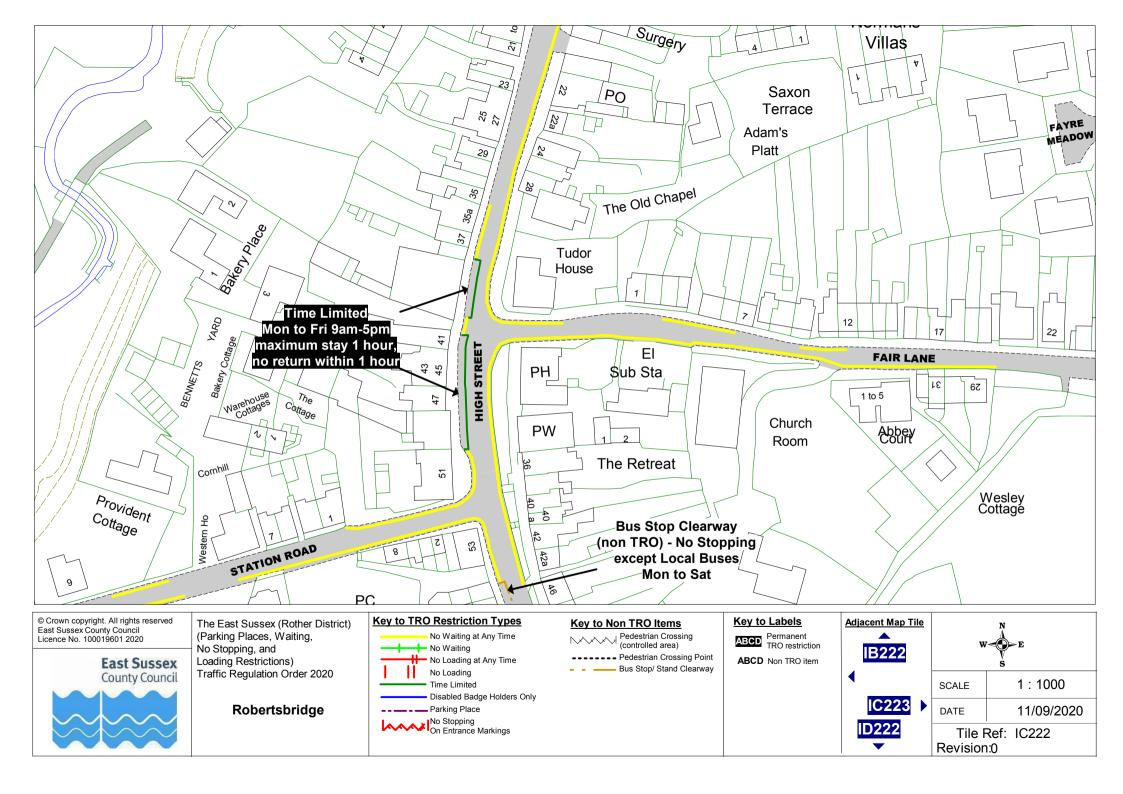


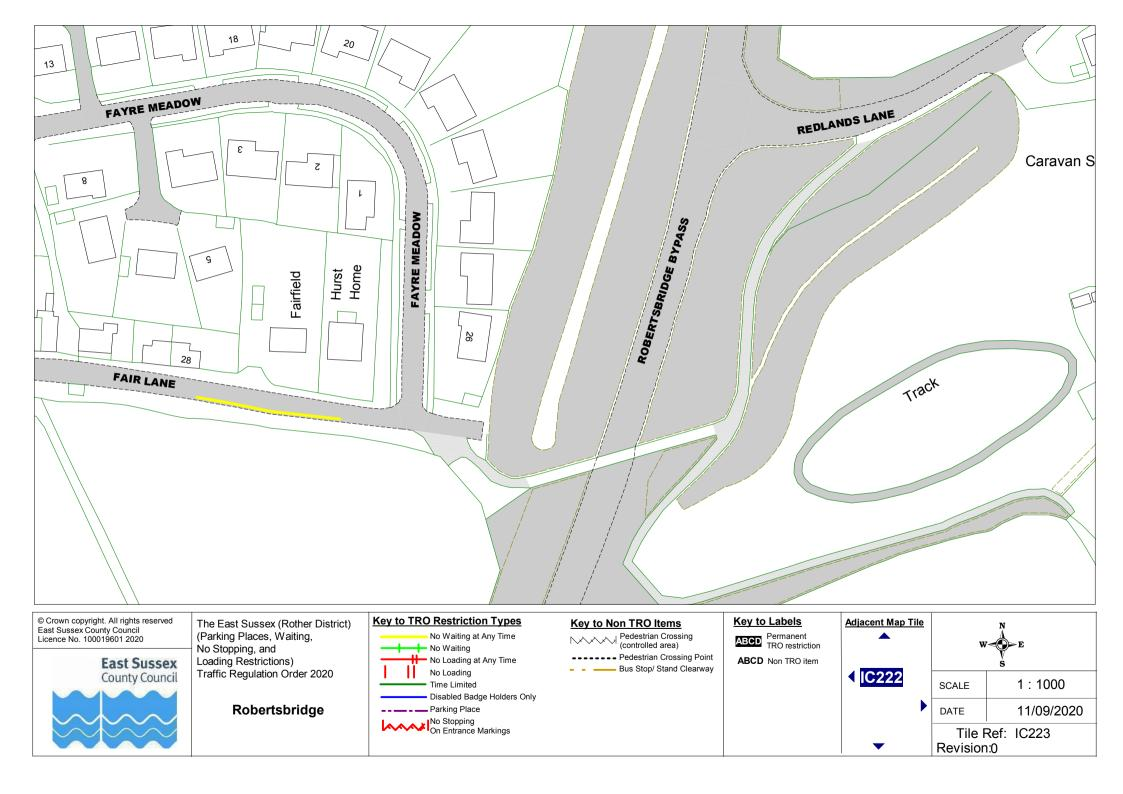


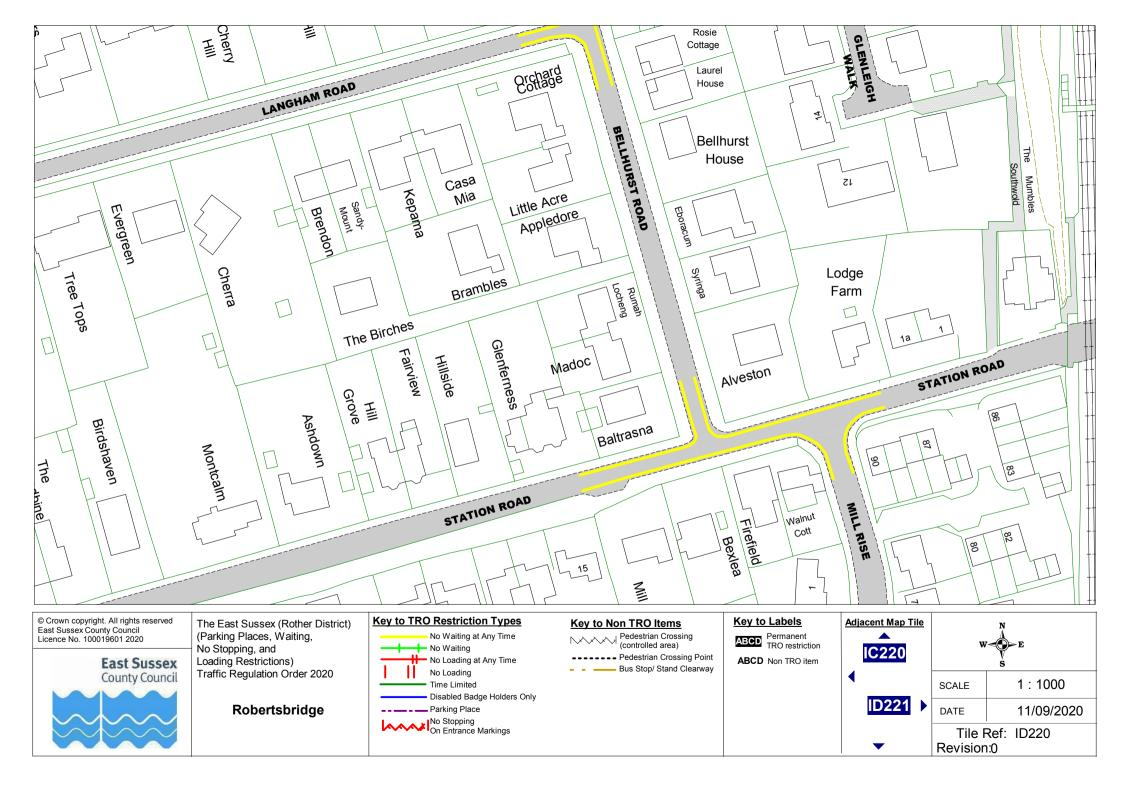
East Sussex County Council	The East Sussex (Rother District) (Parking Places, Waiting, No Stopping, and Loading Restrictions) Traffic Regulation Order 2020 Robertsbridge Overview	Locations of Parking and Waiting			
		LR000 Tile Ref		SCALE	1:10000
				DATE	11/09/2020
			© Crown copyright. All rights reserved East Sussex County Council Licence No. 100019601 2020	Tile Ref: Overview	v Revision: 0

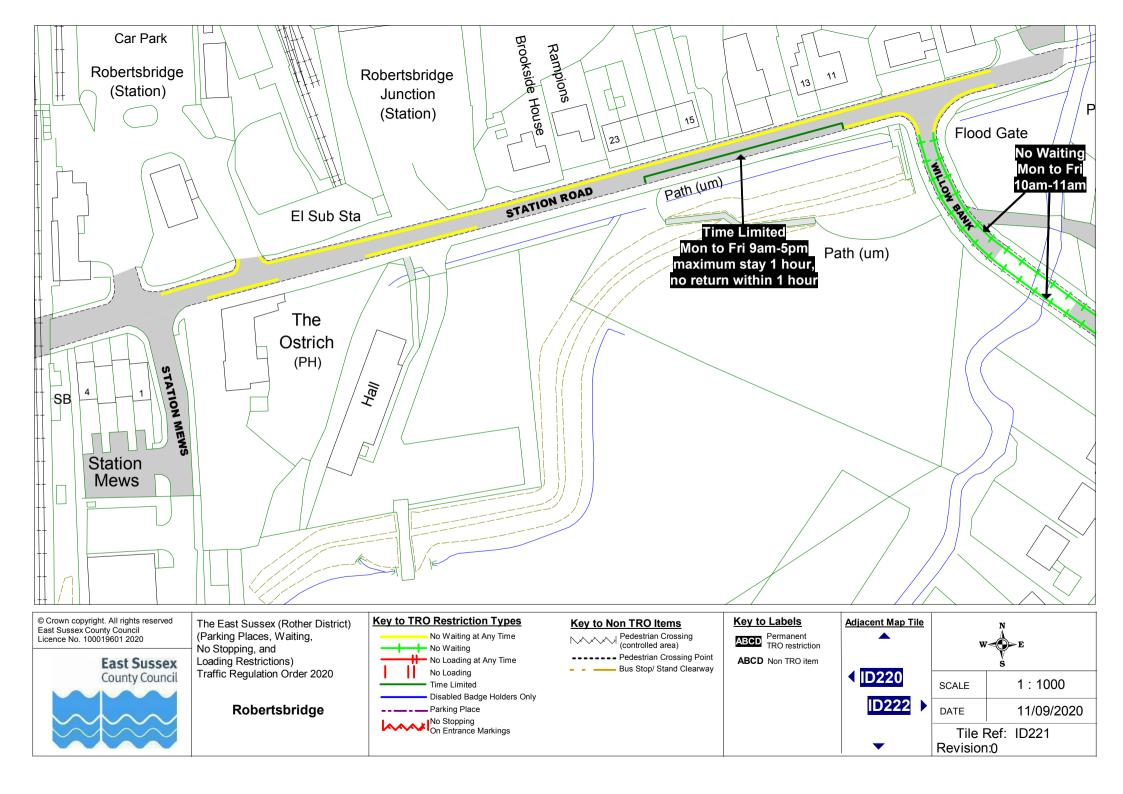


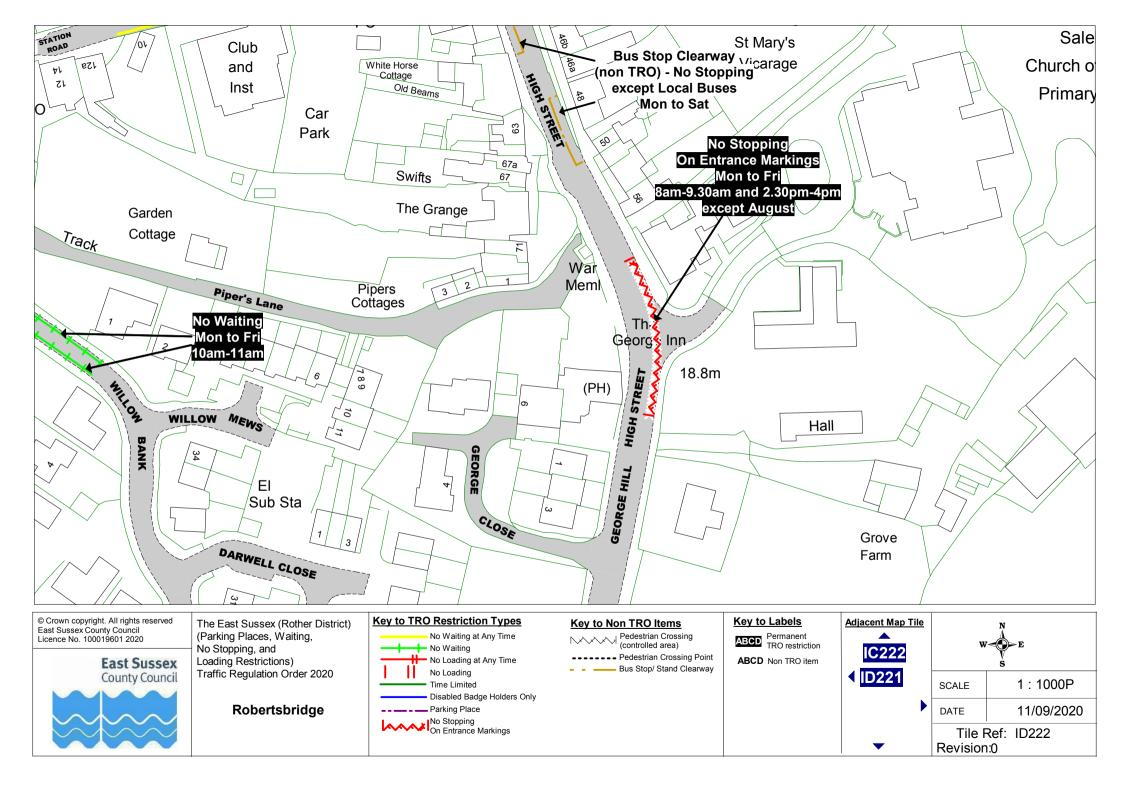


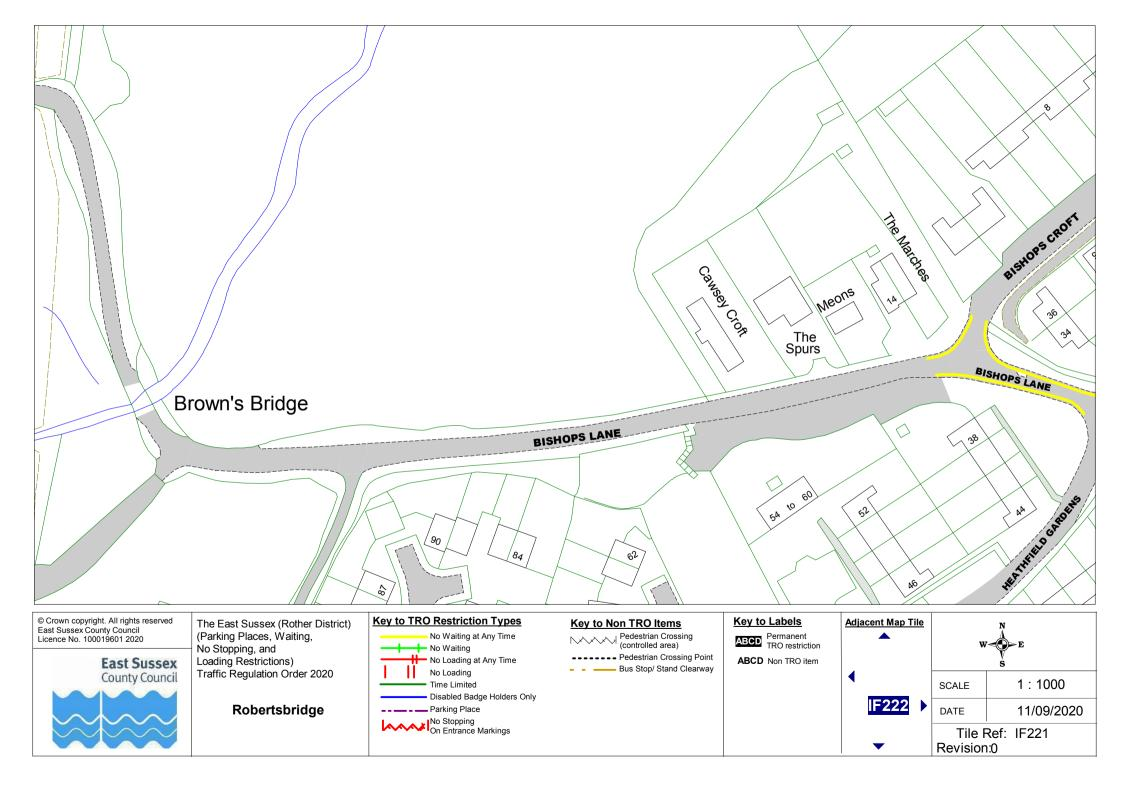


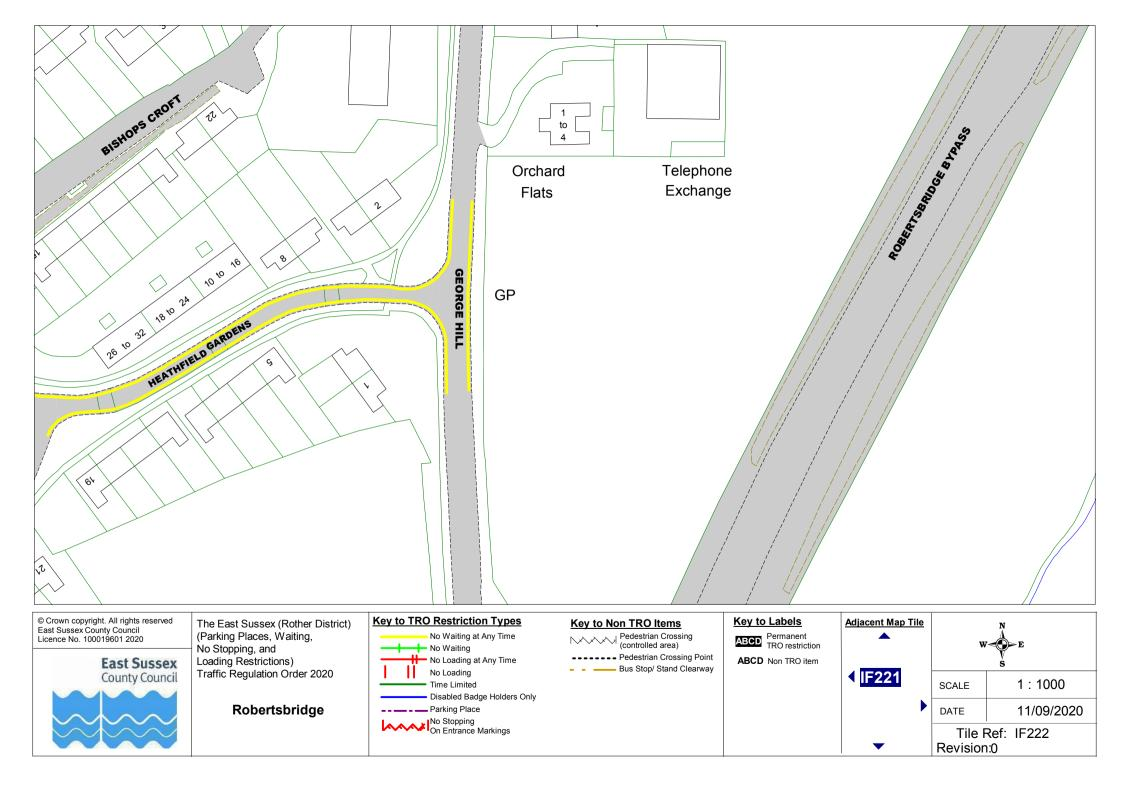


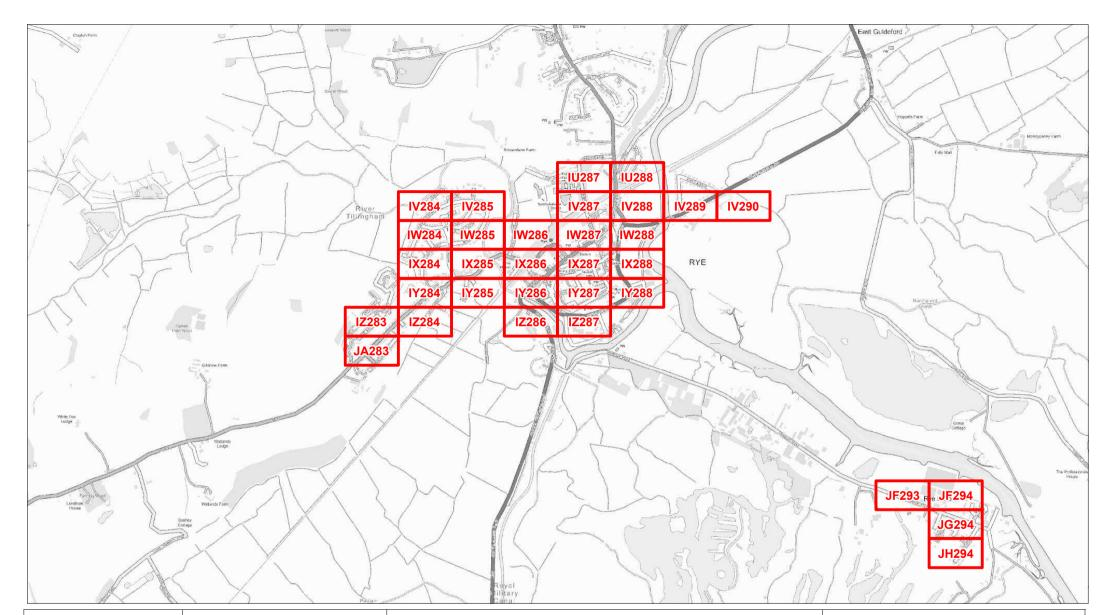




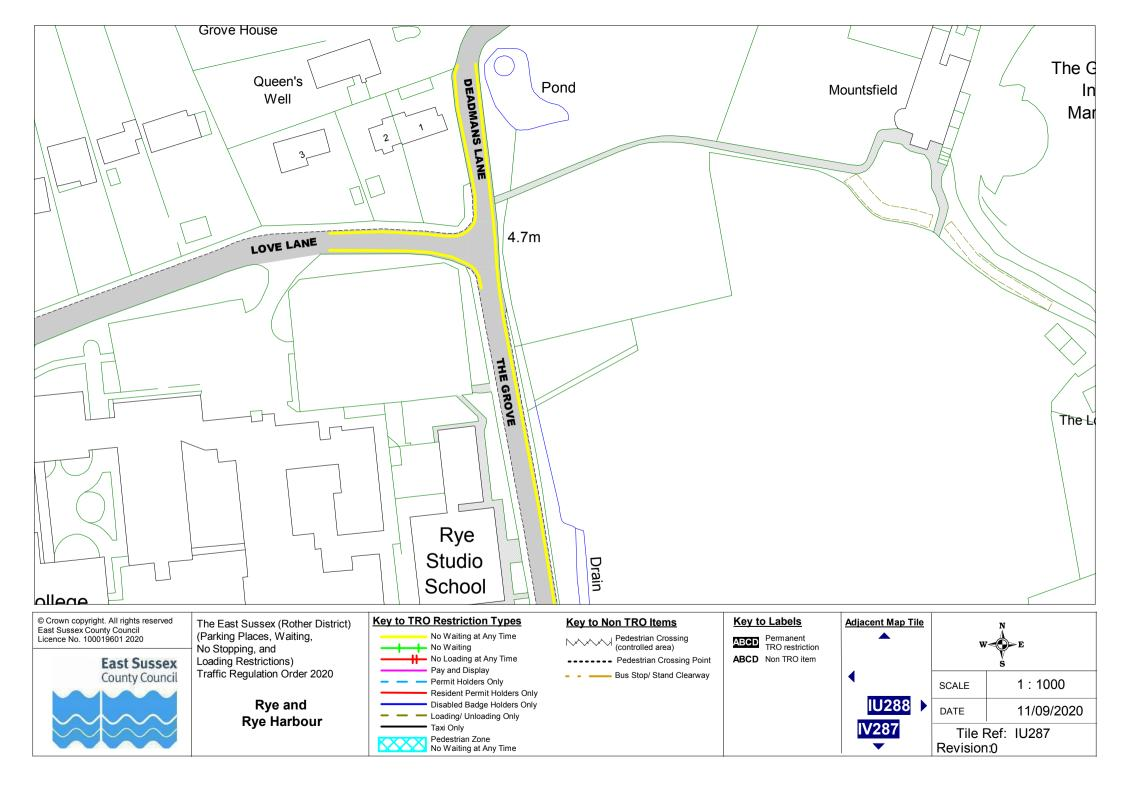


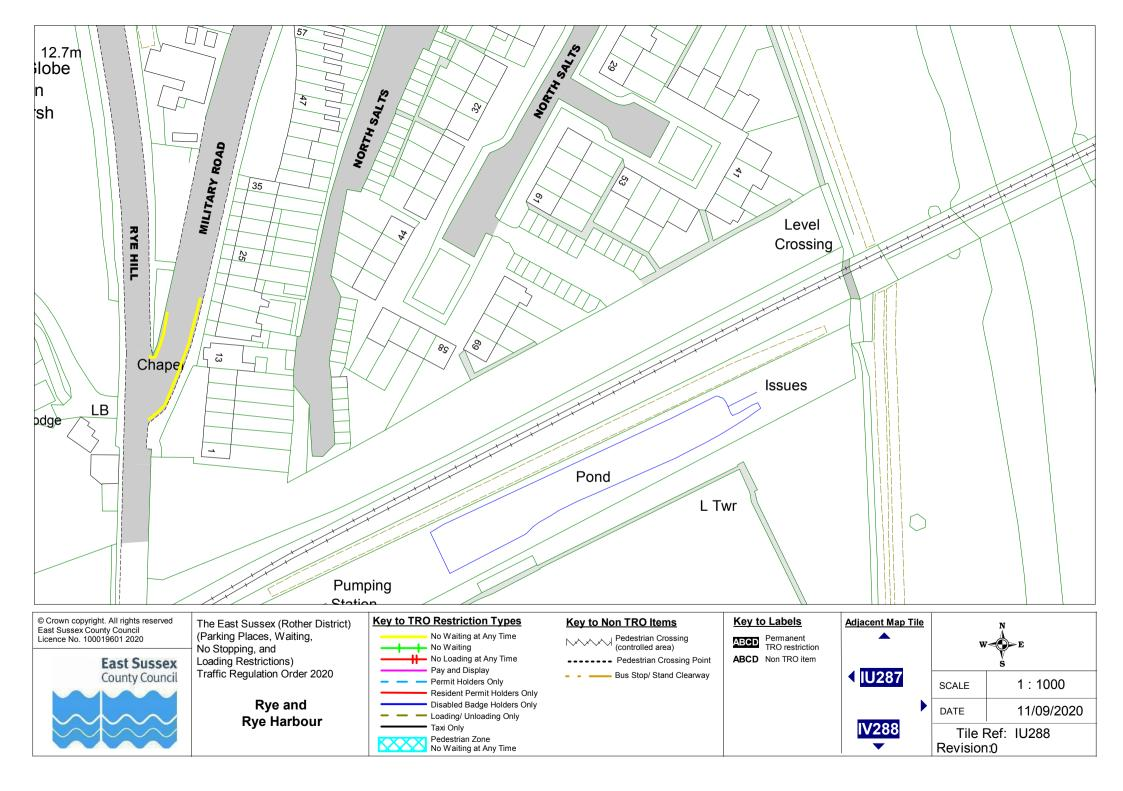


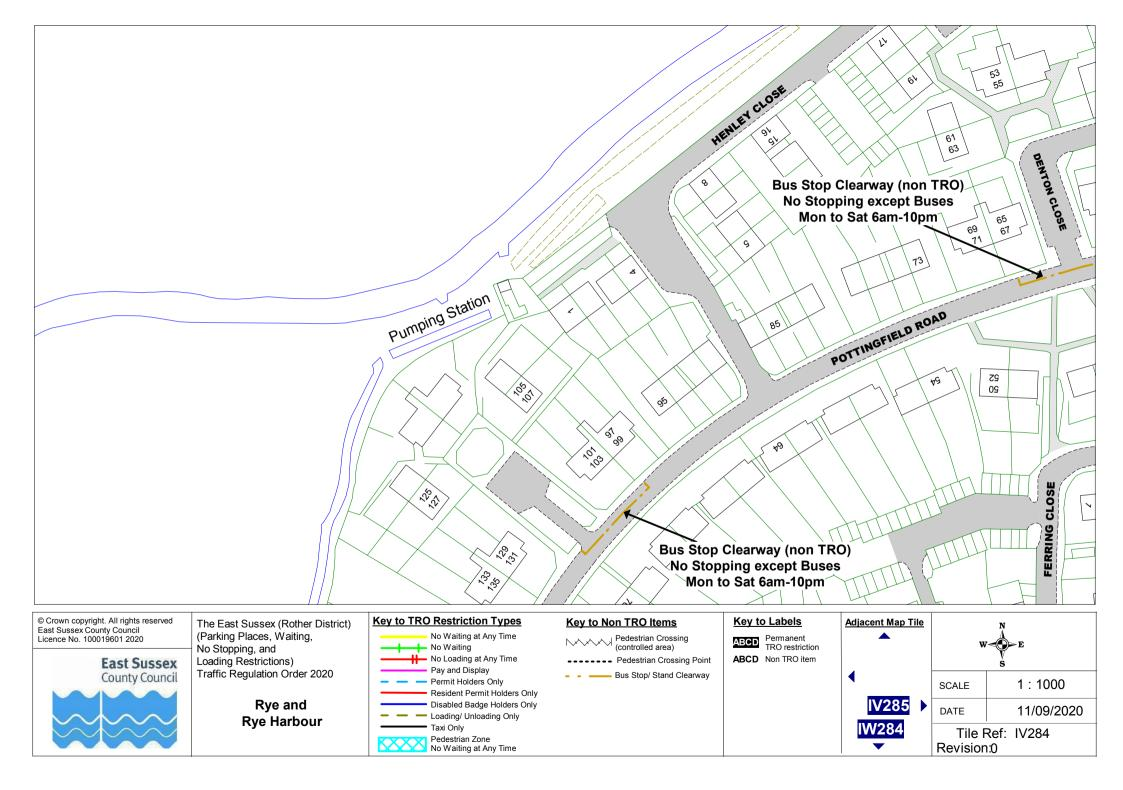


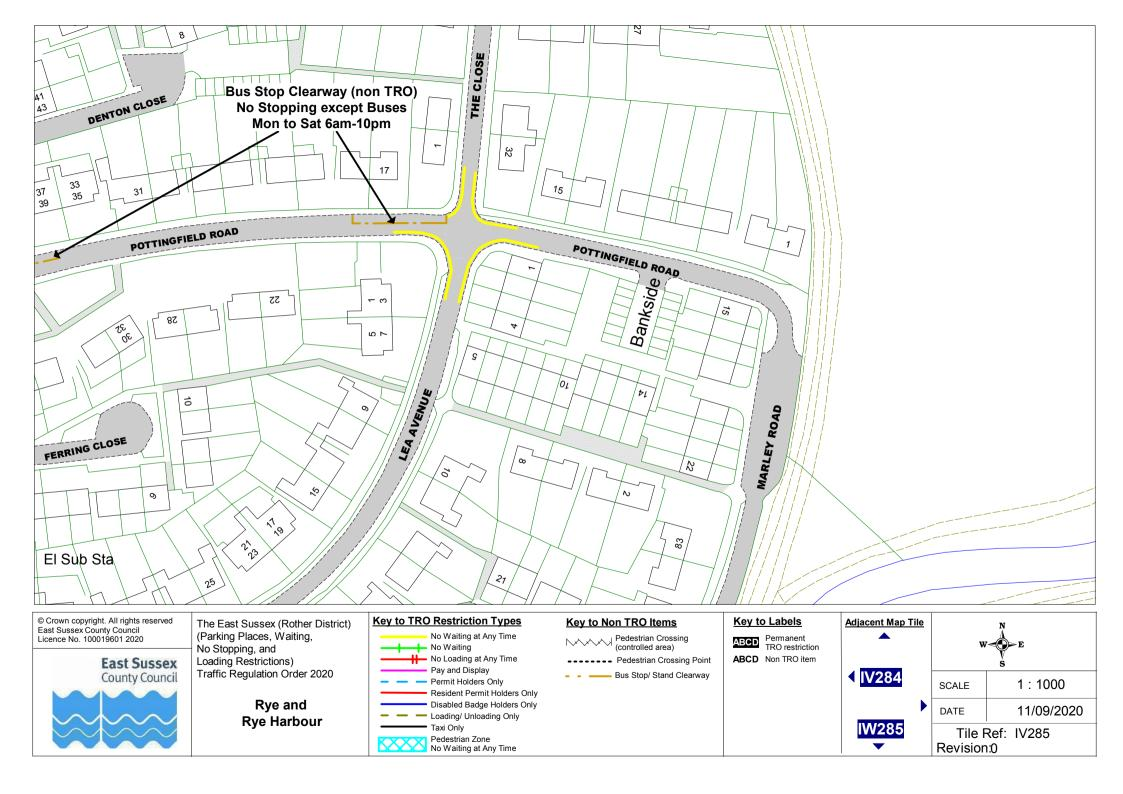


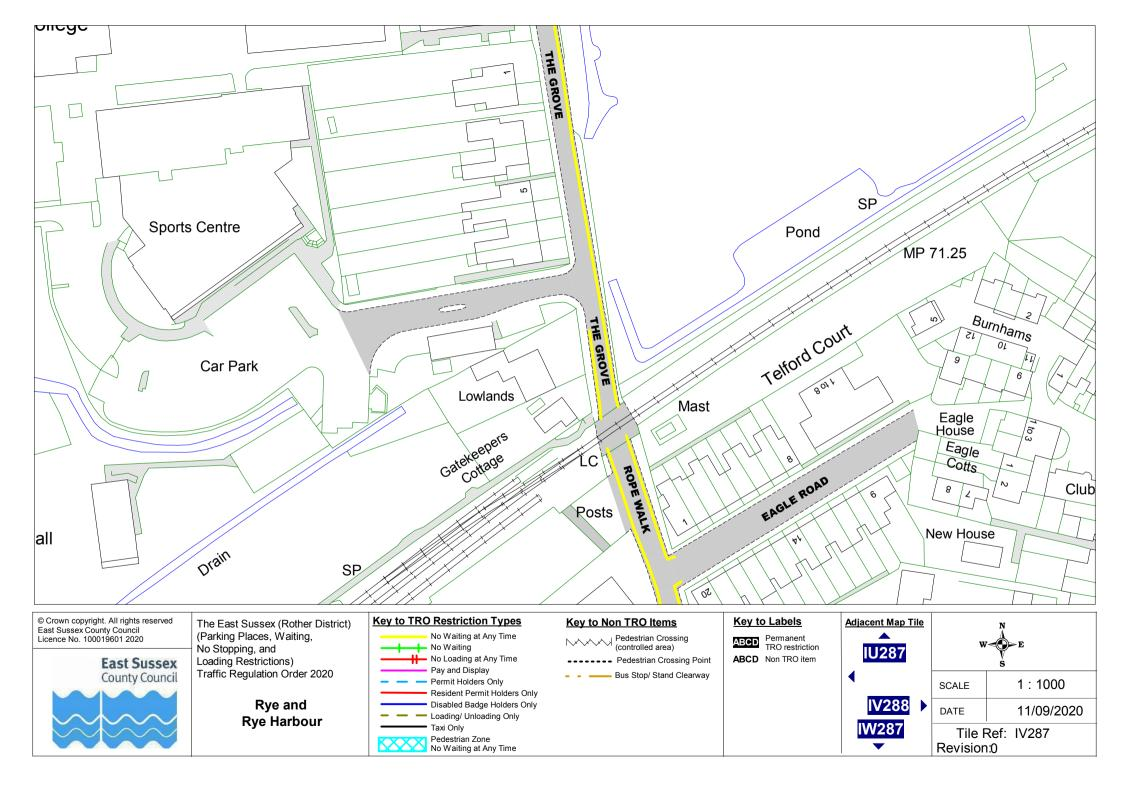
East Sussex County Council	The East Sussex (Rother District) (Parking Places, Waiting, No Stopping, and Loading Restrictions) Traffic Regulation Order 2020 Rye & Rye Harbour Overview	Locations of Parking and Waiting Restrictions		$W \xrightarrow{N}_{S} E$	
		LR000 Tile Ref		SCALE	1:20000
			© Crown copyright. All rights reserved East Sussex County Council Licence No. 100019601 2020	DATE	11/09/2020
				Tile Ref: Overview Revision: 0	

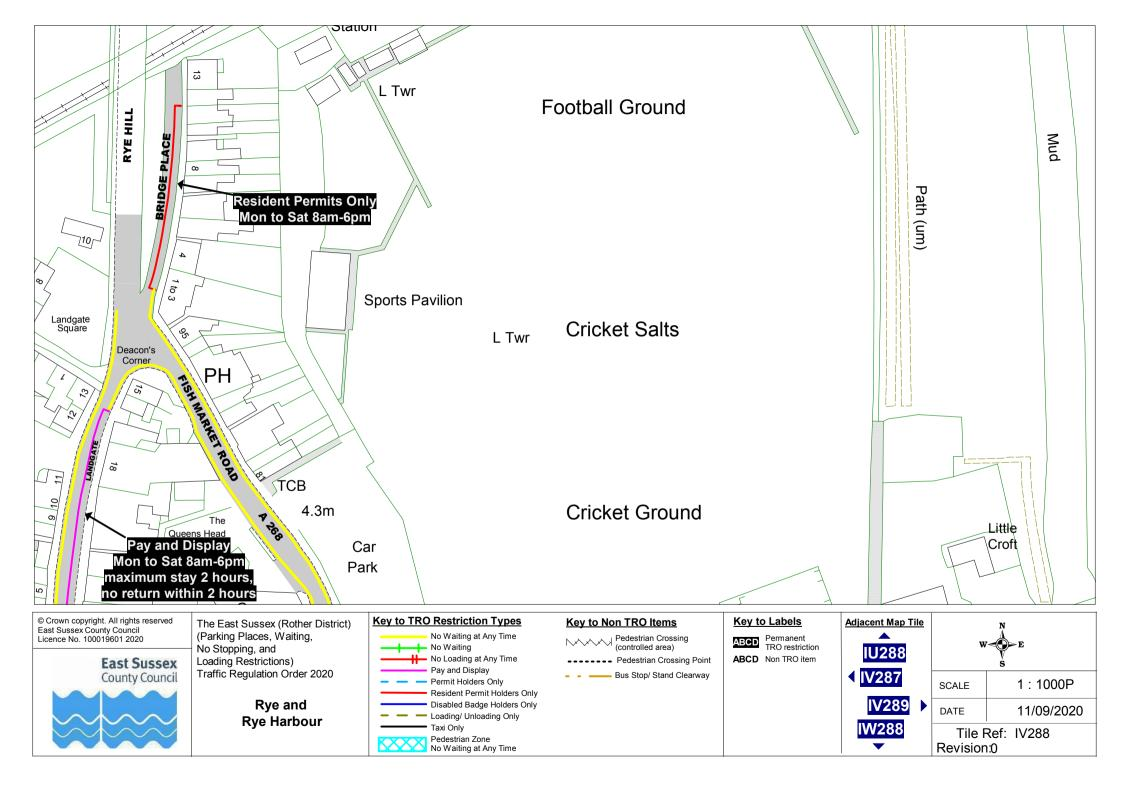


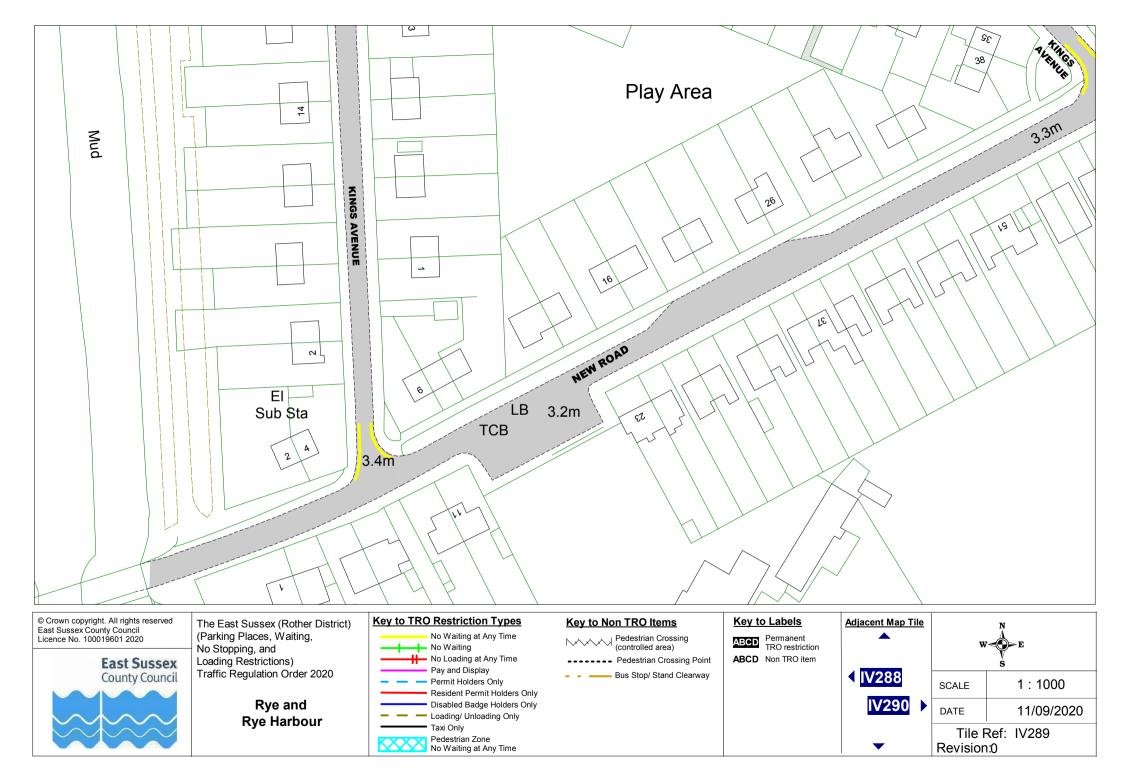


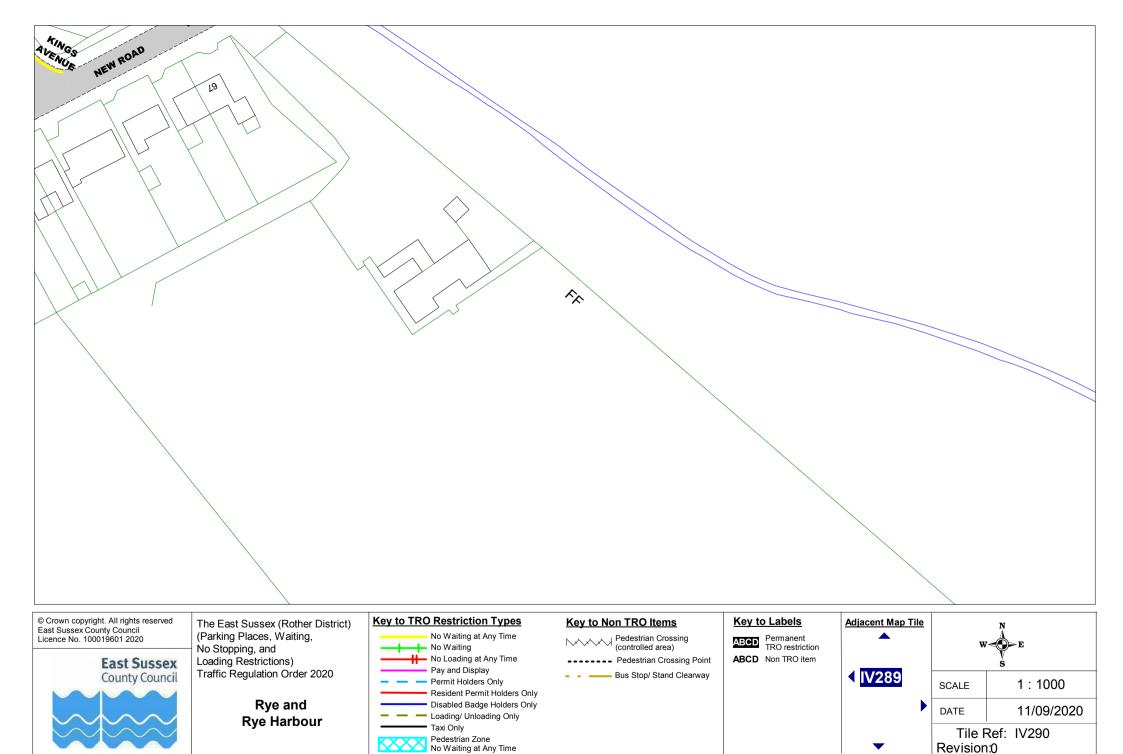


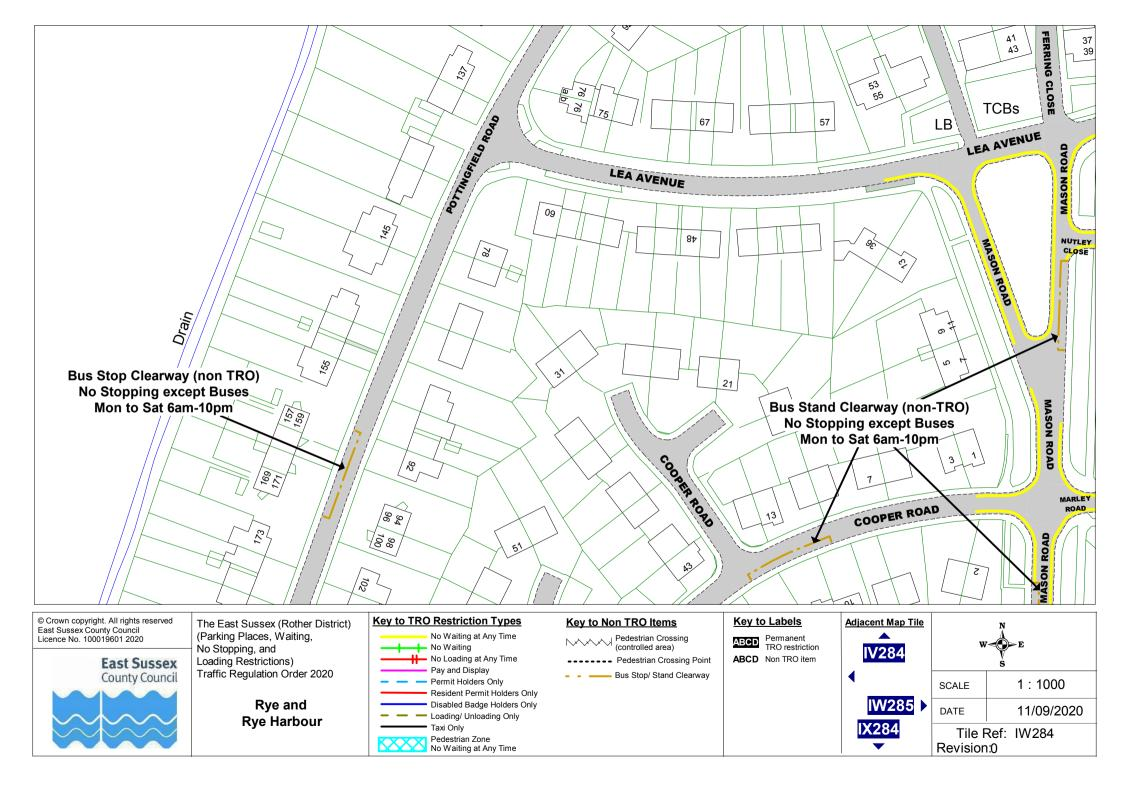


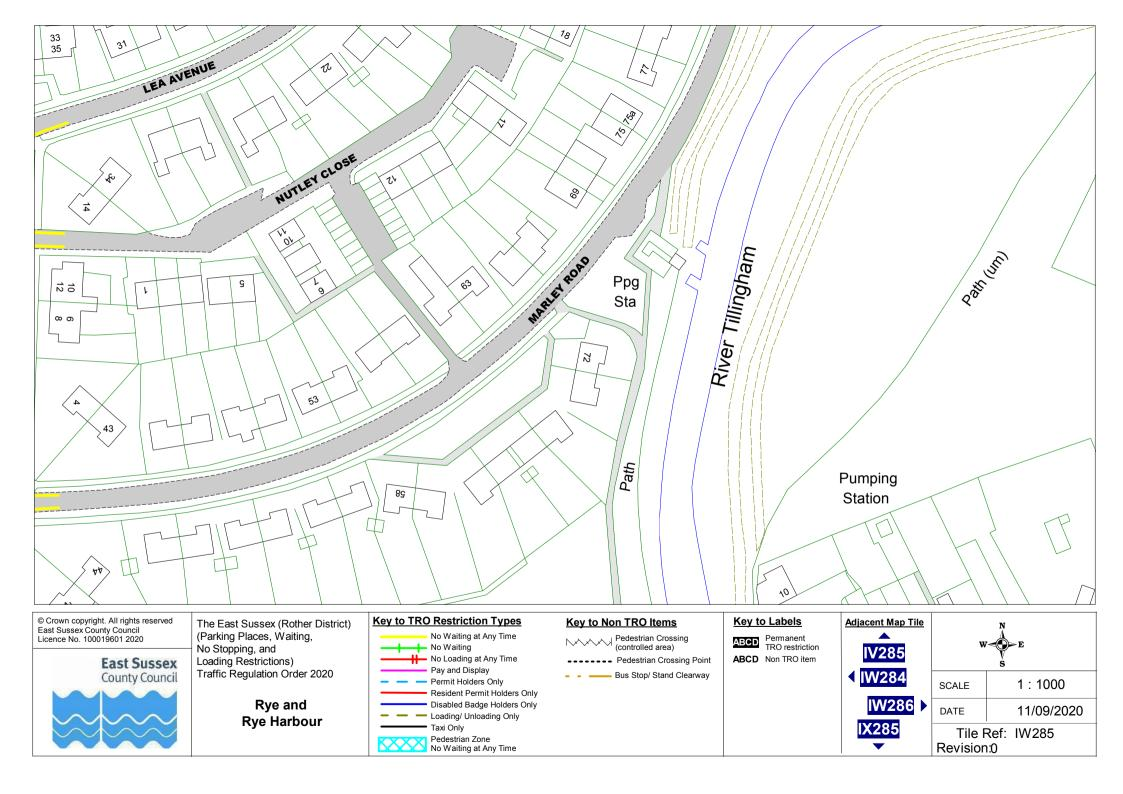


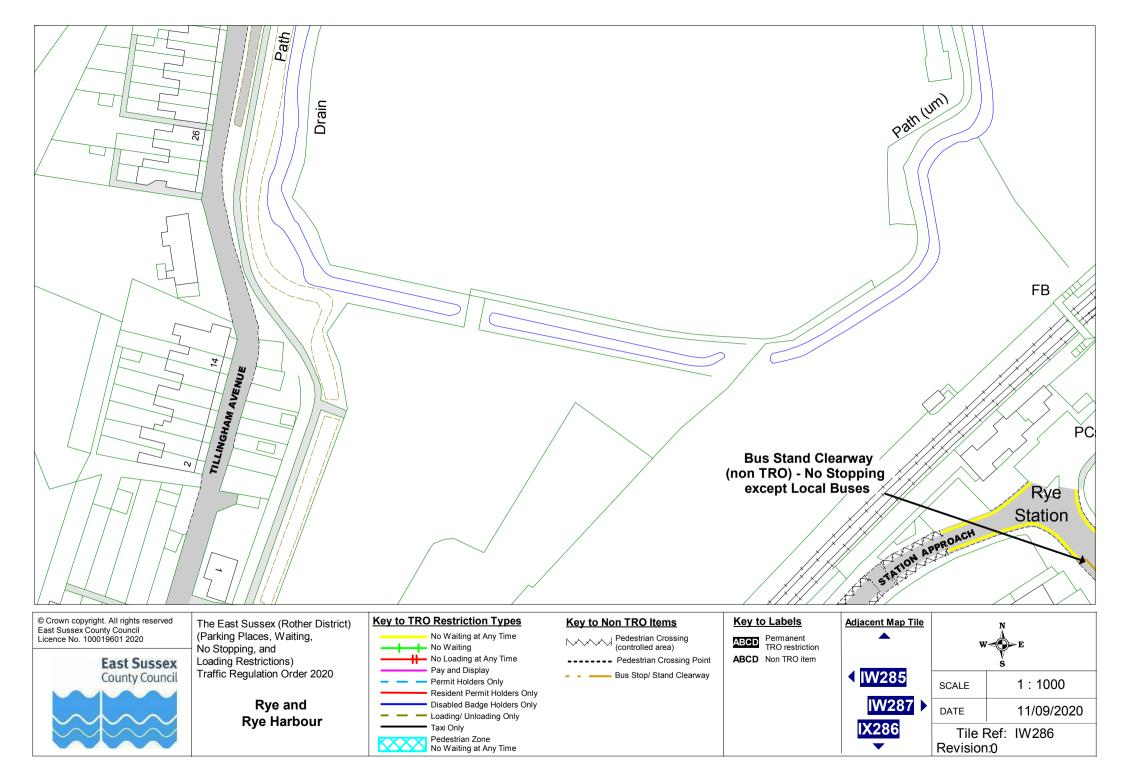


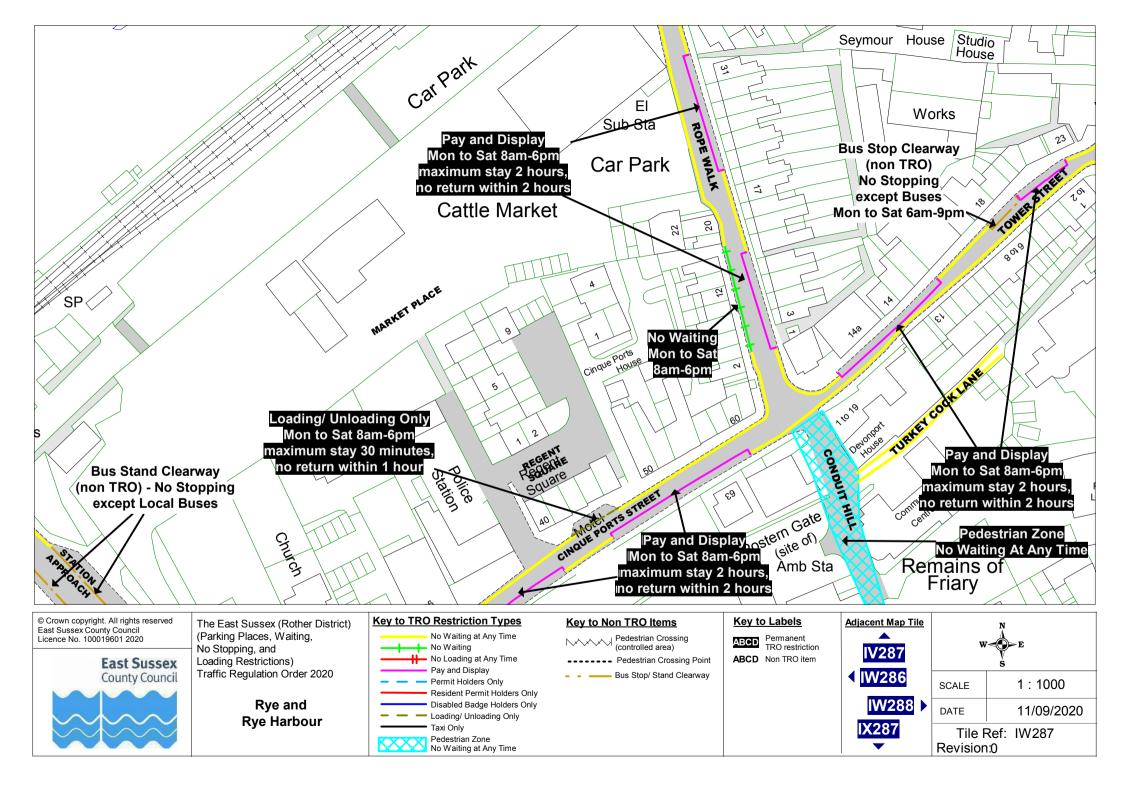


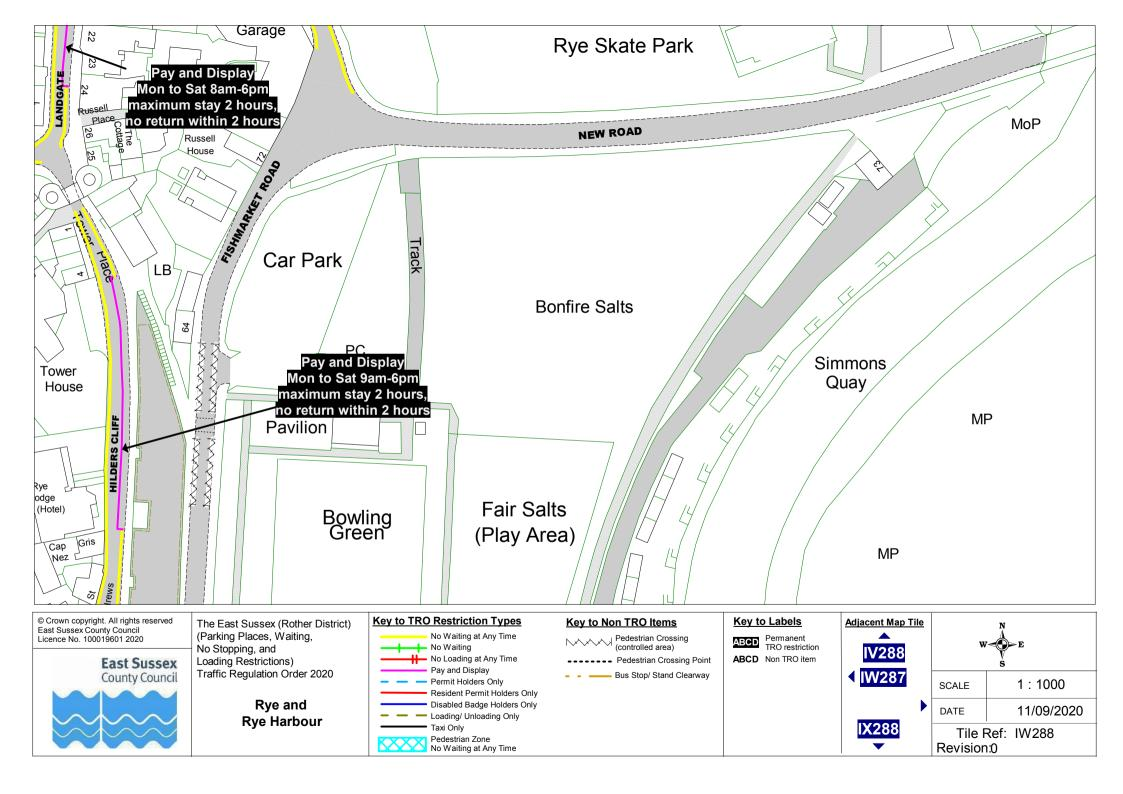


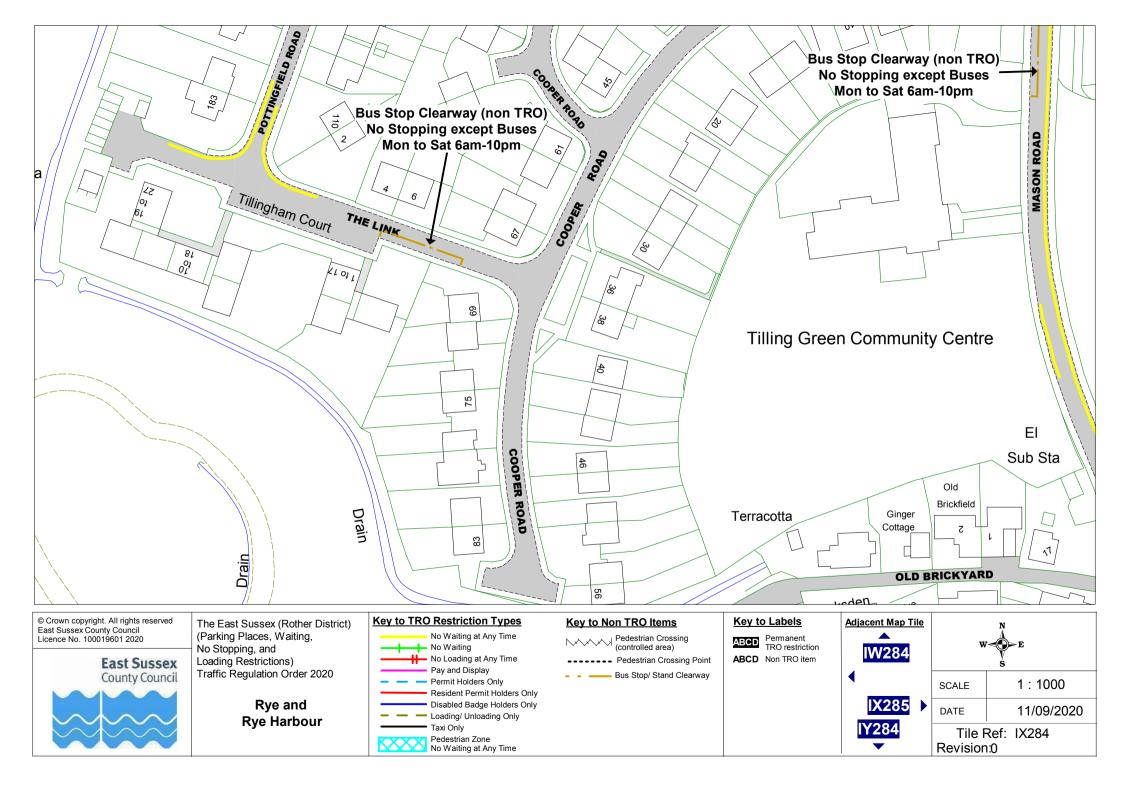


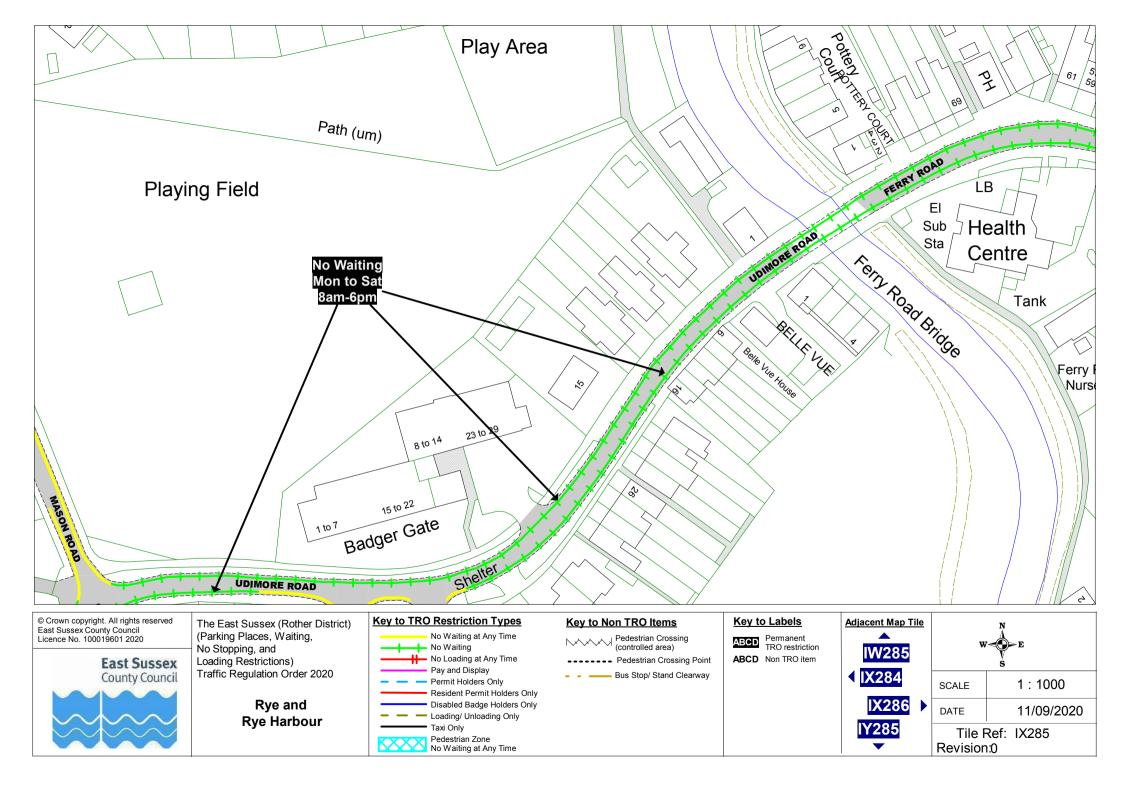


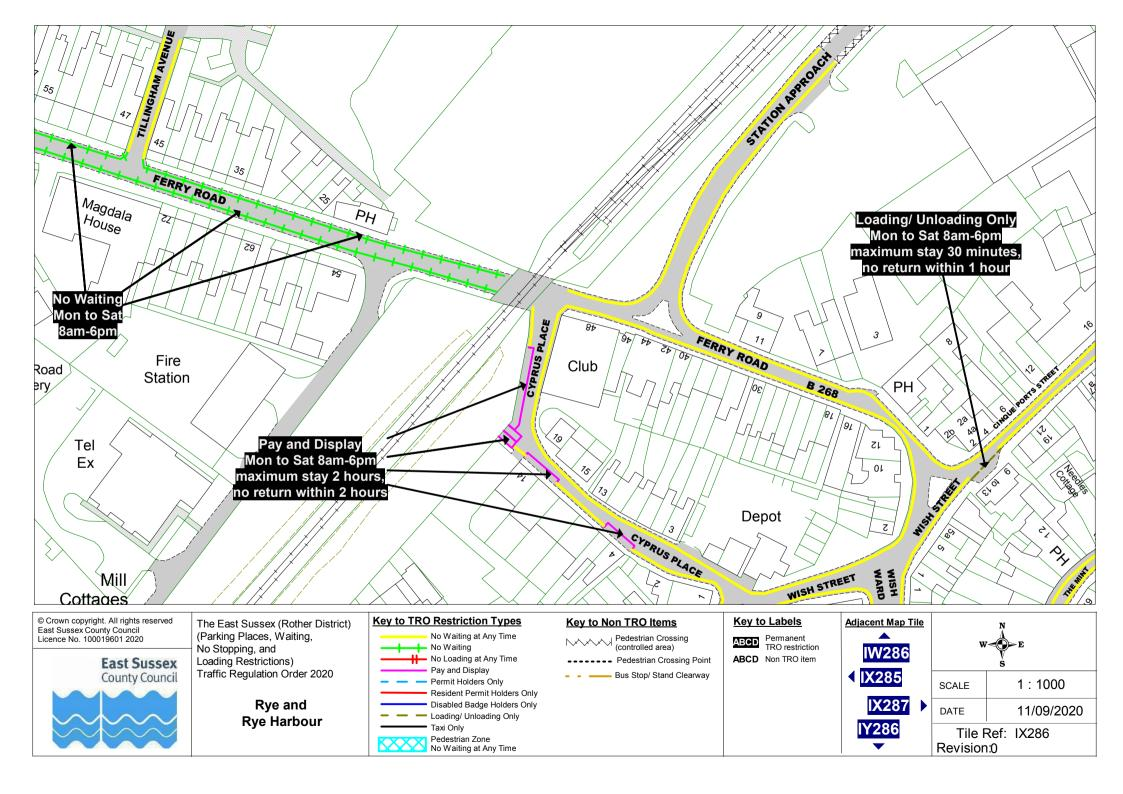


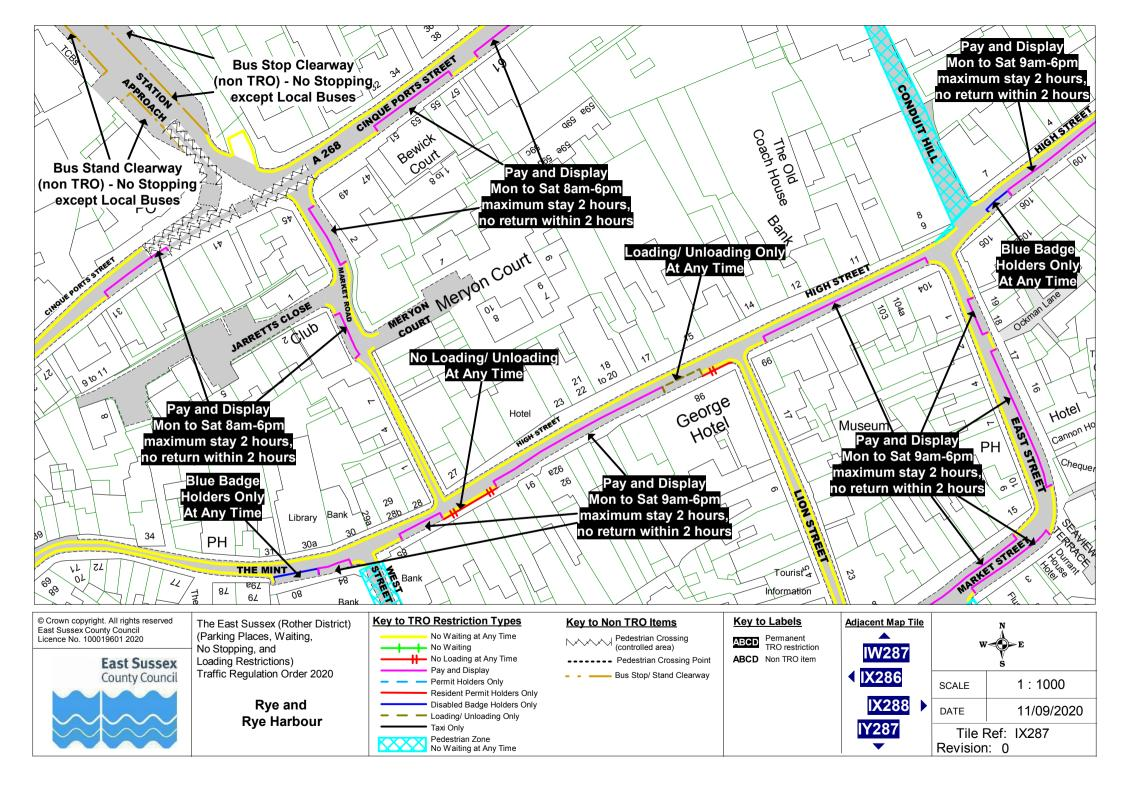


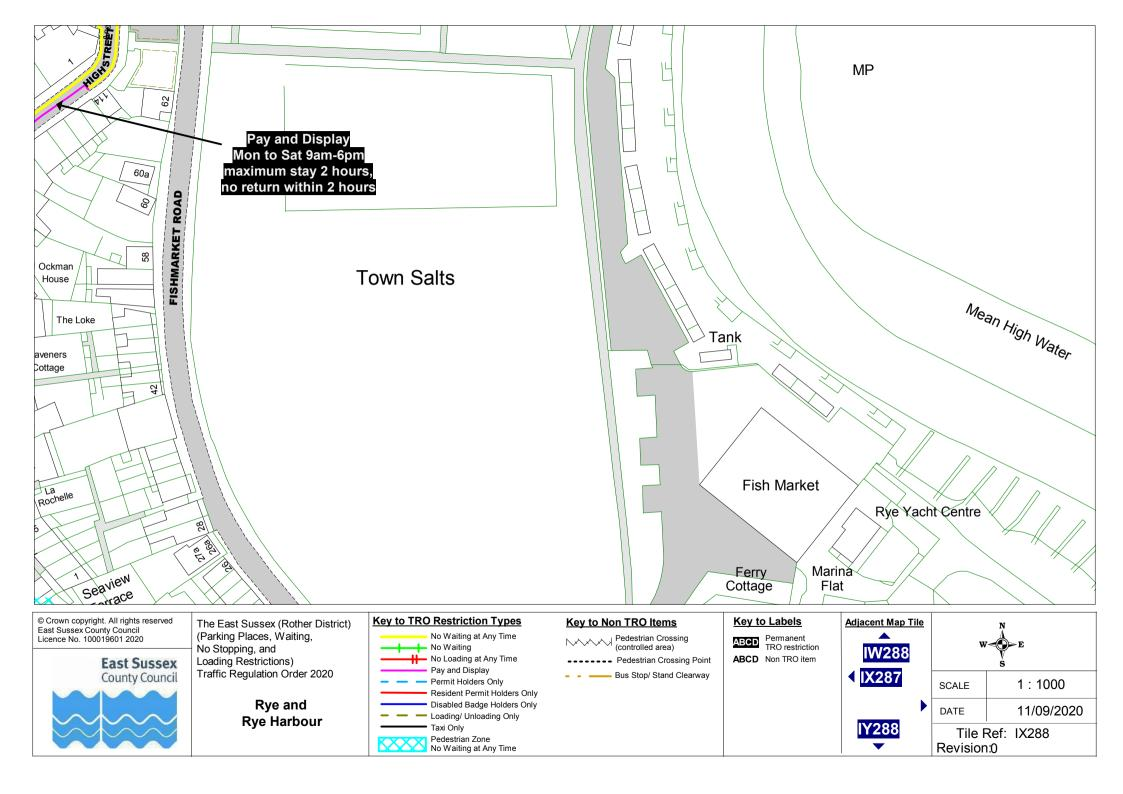


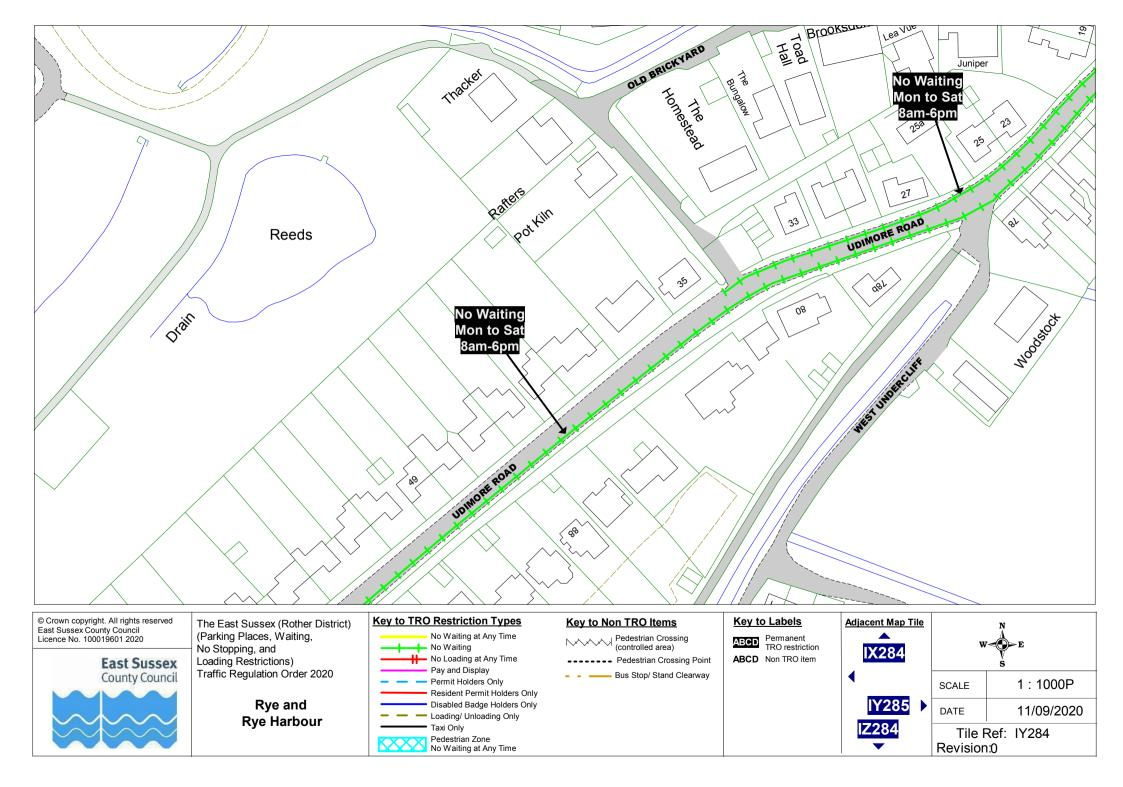


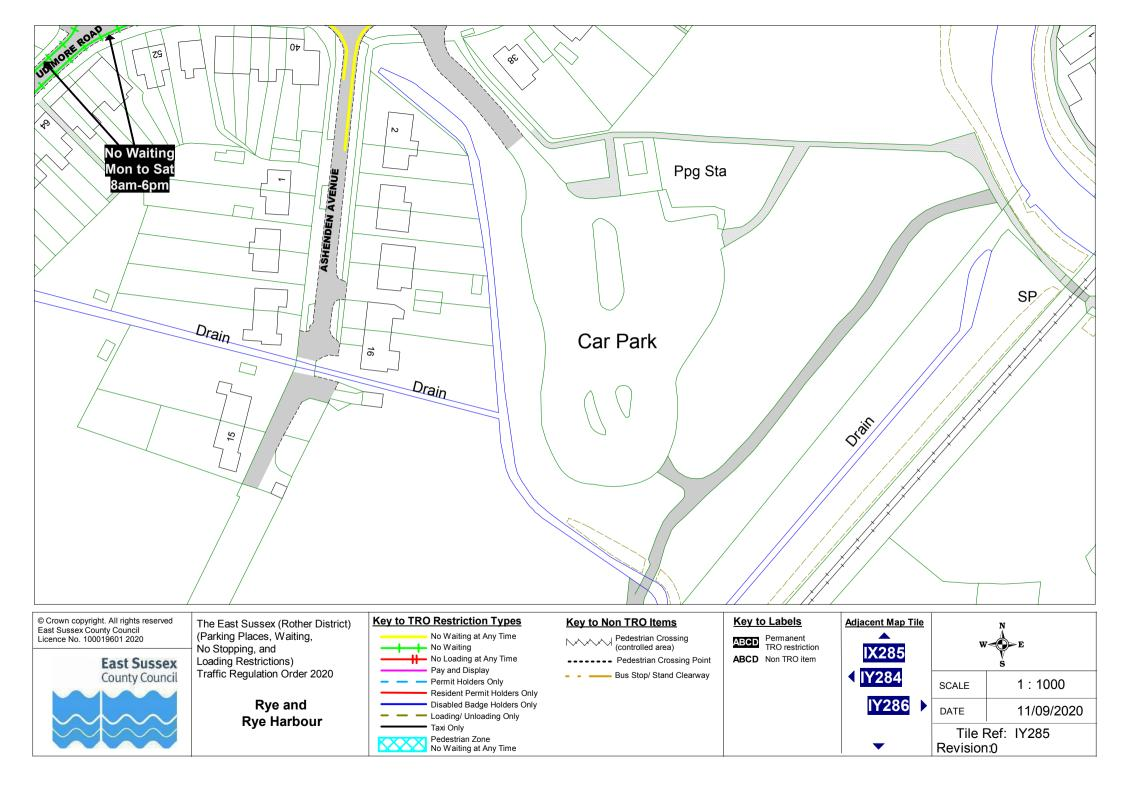


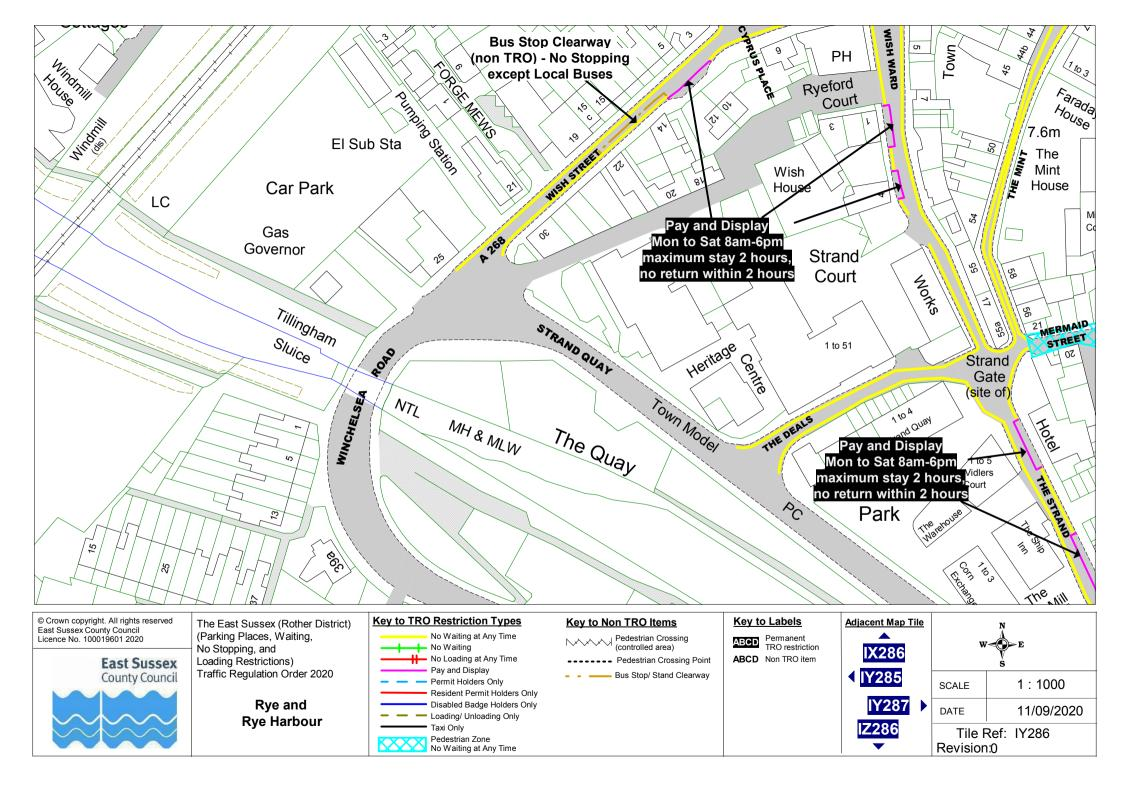


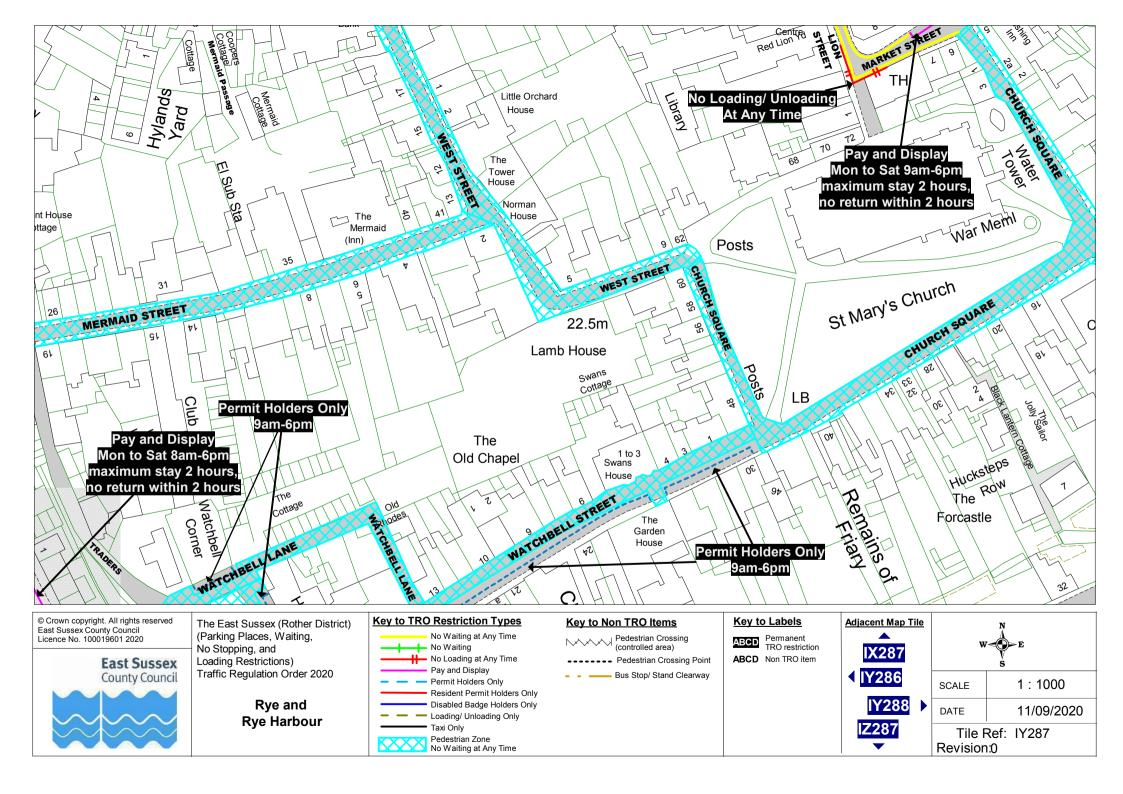


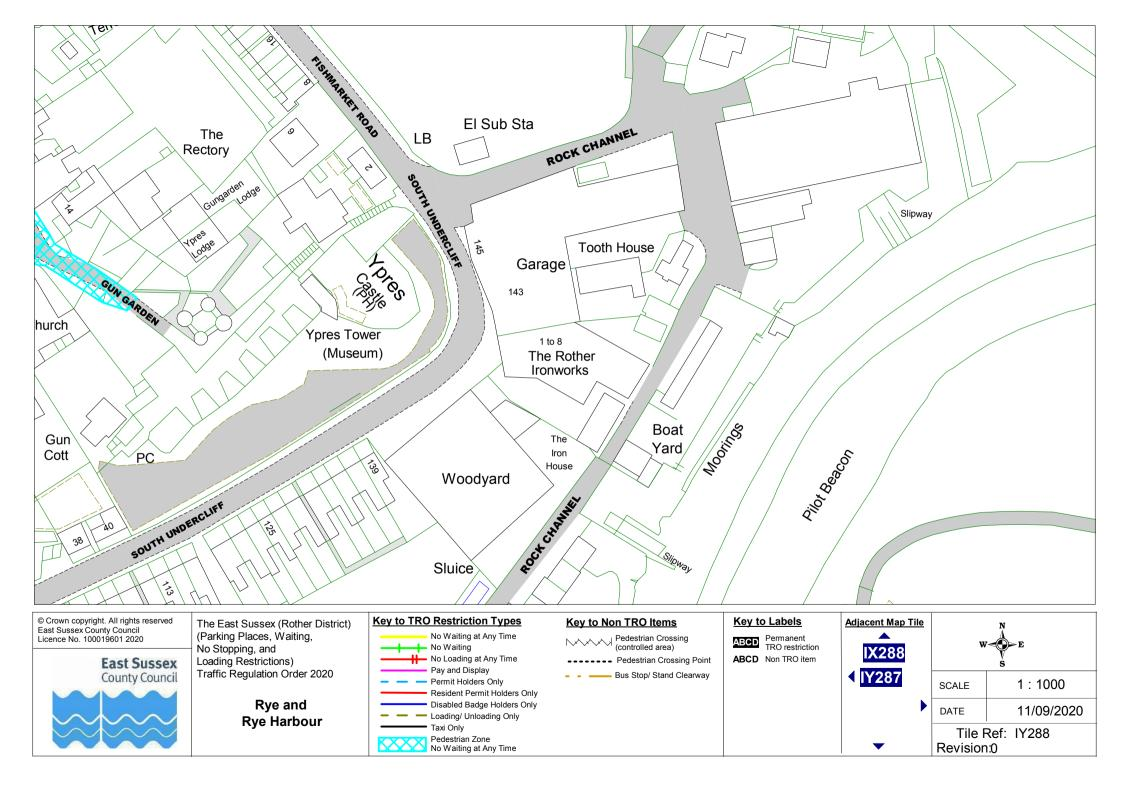


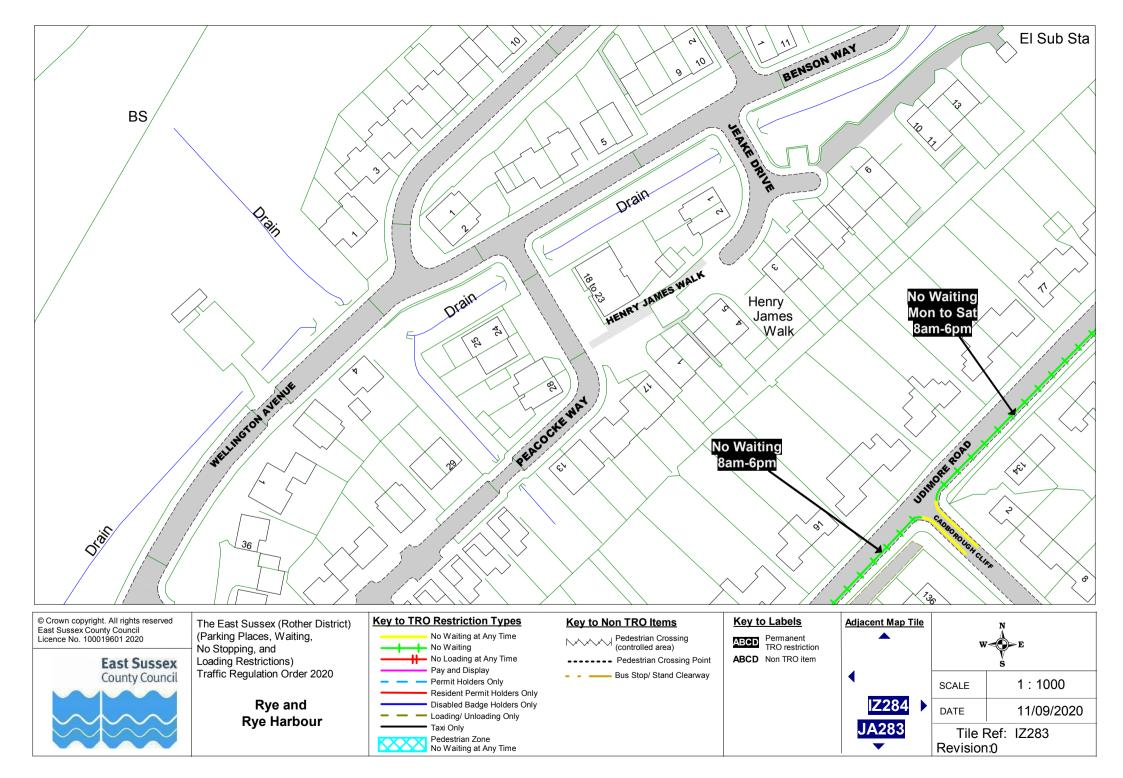


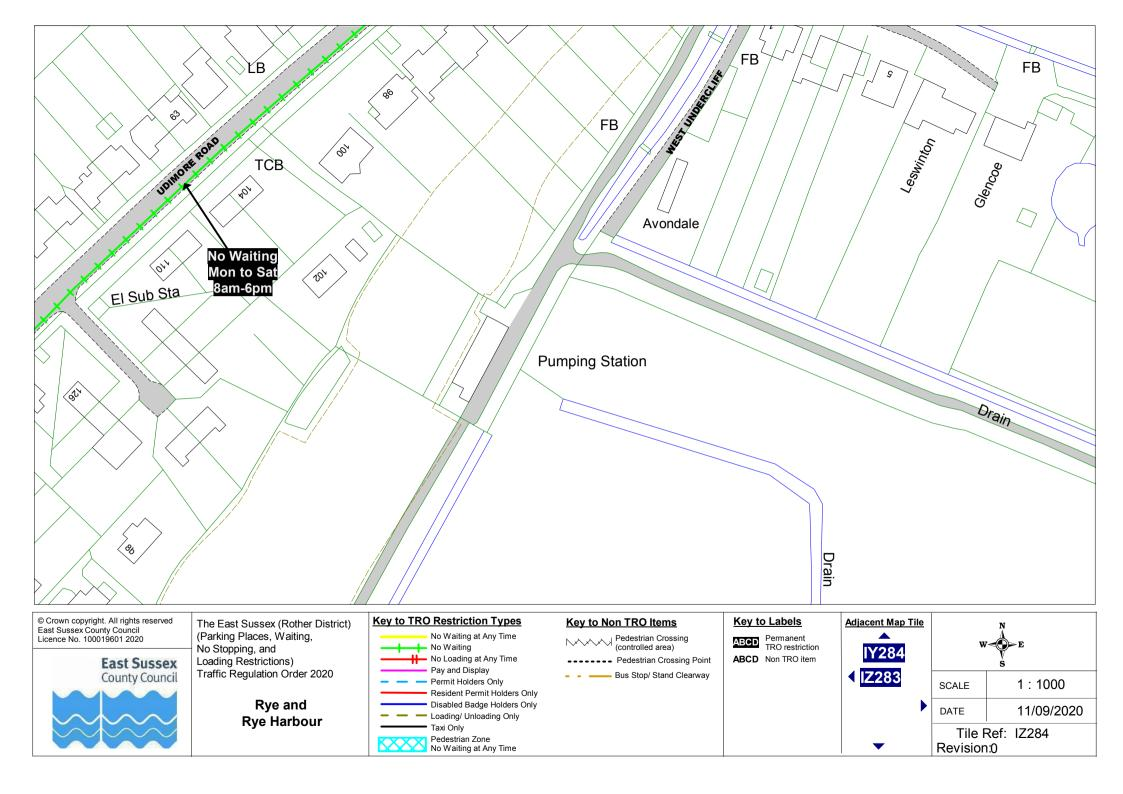


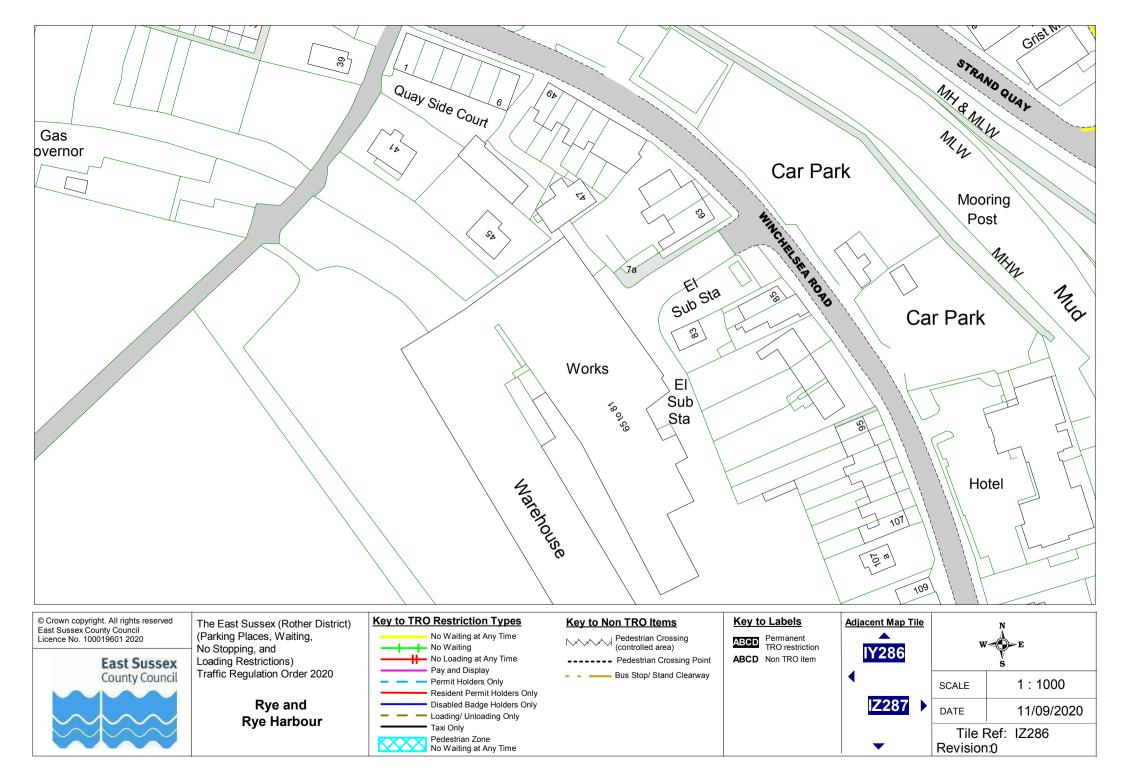


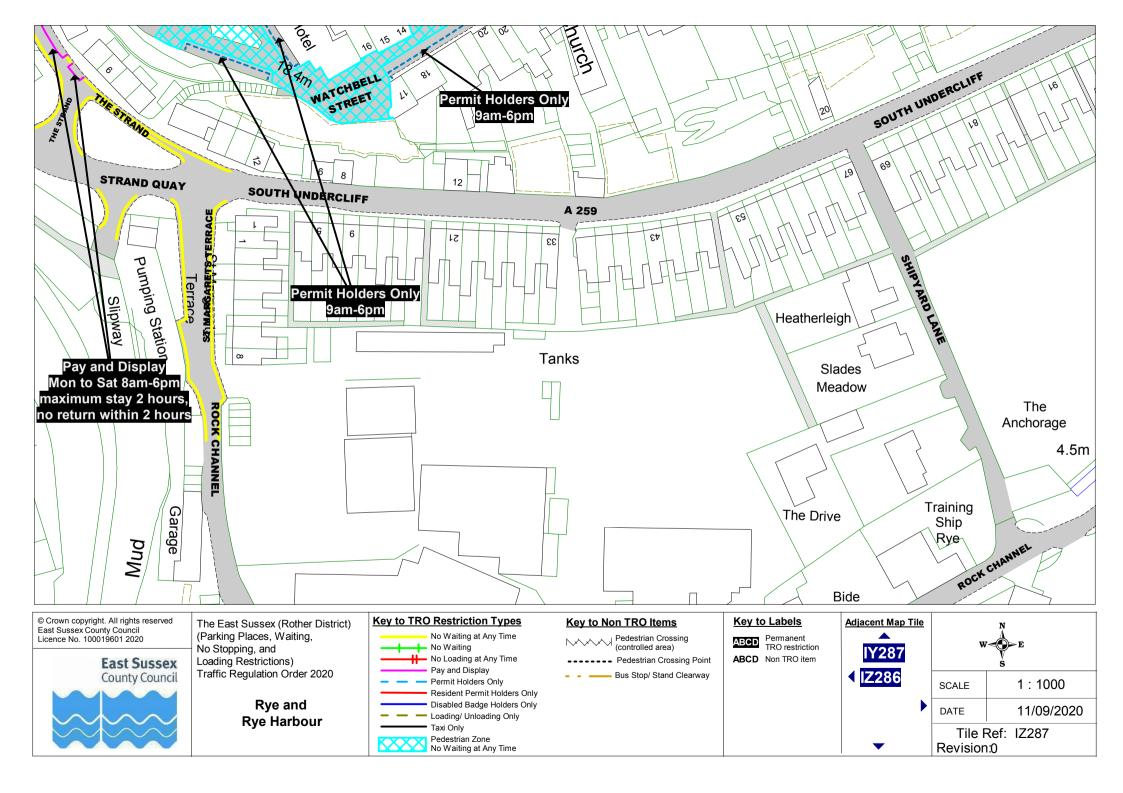


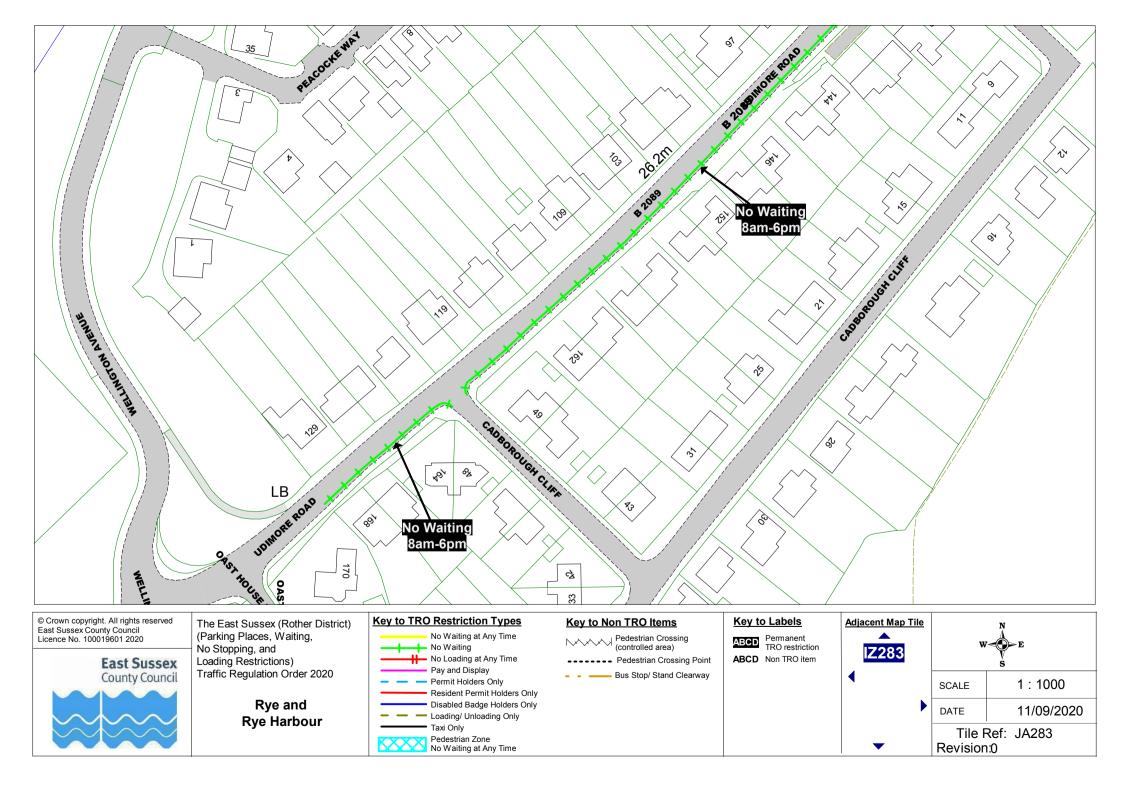


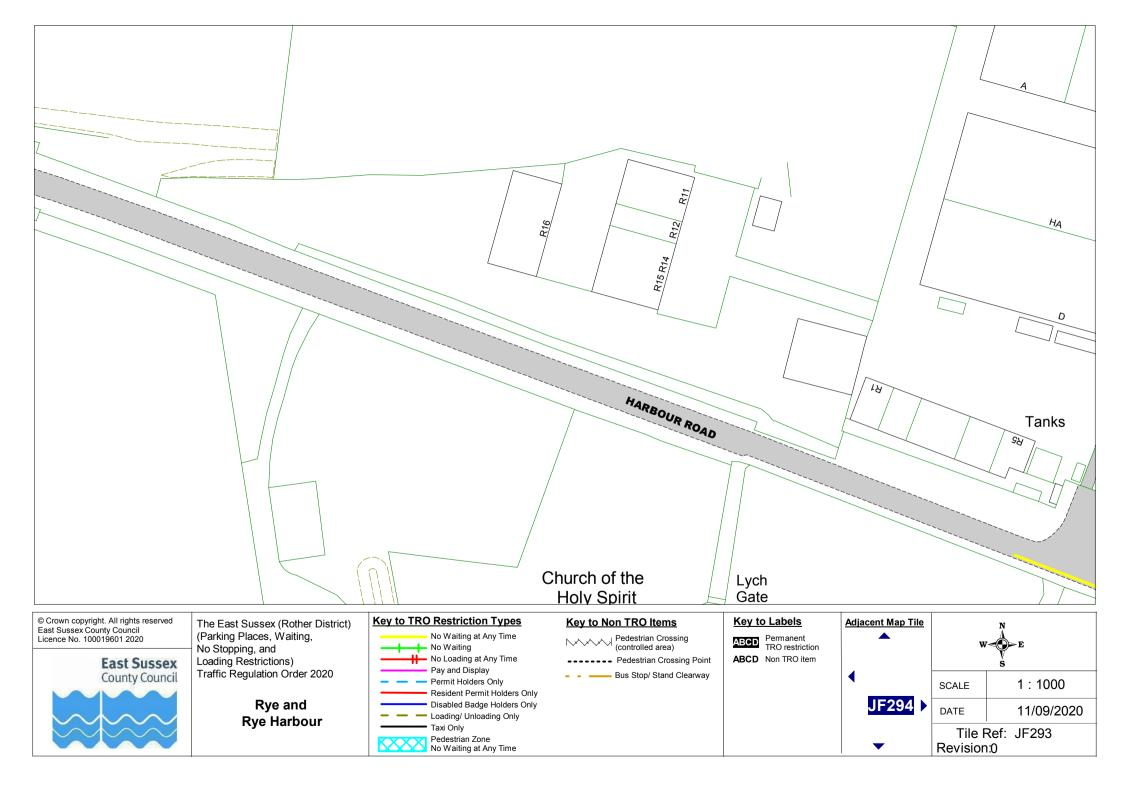


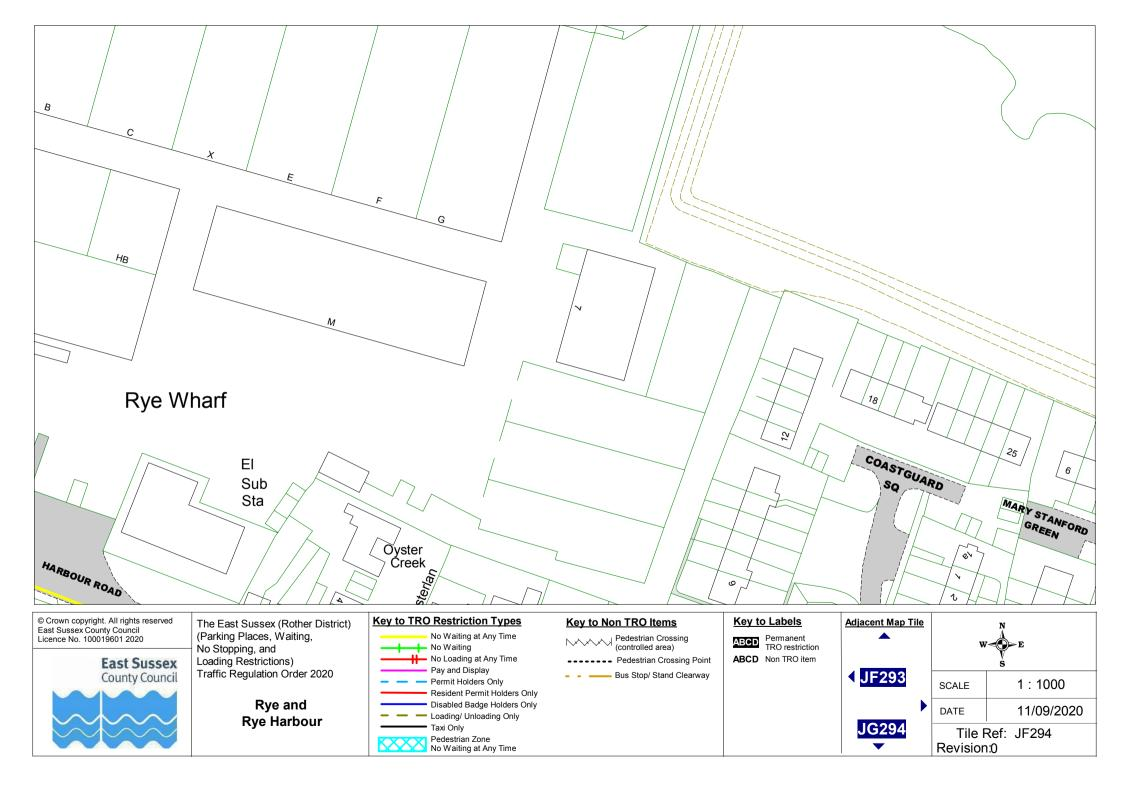


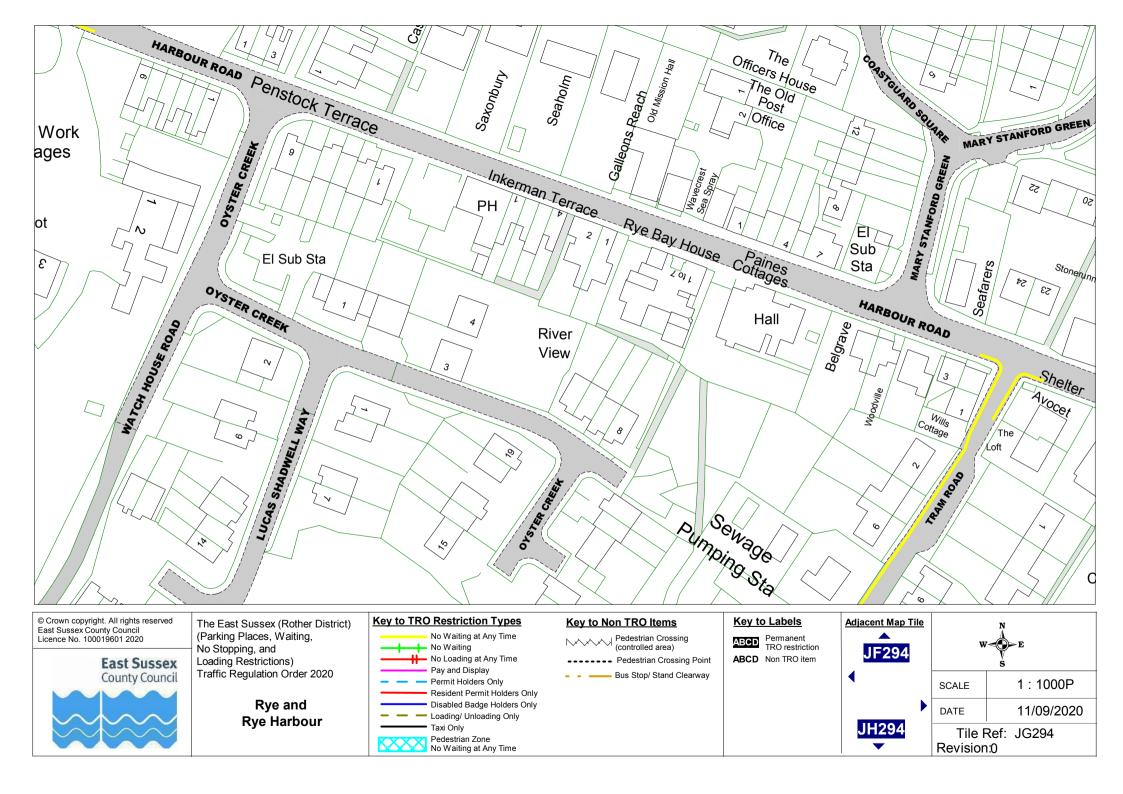


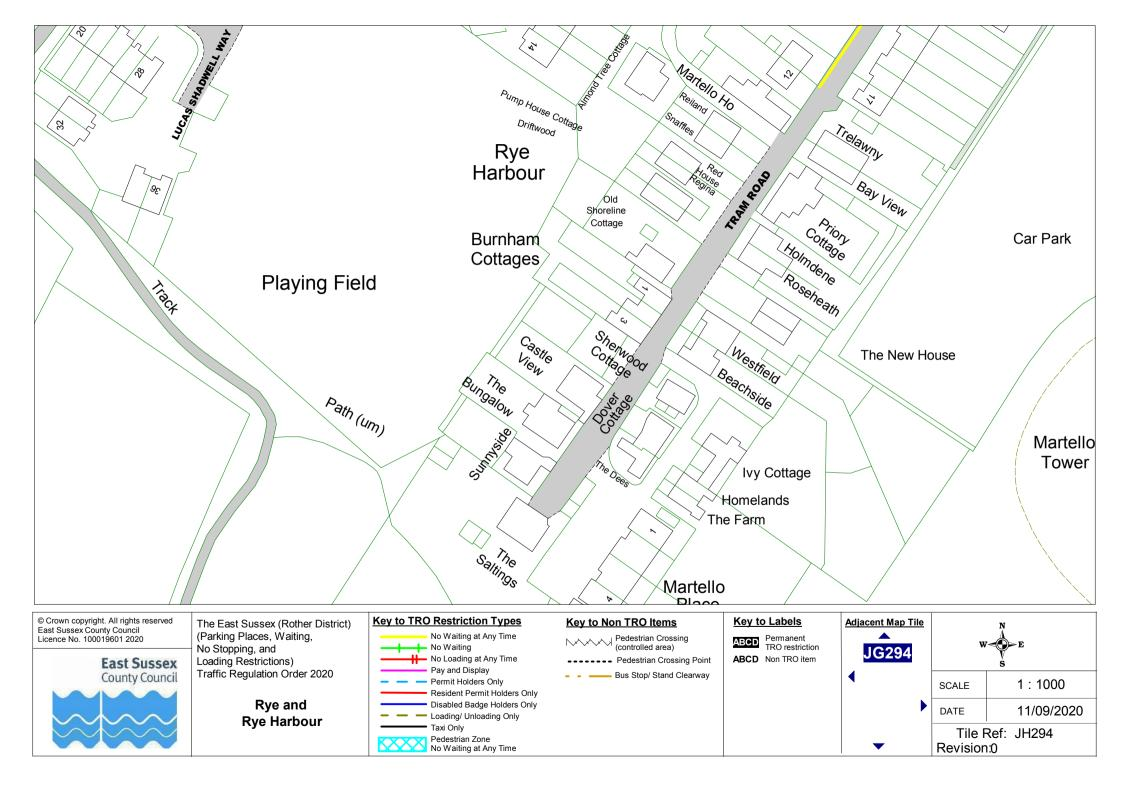


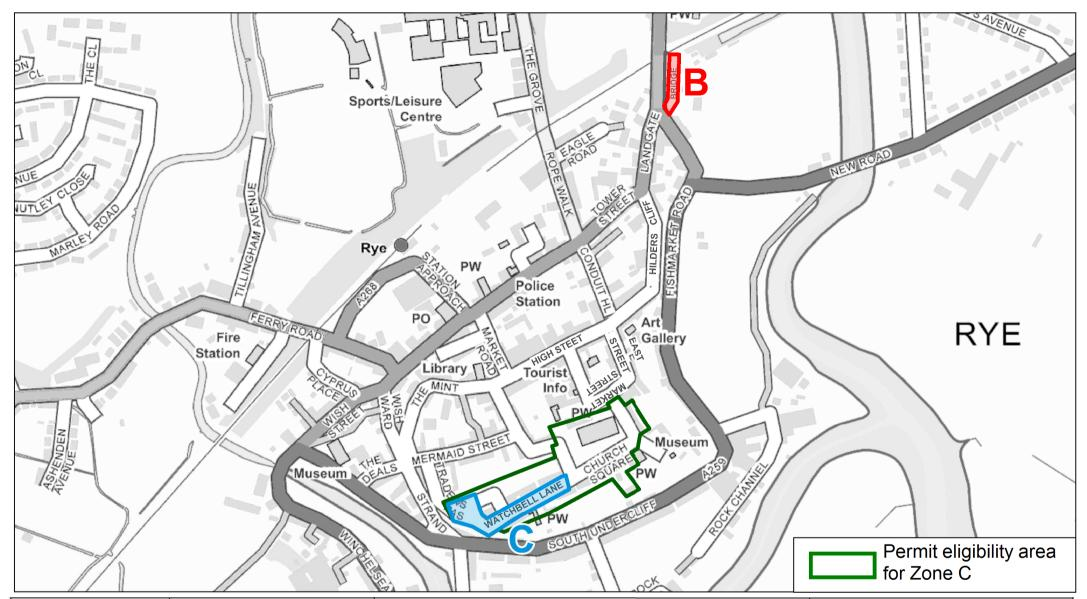




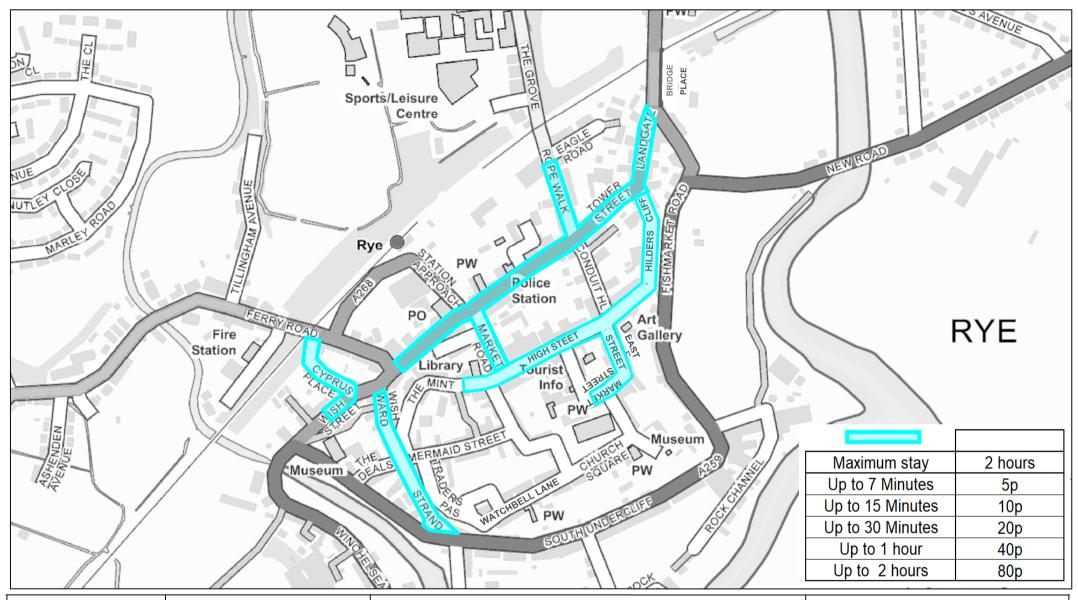




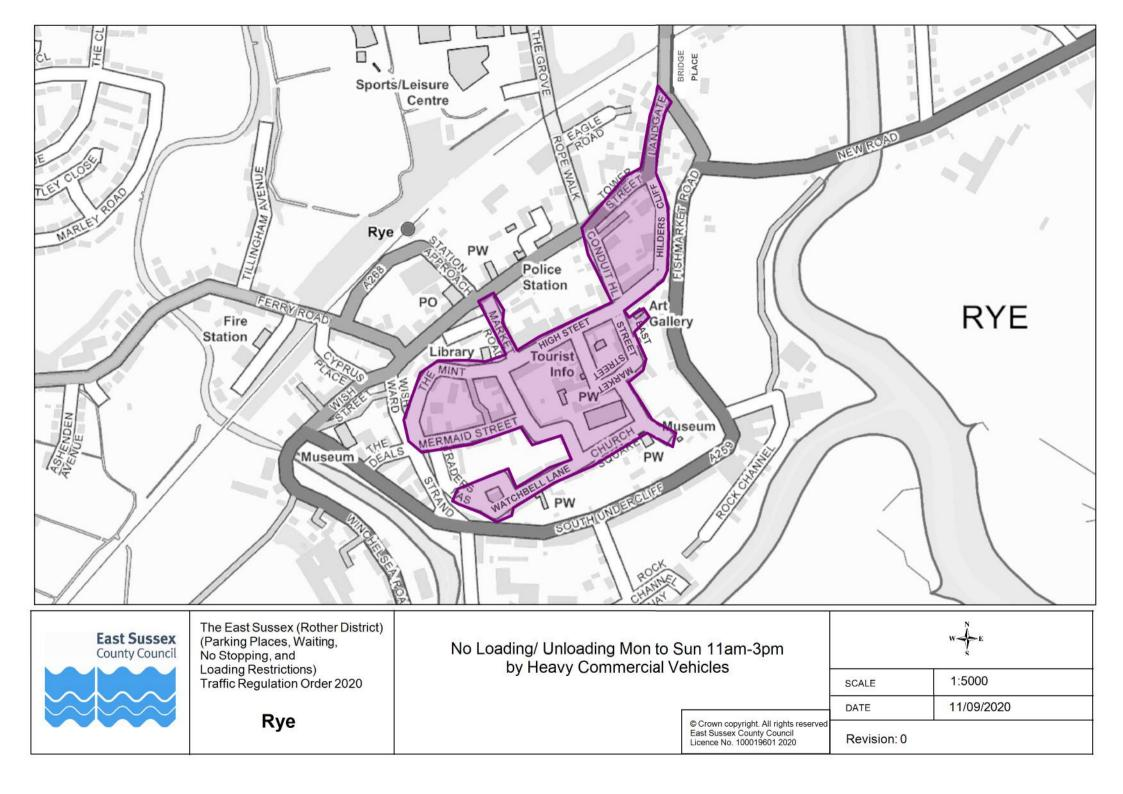


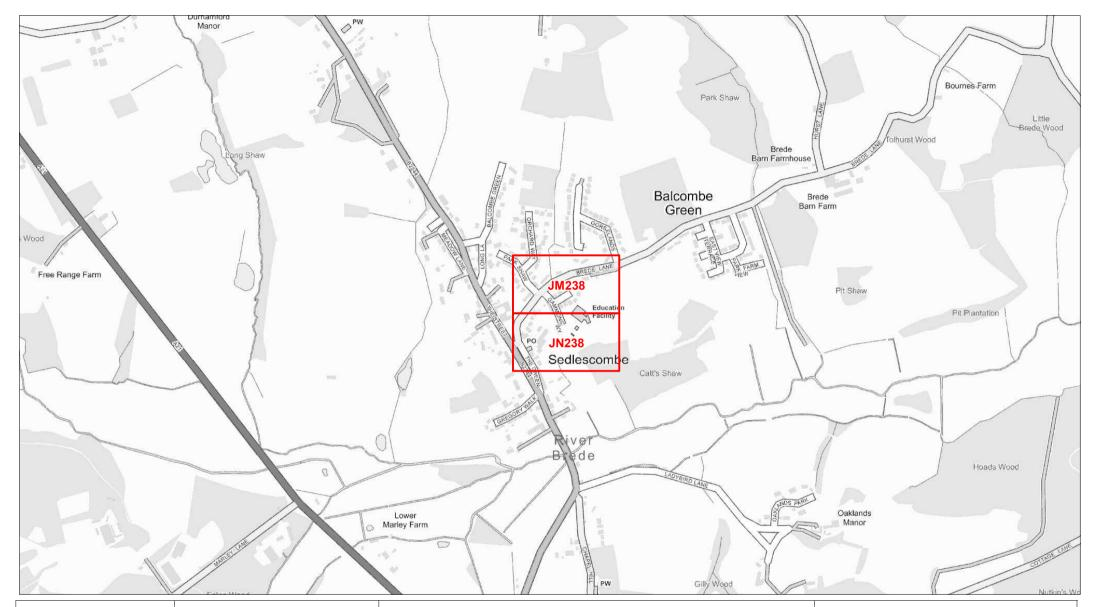


East Sussex County Council	The East Sussex (Rother District) (Parking Places, Waiting, No Stopping, and Loading Restrictions) Traffic Regulation Order 2020 Rye	Permit Zones			
				SCALE	1:5000
			© Crown copyright. All rights reserved East Sussex County Council Licence No. 100019601 2020	DATE	11/09/2020
				Tile Ref: Overview Revision: 0	

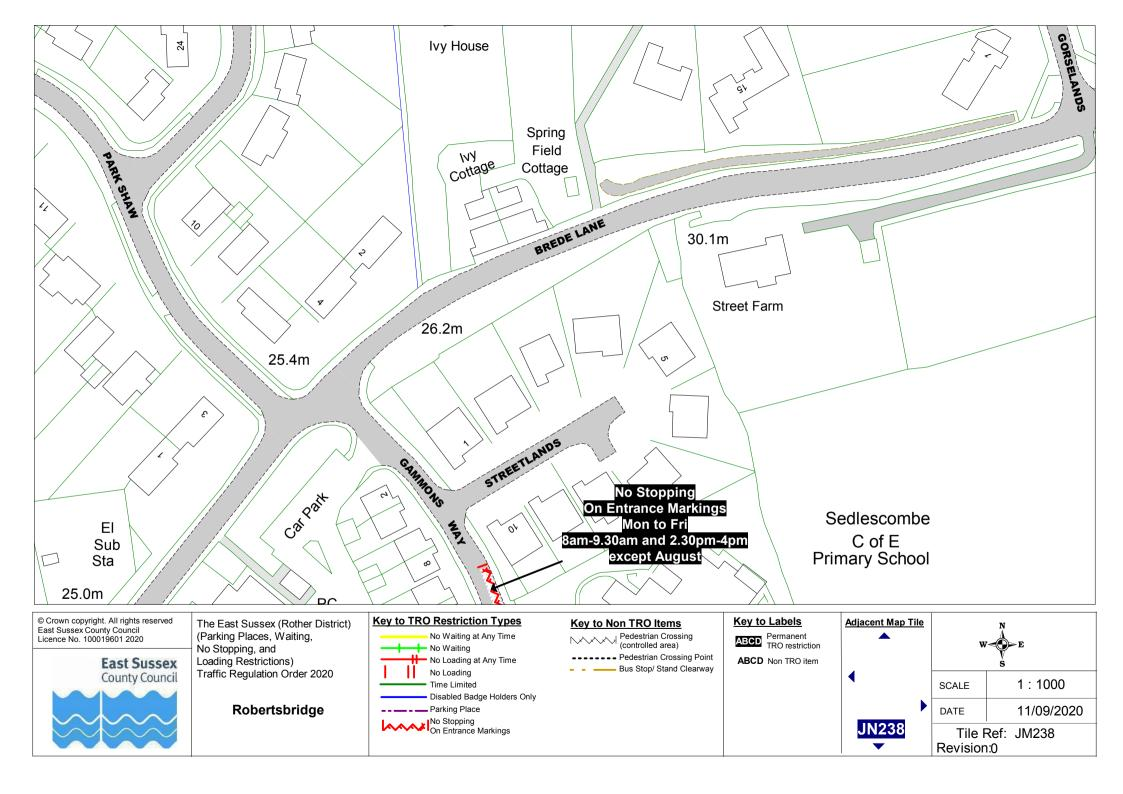


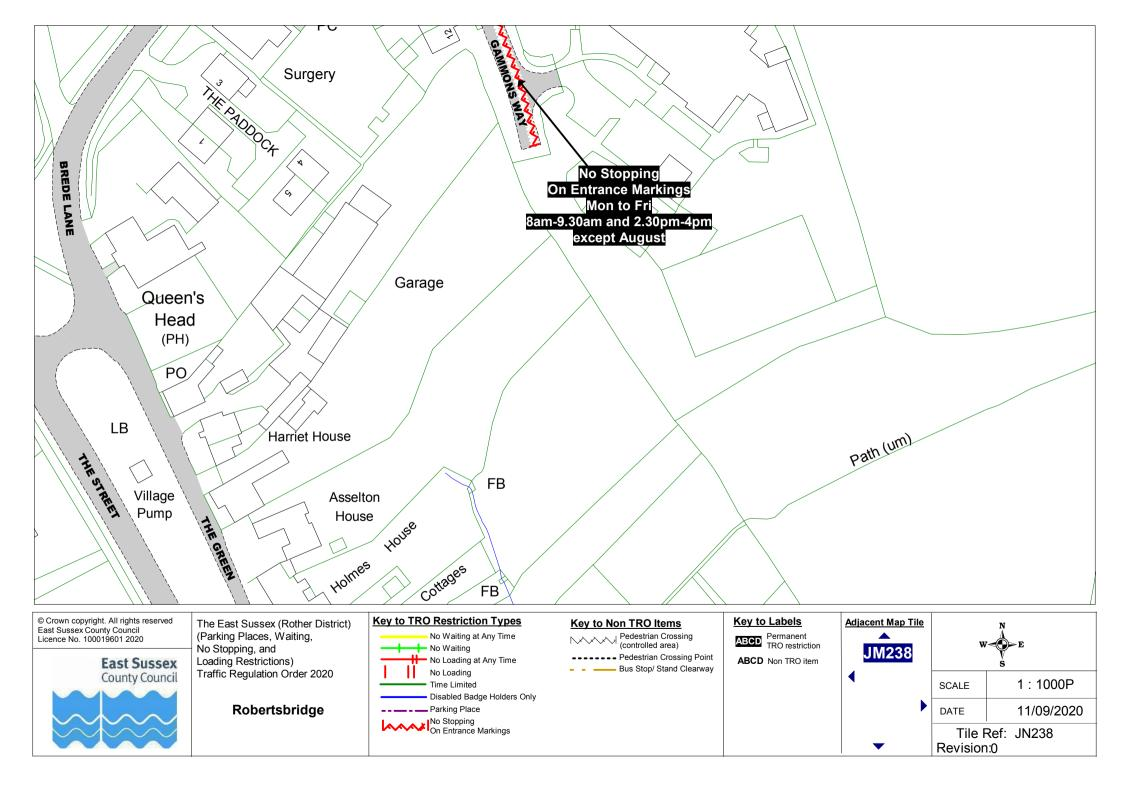
East Sussex County Council	The East Sussex (Rother District) (Parking Places, Waiting, No Stopping, and	Rye Charging Area		W E	
	Loading Restrictions) Traffic Regulation Order 2020 Rye			SCALE	1:5000
		1		DATE	11/09/2020
			© Crown copyright. All rights reserved East Sussex County Council Licence No. 100019601 2020	Tile Ref: Overview Revision: 0	





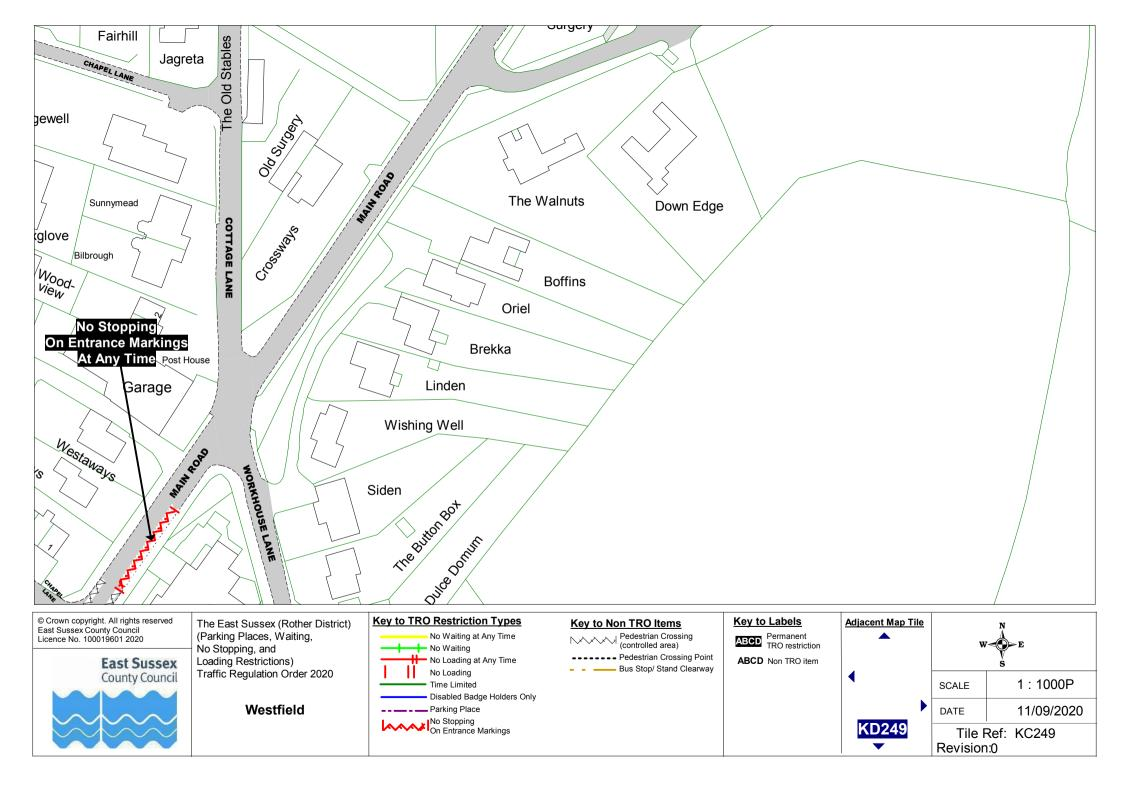
East Sussex County Council	The East Sussex (Rother District) (Parking Places, Waiting, No Stopping, and	Locations of Parking and Waiting	Restrictions		$W \overset{N}{\underset{S}{\overset{K}{\longrightarrow}}} E$
	Loading Restrictions) Traffic Regulation Order 201***	LR000 Tile Ref	-	SCALE	1:10000
	Sedlescombe			DATE	18/07/2018
	Overview		© Crown copyright. All rights reserved East Sussex County Council Licence No. 100019601 2019	Tile Ref: Overview	v Revision: 0

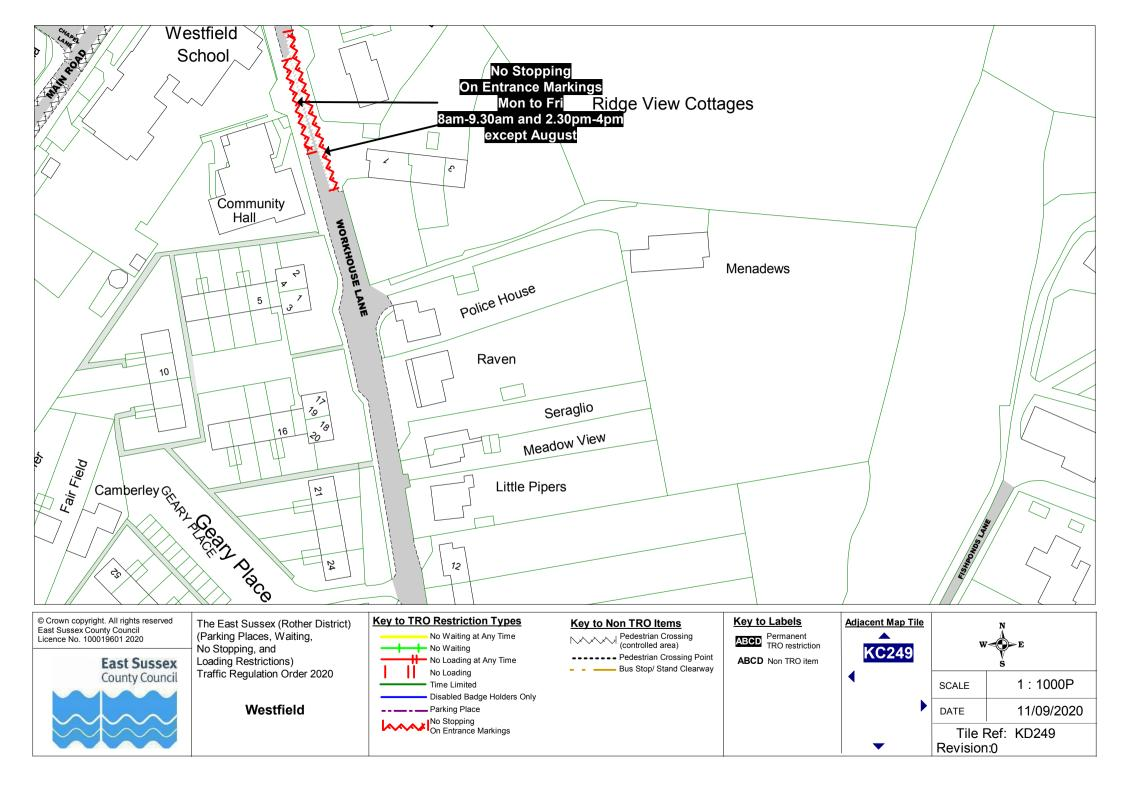


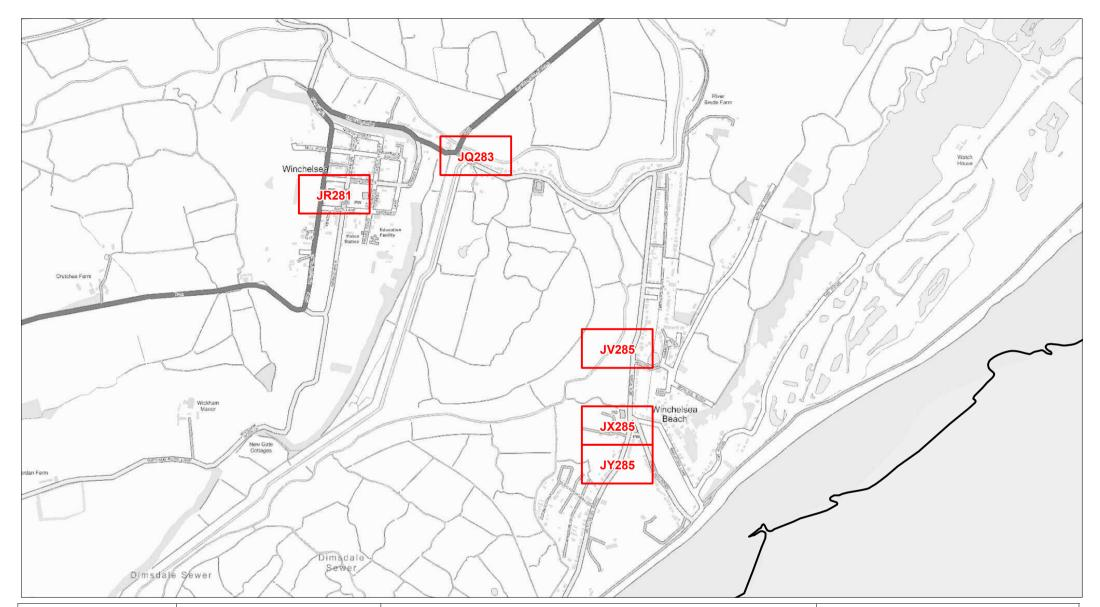




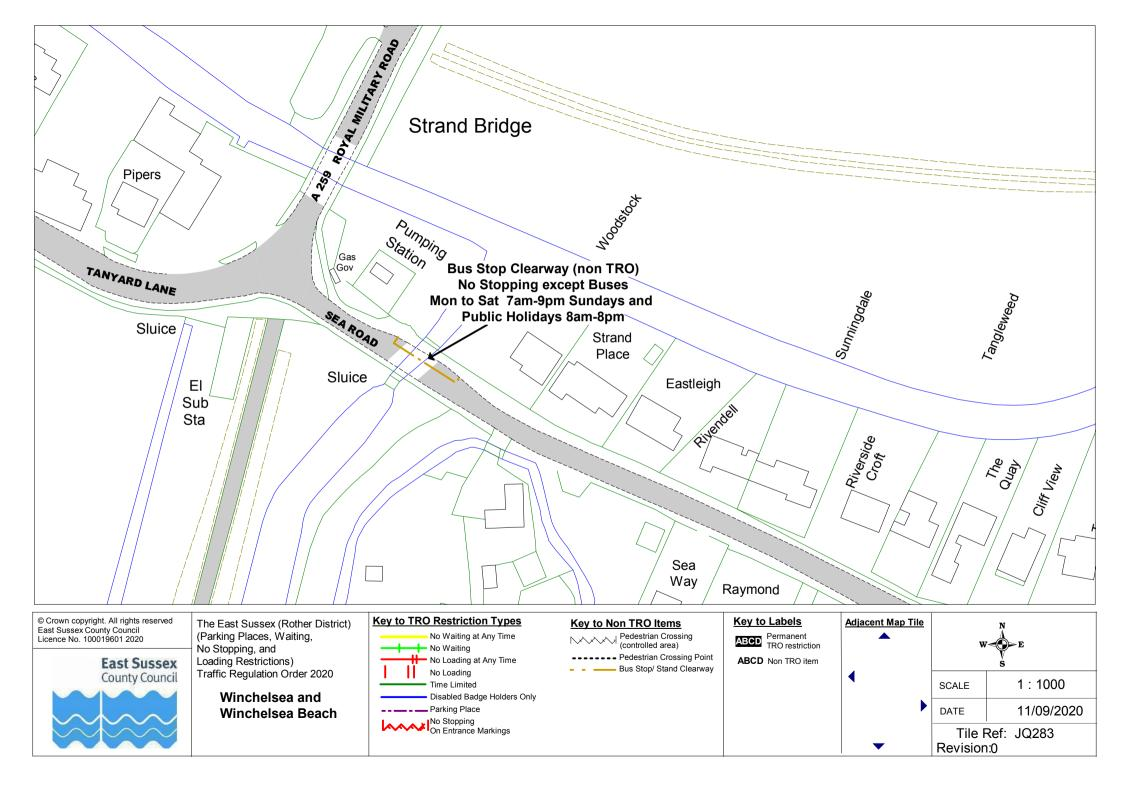


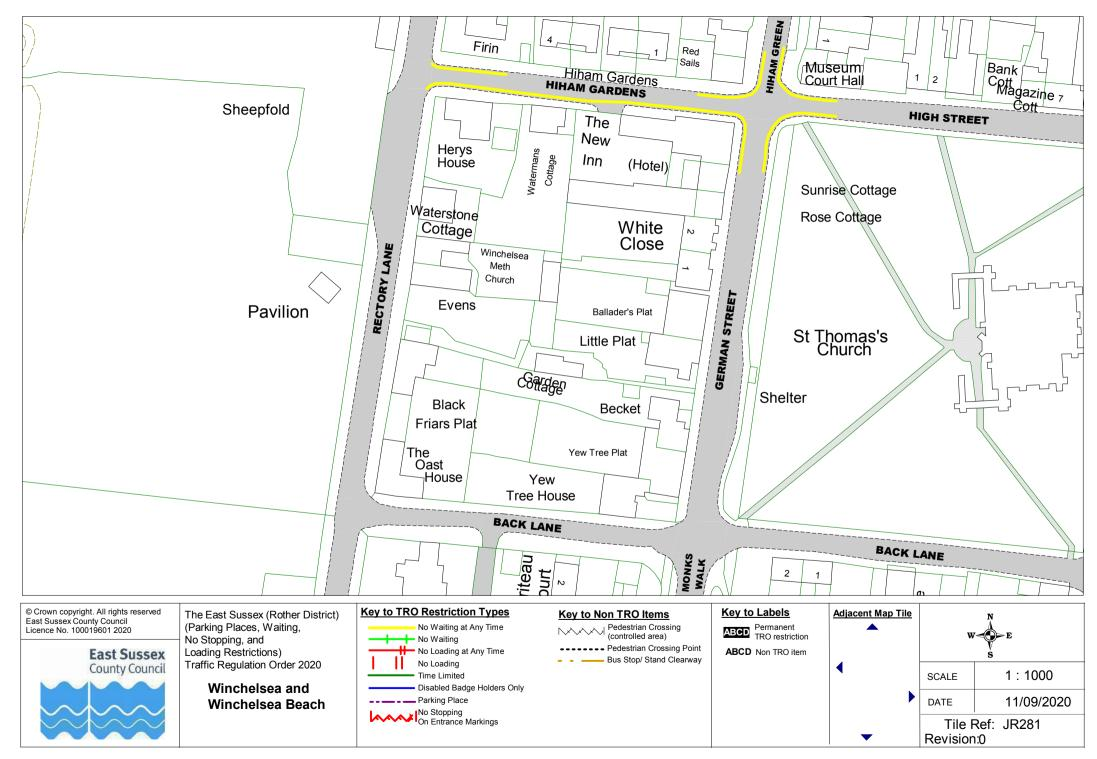


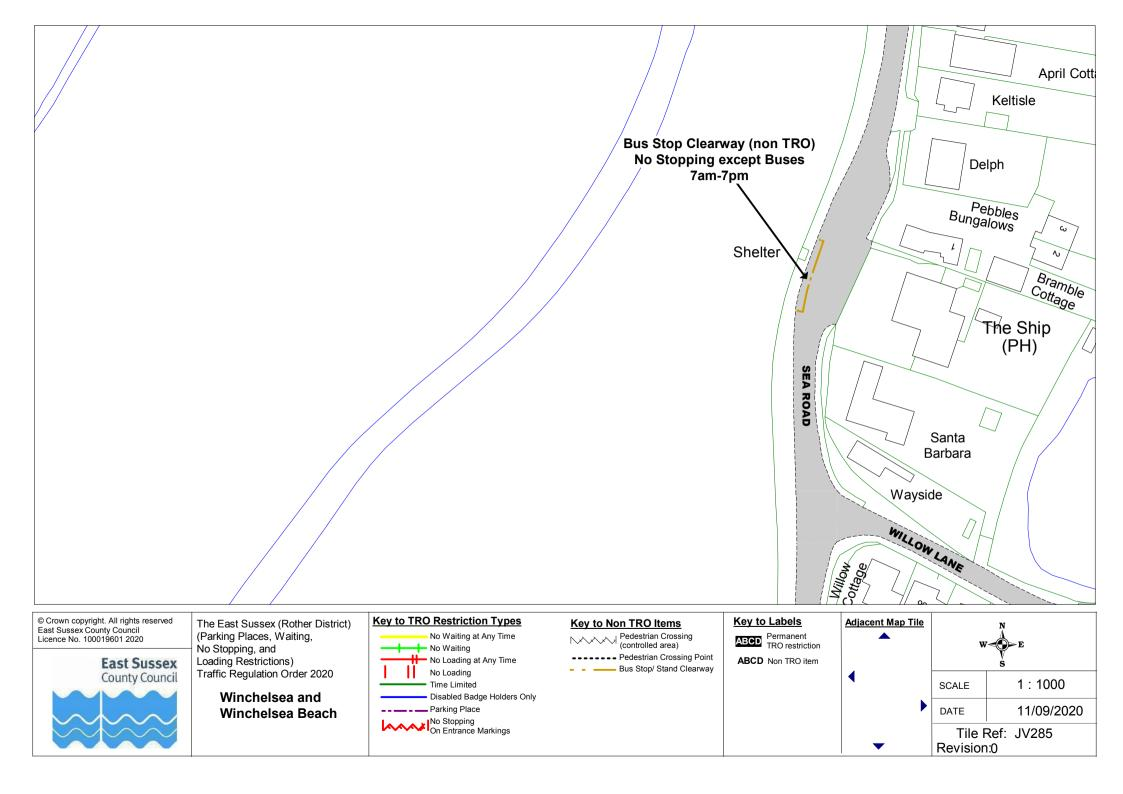


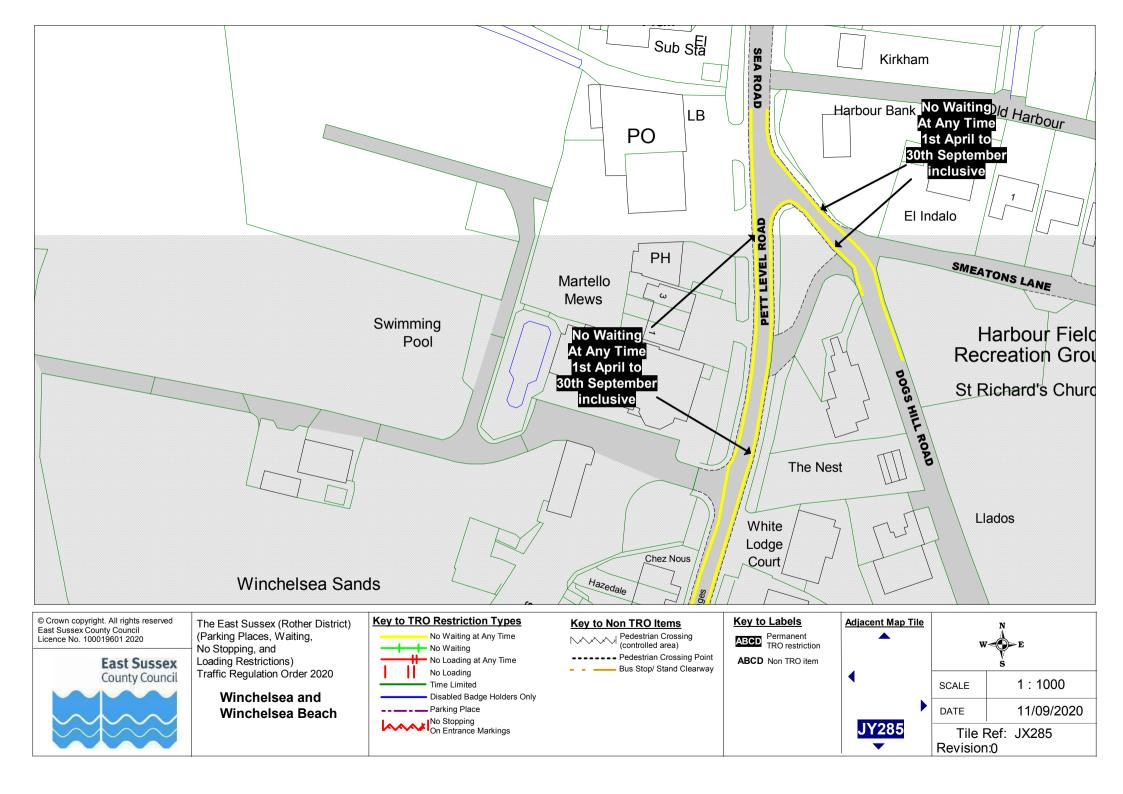


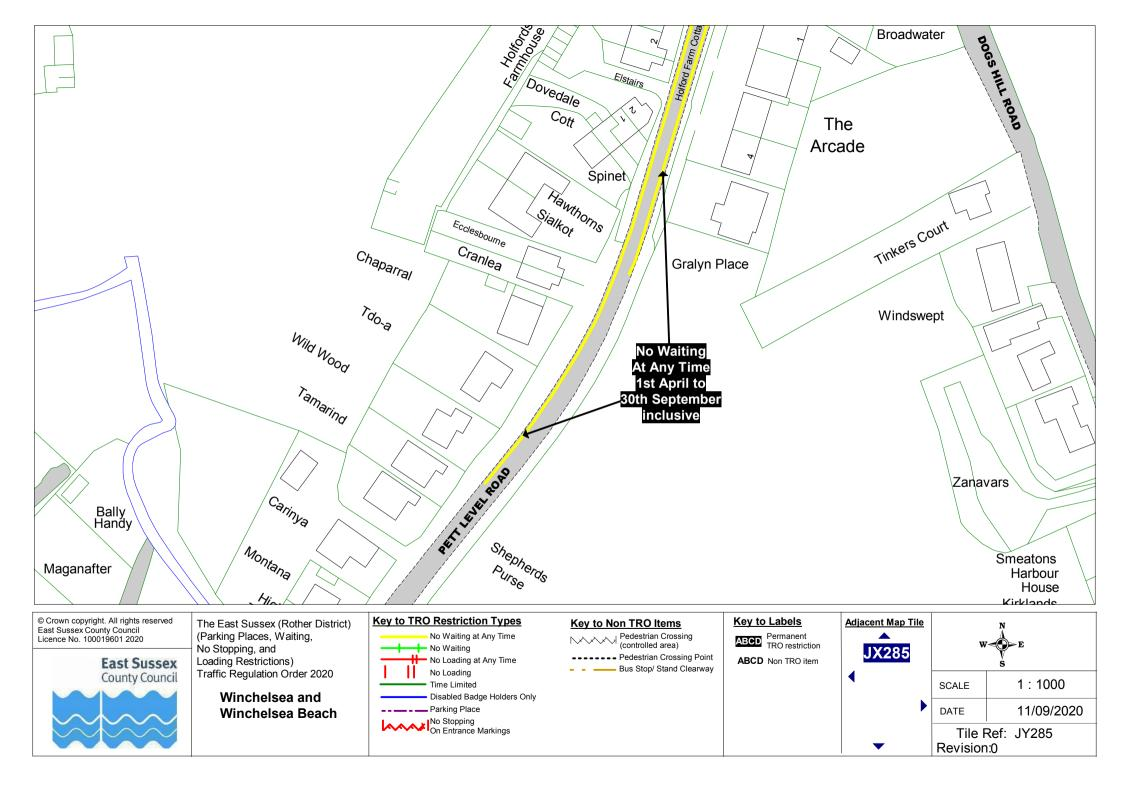
East Sussex County CouncilThe East Sussex (Rother District) (Parking Places, Waiting, No Stopping, and Loading Restrictions)		Locations of Parking and Waiting	Restrictions		W S E
	Traffic Regulation Order 201***	LR000 Tile Ref		SCALE	1:15000
	Winchelsea and			DATE	18/07/2018
	Winchelsea Beach Overview		© Crown copyright. All rights reserved East Sussex County Council Licence No. 100019601 2019	Tile Ref: Overviev	v Revision: 0











Road Name	Town	Map Tiles	Tile Ref	f (s) road	appears	in
Abbey Court	Battle	Battle	KA225	KA226		
Abbey Mews	Robertsbridge	Robertsbridge	IB222			
Abbey View	Bexhill	Bexhill Outer	LV225			
Abbey Way	Battle	Battle	KA224	KA225		
Abbots Close	Battle	Battle	KD228	KE228		
Ailsworth Lane	Rye	Rye and Rye Harbour	IV287	IV288		
Albany Road	Bexhill	Bexhill Central	ME223	MF223	MG223	
Albert Road	Bexhill	Bexhill Central	ME223	MF223	MF224	MG224
Alder Gardens	Bexhill	Bexhill Outer	LS221			
Alford Way	Bexhill	Bexhill Outer	LW227	LW228		
Alfray Road	Bexhill	Bexhill Outer	LY231			
All Saints Lane	Bexhill	Bexhill Outer	LS222	LS223		
Almonry Fields	Battle	Battle	KA221	KB221		
Amherst Road	Bexhill	Bexhill Central	MA223	MB223	MC223	
April Place	Bexhill	Bexhill Central	MC224			
Arthur Road	Bexhill	Bexhill Central	MA221			
Ashby Close	Bexhill	Bexhill Outer	LQ219			
Ashdown Road	Bexhill	Bexhill Central	MC226	MC227	MC228	
Ashenden Avenue	Rye	Rye and Rye Harbour	IX285	IY285		
Aspen Way	Bexhill	Bexhill Outer	MC213			
Asten Fields	Battle	Battle	JZ223	KA222		
Auckland Close	Bexhill	Bexhill Outer	LT224	LU224		
Back Lane	Winchelsea	Winchelsea and Winchelsea Beach	JR281			
Badger Way	Camber	Camber	JG301	JG302		
Baker Way	Camber	Camber	JG301	JG302		
Bancroft Road	Bexhill	Bexhill Outer	LY222			
Bank Road	Bexhill	Bexhill Outer	LT224			
Bankside	Rye	Rye and Rye Harbour	IV285			
Bargate Close	Bexhill	Bexhill Outer	LT223			
Barley Grattens	Netherfield	Netherfield	JI212			
Barn Field Terrace	Bexhill	Bexhill Central	MB222			

Road Name	Town	Map Tiles	Tile Ref	f (s) road	appears	in	
Barnhorn Close	Bexhill	Bexhill Outer	MB213				
Barnhorn Road	Bexhill	Bexhill Outer	MB213	MB214			
Barrack Road	Bexhill	Bexhill Outer	LY224	LZ223	LZ224		
Battle Gates	Battle	Battle	KA221	KA222			
Battle Hill	Battle	Battle	KE227	KE228	KF228		
Battle Roundabout	Battle	Battle	JZ225				
Battle Roundabout	Battle	Battle	JZ225				
Bayencourt North	Bexhill	Bexhill Outer	LY223	LZ223			
Bayencourt South	Bexhill	Bexhill Outer	LZ223				
Beacon Hill	Bexhill	Bexhill Outer	LP220				
Beaconsfield Road	Bexhill	Bexhill Outer	LX223	LX224			
Beaulieu Road	Bexhill	Bexhill Outer	MI215	MJ214	MJ215		
Bedford Avenue	Bexhill	Bexhill Central	MD226	ME226			
Beeching Close	Bexhill	Bexhill Central	MC221	MC222			
Beeching Road	Bexhill	Bexhill Central	MA222	MB222	MC221	MC222	MD221
Beeching Road	Bexhill	Bexhill Central	ME221				
Belle Hill	Bexhill	Bexhill Central	MA223	MA224			
Belle Vue	Rye	Rye and Rye Harbour	IX285				
Bellhurst Road	Robertsbridge	Robertsbridge	IC220	ID220			
Bending Crescent	Bexhill	Bexhill Outer	LX223	LY223			
Benson Way	Rye	Rye and Rye Harbour	IZ283				
Bethune Road	Bexhill	Bexhill Central	ME227				
Bexhill Road	St Leonards-On-Sea	Bexhill Outer	MA231				
Birch View	Bexhill	Bexhill Outer	LU223	LV223			
Birchington Close	Bexhill-On-Sea	Bexhill Outer	MD214	MD215			
Birk Dale	Bexhill	Bexhill Outer	MC214	MC215	MC216	MD214	
Bishops Croft	Robertsbridge	Robertsbridge	IF221	IF222			
Bishops Lane	Robertsbridge	Robertsbridge	IF221	IF222			
Bodiam Road	Bodiam	Bodiam	HR238	HS238	HT238	HU238	
Bodle Crescent	Bexhill	Bexhill Outer	LT223	LU222	LU223		
Bolebrook Road	Bexhill	Bexhill Central	MD225	MD226	ME226	MF226	

Road Name	Town	Map Tiles	Tile Ref	(s) road	appears	in	
Bowmans Drive	Battle	Battle	JW225	JX225			
Bowrey Place	Bexhill	Bexhill Outer	LZ223				
Brampton Avenue	Bexhill	Bexhill Central	MD218				
Brassey Road	Bexhill	Bexhill Central	ME225	MF225			
Brede Lane	Sedlescombe	Sedlescombe	JM238	JN238			
Brett Drive	Bexhill	Bexhill Outer	MA230				
Brick Kiln Close	Bexhill	Bexhill Outer	LU223				
Brickfield	Peasmarsh	Peasmarsh	IJ276				
Bridge Place	Rye	Rye and Rye Harbour	IV288				
Bridge Road	Bexhill	Bexhill Central	MD225				
Brockley Road	Bexhill	Bexhill Central	MG221	MH221			
Brookfield Road	Bexhill	Bexhill Central	MD227	ME227			
Buckhurst Place	Bexhill	Bexhill Central	ME223				
Buckhurst Road	Bexhill	Bexhill Central	MC224	MC225	MD224		
Burnhams	Rye	Rye and Rye Harbour	IV287	IV288			
Burnside Mews	Bexhill	Bexhill Central	MA223	MB222	MB223		
Burra Way	Rye	Rye and Rye Harbour	IZ283				
Buxton Drive	Bexhill	Bexhill Outer	LT223	LU223	LV223		
Cadborough Cliff	Rye	Rye and Rye Harbour	IZ283	JA283			
Caldbec Hill	Battle	Battle	JV226	JW225	JW226	JX225	JY225
Calgary Road	Bexhill	Bexhill Outer	LS222	LT223			
Callums Walk	Bexhill	Bexhill Outer	LY228				
Camber Close	Bexhill	Bexhill Outer	LW227	LW228			
Camber Road	Camber	Camber	JG300				
Cambridge Road	Bexhill	Bexhill Outer	LW223	LW224			
Camperdown Street	Bexhill	Bexhill Outer	LR221	LR222			
Canada Way	Bexhill	Bexhill Outer	LU222	LU223			
Cantelupe Road	Bexhill	Bexhill Central	MD226	MD227	ME225	ME226	
Cardinals Close	Bexhill	Bexhill Outer	LV229				
Castle Hill	Bodiam	Bodiam	HO237	HO238	HP238	HQ238	HR238
Castle Marsh Lane		Bodiam	HQ238				

Road Name	Town	Map Tiles	Tile Ref (s) road appears in	
Castle Road	Bodiam	Bodiam	HO237	
Chain Lane	Battle	Battle	JY224 JY225 JZ223	
Chandler Road	Bexhill	Bexhill Central	MA220	
Channel View East	Bexhill	Bexhill Central	MF224 MG224	
Channel View West	Bexhill	Bexhill Central	MG224	
Chantry Avenue	Bexhill	Bexhill Outer	LV225 LX224	
Chantry Lane	Bexhill	Bexhill Central	MA224	
Chantry Lane	Bexhill	Bexhill Outer	LZ224	
Chapel Lane	Westfield	Westfield	KC249 KD249	
Chapel Path	Bexhill	Bexhill Central	MA223	
Chapel Path	Bexhill	Bexhill Outer	LZ222 LZ223	
Chapel Walk	Bexhill	Bexhill Outer	LW228 LX228	
Chelgates	Bexhill	Bexhill Outer	MJ213	
Chelsea Close	Bexhill	Bexhill Central	MB226	
Chepbourne Road	Bexhill	Bexhill Central	MB223	
Cherry Tree Gardens	Bexhill	Bexhill Outer	LV229	
Chestnut Walk	Bexhill	Bexhill Outer	MA213 MB213 MB214	
Church Farm Close	Etchingham	Etchingham	HL213	
Church Hill Avenue	Bexhill	Bexhill Outer	MB214 MC214	
Church Lane	Etchingham	Etchingham	HL213 HM213	
Church Road	Catsfield	Catsfield	KQ218	
Church Square	Rye	Rye and Rye Harbour	IX287 IY287	
Church Street	Bexhill	Bexhill Outer	LZ225	
Church Vale Road	Bexhill	Bexhill Outer	LX224	
Cinque Ports Street	Rye	Rye and Rye Harbour	IW287 IX286 IX287	
Claremont Road	Bexhill	Bexhill Outer	LR222 LS222	
Clarence Gardens	Bexhill	Bexhill Outer	LZ227	
Claverham Close	Battle	Battle	KB221	
Clavering Walk	Bexhill	Bexhill Outer	MI212	
Claxton Road	Bexhill	Bexhill Outer	LY231	
Clevedon Road	Bexhill	Bexhill Outer	LV220	

Road Name	Town	Map Tiles	Tile Ref	f (s) road	appears	in	
Clifford Road	Bexhill	Bexhill Central	MC224	MD224			
Clinch Green Avenue	Bexhill	Bexhill Outer	LQ219				
Coastguard Square	Rye Harbour	Rye and Rye Harbour	JF294	JG294			
Colebrooke Road	Bexhill	Bexhill Central	MC221	MD221	ME221		
College Road	Bexhill	Bexhill Central	MA227				
College Road	Bexhill	Bexhill Outer	MA230				
Collington Avenue	Bexhill	Bexhill Central	MD218	MD219	MD220	ME218	ME220
Collington Avenue	Bexhill	Bexhill Central	ME221				
Collington Grove	Bexhill	Bexhill Outer	MC216				
Collington Lane East	Bexhill	Bexhill Central	MA219	MD218			
Collington Lane West	Bexhill	Bexhill Outer	MC214	MD214	MD215		
Collington Park Crescent	Bexhill	Bexhill Central	MA219	MB219			
Combe Valley Way	Bexhill	Bexhill Central	MA222				
Combe Valley Way	Bexhill	Bexhill Outer	LT224	LU223	LU224	LV223	LW223
Combe Valley Way	Bexhill	Bexhill Outer	LX223	LY222	LZ222		
Compton Close	Bexhill	Bexhill Central	MA227				
Conduit Hill	Rye	Rye and Rye Harbour	IW287	IX287			
Cooden Drive	Bexhill	Bexhill Outer	MI215	MJ213	MJ214	MK212	MK213
Cooden Sea Road	Bexhill	Bexhill Outer	MB214	MC214	MD214	MI212	MJ212
Cooden Sea Road	Bexhill	Bexhill Outer	MK212				
Cooper Drive	Bexhill	Bexhill Outer	LQ221				
Cooper Road	Rye	Rye and Rye Harbour	IW284	IX284			
Copse Road	Bexhill	Bexhill Outer	MC216				
Cornwall Road	Bexhill	Bexhill Central	ME222	MF222	MF223	MG223	
Coronation Gardens	Battle	Battle	KA230	KB229			
Cottage Lane	Westfield	Westfield	KC249				
Cranfield Road	Bexhill	Bexhill Central	MC224	MD224			
Cranleigh Close	Bexhill	Bexhill Central	MC219	MD219			
Cranston Avenue	Bexhill	Bexhill Central	MC219	MC220	MC221		
Cranston Close	Bexhill	Bexhill Central	MB219	MC219			
Crowmere Avenue	Bexhill	Bexhill Outer	LX224	LY224			

Road Name	Town	Map Tiles	Tile Ref	f (s) road	appears	in	
Crowmere Terrace	Bexhill	Bexhill Outer	LX223	LX224			
Cumberland Road	Bexhill	Bexhill Outer	LR222				
Cuthbert Close	Bexhill	Bexhill Outer	LR220				
Cyprus Place	Rye	Rye and Rye Harbour	IX286	IY286			
Daniel Way	Camber	Camber	JI303				
Darvel Down	Netherfield	Netherfield	JH212	JI212			
Darwell Close	Robertsbridge	Robertsbridge	ID222				
Darwell Hill	Netherfield	Netherfield	JI212				
Davis Close	Bexhill	Bexhill Outer	LR220				
De La Warr Mews	Bexhill	Bexhill Central	MD224				
De La Warr Parade	Bexhill	Bexhill Central	MD227	MD228	ME226	ME227	MF224
De La Warr Parade	Bexhill	Bexhill Central	MF225	MF226	MC229	MC230	MC229
De La Warr Road	Bexhill	Bexhill Central	MA226	MA227			
De La Warr Road	Bexhill	Bexhill Outer	MA230	MA231			
De Moleyns Close	Bexhill	Bexhill Central	MB225				
Deadmans Lane	Rye	Rye and Rye Harbour	IU287				
Deans Drive	Bexhill	Bexhill Outer	LV220				
Denham Way	Camber	Camber	JH302	JH303	JI302		
Denton Close	Rye	Rye and Rye Harbour	IV284	IV285			
Devonshire Road	Bexhill	Bexhill Central	ME224	MF224	MG224		
Devonshire Square	Bexhill	Bexhill Central	ME224				
Dogs Hill Road	Winchelsea Beach	Winchelsea and Winchelsea Beach	JX285	JY285			
Dorset Road	Bexhill	Bexhill Central	MA226	MB226	MC226		
Dorset Road	Bexhill	Bexhill Outer	LY227	LY228	LZ226	LZ227	
Dorset Road South	Bexhill	Bexhill Central	MC226	MD226	ME226		
Down Road	Bexhill	Bexhill Central	MA221	MA222			
Down Road	Bexhill	Bexhill Outer	LX221	LZ221			
Downlands Avenue	Bexhill	Bexhill Central	MA221	MC221			
Downlands Close	Bexhill	Bexhill Central	MC221				
Draffin Lane	Camber	Camber	JG300	JG301	JH301		
Drayton Rise	Bexhill	Bexhill Outer	MD214				

Road Name	Town	Map Tiles	Tile Ref	f (s) road	appears	in
Dukes Hill	Battle	Battle	JW225			
Dunes Avenue	Camber	Camber	JH303	JI303		
Eagle Road	Rye	Rye and Rye Harbour	IV287			
East Street	Rye	Rye and Rye Harbour	IX287			
Eastway	Bexhill	Bexhill Outer	MC214			
Eastwood Road	Bexhill	Bexhill Central	MA221	MC220		
Edinburgh Road	Bexhill	Bexhill Central	MA223			
Edinburgh Road	Bexhill	Bexhill Outer	LZ223			
Egerton Road	Bexhill	Bexhill Central	MG221	MG222	MG223	
Eider Walk	Camber	Camber	JG301	JG302		
Elm Close	Bexhill	Bexhill Outer	LS220			
Elmstead Road	Bexhill	Bexhill Outer	LY227	LZ227		
Elva Way	Bexhill	Bexhill Outer	LT224	LU223	LU224	LV223
Endwell Road	Bexhill	Bexhill Central	MD224	MD225	ME224	
Eridge Close	Bexhill	Bexhill Central	MC219	MC220		
Etchingham Road	Burwash	Burwash	HT201	HU201		
Eversley Road	Bexhill	Bexhill Central	MD224	ME224	MF224	MG224
Fair Lane	Robertsbridge	Robertsbridge	IC222	IC223		
Fairlight Close	Bexhill	Bexhill Outer	LY231			
Fairmount Road	Bexhill	Bexhill Outer	LZ226			
Falconers Drive	Battle	Battle	KB229			
Farleys Way	Peasmarsh	Peasmarsh	IJ276			
Farm Lane	Camber	Camber	JG300			
Fayre Meadow	Robertsbridge	Robertsbridge	IC222	IC223		
Ferring Close	Rye	Rye and Rye Harbour	IV284	IV285	IW284	
Ferry Road	Rye	Rye and Rye Harbour	IX285	IX286		
Firle Road	Bexhill	Bexhill Outer	MC215	MD215		
First Avenue	Bexhill	Bexhill Outer	LX229			
First Avenue	Camber	Camber	JI303	JI304		
Fishmarket Road	Rye	Rye and Rye Harbour	IV288	IW288	IX288	IY288
Fishmarket Roundabout	Rye	Rye and Rye Harbour	IW288			

Road Name	Town	Map Tiles	Tile Ref	(s) road	appears in
Fishponds Lane	Westfield	Westfield	KD249		
Forewood Lane	Crowhurst	Crowhurst	KY229		
Forge Mews	Rye	Rye and Rye Harbour	IY286		
Foxley Drive	Bexhill	Bexhill Outer	MB215		
Gainsborough Road	Bexhill	Bexhill Outer	LW227		
Galley Hill View	Bexhill	Bexhill Central	MC228		
Gammons Way	Sedlescombe	Sedlescombe	JM238	JN238	
Garden Close	Bexhill	Bexhill Central	MC225		
Garston Park	Burwash	Burwash	HU200	HU201	HV200
Gatehouse Close	Bexhill	Bexhill Outer	MJ213	MJ214	
Gatelands Drive	Bexhill	Bexhill Outer	LX221		
Geary Place	Westfield	Westfield	KD249		
George Close	Robertsbridge	Robertsbridge	ID222		
George Hill	Robertsbridge	Robertsbridge	ID222	IF222	
George Mews	Battle	Battle	KA225	KB225	
Georgian Close	Bexhill	Bexhill Outer	LY227		
German Street	Winchelsea	Winchelsea and Winchelsea Beach	JR281		
Glassenbury Drive	Bexhill	Bexhill Outer	MA230		
Gleneagles Close	Bexhill	Bexhill Central	MA227		
Glengorse	Battle	Battle	KF228	KF229	KG229
Glenleigh Avenue	Bexhill	Bexhill Outer	LV220		
Glenleigh Park Road	Bexhill	Bexhill Outer	LV220		
Glenleigh Walk	Robertsbridge	Robertsbridge	IC220	ID220	
Glenthorn Road	Bexhill	Bexhill Central	MA220	MC220	
Gloucester Avenue	Bexhill	Bexhill Outer	LY231	LZ231	
Glovers Lane	Bexhill	Bexhill Outer	LS223	LT223	
Glyne Ascent	Bexhill	Bexhill Outer	LY229		
Glyne Barn Close	Bexhill	Bexhill Outer	LY231		
Glyne Drive	Bexhill	Bexhill Outer	LY231		
Glyne Gap Roundabout	Bexhill	Bexhill Outer	MA231		
Goodwood Close	Bexhill	Bexhill Outer	LV225		

Road Name	Town	Map Tiles	Tile Ref	(s) road	appears	in	
Gorselands	Sedlescombe	Sedlescombe	JM238				
Green Lane	Bexhill	Bexhill Outer	LZ214	MA214			
Green Lane	Bodiam	Bodiam	HQ238				
Grenada Close	Bexhill	Bexhill Outer	MC215				
Gun Garden	Rye	Rye and Rye Harbour	IY287	IY288			
Gunters Lane	Bexhill	Bexhill Outer	LS220	LV220			
Ham Lane	Burwash	Burwash	HU200	HV200			
Hanover Close	Bexhill	Bexhill Outer	LY224	LZ224			
Harbour Road	Rye Harbour	Rye and Rye Harbour	JF293	JF294	JG294		
Harewood Close	Bexhill	Bexhill Central	ME219				
Harold Terrace	Battle	Battle	KE228	KF228	KF229		
Hartfield Road	Bexhill	Bexhill Outer	MJ215				
Haslam Crescent	Bexhill	Bexhill Outer	LV229	LW229	LX229		
Hastings Road	Telham	Battle	KF228	KF229			
Hastings Road	Bexhill	Bexhill Central	MA226				
Hastings Road	Bexhill	Bexhill Outer	LX228	LX229	LY227	LY229	LY231
Hastings Road	Bexhill	Bexhill Outer	LZ226	LZ231	MA231		
Hastings Road, Glyne (Ga¦ Bexhill	Bexhill Outer	MA231				
Havelock Road	Bexhill	Bexhill Outer	LV223	LV224	LW224		
Hazel Grove	Bexhill	Bexhill Outer	LS220				
Heathfield Gardens	Robertsbridge	Robertsbridge	IF221	IF222			
Henley Close	Rye	Rye and Rye Harbour	IV284				
Henry James Walk	Rye	Rye and Rye Harbour	IZ283				
Herbrand Walk	Bexhill	Bexhill Outer	MK211	MK212	ML209	ML210	ML211
Herbrand Walk	Bexhill	Bexhill Outer	MM208	MM209	MN207	MN208	
High Fords	Icklesham	Ickelsham	JX271				
High Fords Close	Icklesham	Ickelsham	JX271				
High Street	Battle	Battle	JZ225	KA225	KB225	KB226	
High Street	Bexhill	Bexhill Central	MA224				
High Street	Burwash	Burwash	HU200	HU201	HV198	HV199	HV200
High Street	Burwash	Burwash	HW198				

Road Name	Town	Map Tiles	Tile Ref	f (s) road	appears	in	
High Street	Etchingham	Etchingham	HL213	HL214	HM212	HM213	HN212
High Street	Robertsbridge	Robertsbridge	IB222	IC222	ID222		
High Street	Rye	Rye and Rye Harbour	IX287	IX288			
High Street	Winchelsea	Winchelsea and Winchelsea Beach	JR281				
Highfield Gardens	Bexhill	Bexhill Outer	LT223	LT224			
Highfields	Burwash	Burwash	HV198	HW198			
Highgrove	Battle	Battle	KA221				
Highgrove	Battle	Battle	KA221				
Hiham Gardens	Winchelsea	Winchelsea and Winchelsea Beach	JR281				
Hiham Green	Winchelsea	Winchelsea and Winchelsea Beach	JR281				
Hilders Cliff	Rye	Rye and Rye Harbour	IW288	IX288			
Hillborough Close	Bexhill	Bexhill Outer	MB214	MB215	MC215		
Hillside Road	Bexhill	Bexhill Outer	LZ222	LZ223			
Holland Avenue	Bexhill	Bexhill Outer	MB213	MC213			
Holliers Hill	Bexhill	Bexhill Outer	LU224	LV224	LW224	LX224	LY224
Holliers Hill	Bexhill	Bexhill Outer	LZ224				
Holmesdale Road	Bexhill	Bexhill Central	MC220	MD220	ME220		
Hoppers Croft Lane	Burwash	Burwash	HU200				
Hoppers Croft Lane	Burwash	Burwash	HU200				
Hornbeam Avenue	Bexhill	Bexhill Outer	LS220	LS221			
Houghton Green Lane	Playden	Houghton Green	IJ288				
Hucksteps Row	Rye	Rye and Rye Harbour	IY287				
Hunting Close	Bexhill	Bexhill Central	MA224				
Hylands Yard	Rye	Rye and Rye Harbour	IX287	IY287			
lsherwood	Battle	Battle	JZ223				
Jacobs Acre	Bexhill	Bexhill Outer	LY224				
James Walk	Bexhill	Bexhill Outer	LX228				
Jameson Mews	Bexhill	Bexhill Central	MD225	ME225			
Jameson Road	Bexhill	Bexhill Central	MD225	MD226	ME225		
Jarretts Close	Rye	Rye and Rye Harbour	IX287				
Jasmine Way	Bexhill	Bexhill Central	ME219				

Road Name	Town	Map Tiles	Tile Ref	f (s) road	appears	in
Jeake Drive	Rye	Rye and Rye Harbour	IZ283			
Jubilee Road	Bexhill	Bexhill Outer	LQ219	LR220		
Kane Hythe Road	Netherfield	Netherfield	JI212			
Kennel Lane	Bexhill	Bexhill Outer	MD214			
Kent Close	Bexhill	Bexhill Outer	LZ231			
Kent Close	Winchelsea	Winchelsea and Winchelsea Beach	JR281			
Kestrel Close	Bexhill	Bexhill Central	MA227			
King Offa Way	Bexhill	Bexhill Central	MA222	MA223	MA226	
King Offa Way	Bexhill	Bexhill Outer	LZ223	LZ224	LZ225	LZ226
Kings Avenue	Rye	Rye and Rye Harbour	IV289	IV290		
Kings Close	Bexhill	Bexhill Central	MC224			
Kingscott Close	Bexhill	Bexhill Outer	LQ221			
Kingsdale Close	Battle	Battle	KD228	KE228		
Knebworth Road	Bexhill	Bexhill Central	MA219			
Knights Meadow	Battle	Battle	KB229	KC228		
Knole Road	Bexhill	Bexhill Central	MF225			
Knowle Cotts		Bodiam	HO237			
Knowle Cotts		Bodiam	HO237			
Laburnum Gardens	Bexhill	Bexhill Outer	LW229			
Lake House Close	Bexhill	Bexhill Outer	MD215			
Lakeland Drive	Bexhill	Bexhill Outer	MD215			
Landgate	Rye	Rye and Rye Harbour	IV288	IW288		
Landgate Square	Rye	Rye and Rye Harbour	IV287	IV288		
Landsdowne Way	Bexhill	Bexhill Outer	LW227	LY227		
Langham Road	Robertsbridge	Robertsbridge	IC220	ID220		
Langton Close	Battle	Battle	KB227	KB228	KC227	
Lapwing Close	Camber	Camber	JG301			
Larkhill	Bexhill	Bexhill Central	MA224	MB223		
Lea Avenue	Rye	Rye and Rye Harbour	IV285	IW284	IW285	
Leopold Road	Bexhill	Bexhill Central	MB222	MC222		
Lewis Avenue	Bexhill	Bexhill Outer	LZ231	MA231		

Road Name	Town	Map Tiles	Tile Ref	f (s) road	appears	in	
Linden Road	Bexhill	Bexhill Central	ME223	MF223	MG223		
Links Drive	Bexhill	Bexhill Central	MB226				
Links Way	Camber	Camber	JG301	JG302	JH301		
Linley Close	Bexhill	Bexhill Central	MC225	MC226			
Linnet Lane	Camber	Camber	JG301				
Lion Street	Rye	Rye and Rye Harbour	IX287	IY287			
Lionel Road	Bexhill	Bexhill Central	MD227	ME226	ME227		
Little Common Road	Bexhill	Bexhill Central	MA219	MA220	MA221	MA222	
Little Common Road	Bexhill	Bexhill Outer	MB214	MB215			
Little Common Roundab	oı Bexhill	Bexhill Outer	MB214				
London Road	Battle	Battle	JW225	JX225	JY225	JZ225	
London Road	Bexhill	Bexhill Central	MA222	MB222	MB223	MC223	
London Road	Bexhill	Bexhill Outer	LU223	LU224	LV223	LW223	LX223
London Road	Bexhill	Bexhill Outer	LY222	LY223	LZ222		
Love Lane	Rye	Rye and Rye Harbour	IU287				
Lower Lake	Battle	Battle	KC227	KD227	KE227		
Lucas Shadwell Way	Rye Harbour	Rye and Rye Harbour	JG294	JH294			
Lydd Road	Camber	Camber	JH302	JH303	JI302	JI303	JI304
Lydd Road	Camber	Camber	JJ304	JJ305	JK305	JM310	JM311
Lydd Road	Camber	Camber	JM312				
Maberley Road	Bexhill	Bexhill Outer	LU224	LV224			
Magdalen Road	Bexhill	Bexhill Central	MC226	MD225	MD226		
Main Road	lcklesham	Ickelsham	JX271				
Main Road	Westfield	Westfield	KC249	KD249			
Main Street	Peasmarsh	Peasmarsh	IJ276				
Manor Close	Icklesham	lckelsham	JX271				
Manor Road	Bexhill	Bexhill Central	MA226	MB226	MC225	MC226	MD225
Mansell Close	Bexhill	Bexhill Outer	MD214				
Marchants Drive	Camber	Camber	JH303	JI303			
Marina	Bexhill	Bexhill Central	MF224	MG223	MG224		
Marina Arcade	Bexhill	Bexhill Central	MG224				

Road Name	Town	Map Tiles	Tile Ref	f (s) road	appears	in	
Marina Court Avenue	Bexhill	Bexhill Central	MG223	MG224			
Market Place	Rye	Rye and Rye Harbour	IW287				
Market Road	Battle	Battle	JZ224	JZ225	KA224		
Market Road	Rye	Rye and Rye Harbour	IX287				
Market Square	Battle	Battle	JZ225				
Market Square	Battle	Battle	JZ225				
Market Street	Rye	Rye and Rye Harbour	IX287	IY287			
Marley Close	Battle	Battle	KB229				
Marley Gardens	Battle	Battle	KA230	KB229			
Marley Lane	Battle	Battle	KA230	KB228	KB229	KC227	KC228
Marley Rise	Battle	Battle	KB229				
Marley Road	Rye	Rye and Rye Harbour	IV285	IW284	IW285		
Marsh Way	Camber	Camber	JG302				
Martlets	Bexhill	Bexhill Central	MA227				
Mary Stanford Green	Rye Harbour	Rye and Rye Harbour	JF294	JG294			
Mason Road	Rye	Rye and Rye Harbour	IW284	IX284	IX285	IY285	
Mayfair Mews	Bexhill	Bexhill Outer	LX223				
Mayfield Way	Bexhill	Bexhill Outer	LY227				
Mayo Lane	Bexhill	Bexhill Outer	LP220				
Mayo Rise	Bexhill	Bexhill Outer	LP220				
Maytree Gardens	Bexhill	Bexhill Outer	LW229				
Meads Avenue	Bexhill	Bexhill Outer	MC213	MD214			
Meads Road	Bexhill	Bexhill Outer	MC213	MC214			
Mephams Terrace	Bexhill	Bexhill Outer	LW223	LW224			
Mermaid Passage	Rye	Rye and Rye Harbour	IX287	IY287			
Mermaid Street	Rye	Rye and Rye Harbour	IY286	IY287			
Meryon Court	Rye	Rye and Rye Harbour	IX287				
Mews Court	-	Bexhill Central	MA222				
Middle Close	Netherfield	Netherfield	JH212				
Middlesex Road	Bexhill	Bexhill Central	ME225	MF225	MF226		
			IU288				

Road Name	Town	Map Tiles	Tile Ref	f (s) road	appears	in	
Mill Rise	Robertsbridge	Robertsbridge	ID220				
Mill View Road	Bexhill	Bexhill Outer	LS222				
Mill Wood Road	Bexhill	Bexhill Outer	LP220				
Milland Close	Bexhill	Bexhill Outer	LW228				
Millfield Rise	Bexhill	Bexhill Central	MA223	MB223			
Minsted Square	Bexhill	Bexhill Outer	MJ213				
Mitre Way	Battle	Battle	KD228				
Mitre Way	Battle	Battle	KD228				
Mitten Road	Bexhill	Bexhill Central	MB223	MC223			
Monks Walk	Winchelsea	Winchelsea and Winchelsea Beach	JR281				
Morgan Close	Bexhill	Bexhill Outer	LQ221				
Morris Close	Burwash	Burwash	HS201				
Morris Close	Burwash	Burwash	HS201				
Mount Idol View	Bexhill	Bexhill Outer	LP220	LQ219			
Mount Street	Battle	Battle	JY225	JZ225	KA225		
Mountjoy	Battle	Battle	JX225	JY225	JZ225		
Mulberry Close	Bexhill	Bexhill Outer	MC213				
Nazareth Close	Bexhill	Bexhill Outer	LX228	LY228			
Nazareth Gardens	Bexhill-On-Sea	Bexhill Outer	LW228				
Needles Passage	Rye	Rye and Rye Harbour	IX286				
Netherfield Hill	Netherfield	Battle	JW225				
Netherfield Road	Netherfield	Netherfield	JI212				
New Lydd Road	Camber	Camber	JG300	JG301	JG302	JH301	JH302
New Lydd Road	Camber	Camber	JH303				
New Park Avenue	Bexhill	Bexhill Central	MB223	MC224			
New Road	Rye	Rye and Rye Harbour	IV289	IV290	IW288		
Newlands Avenue	Bexhill	Bexhill Outer	LX221				
Ninfield Road	Bexhill	Bexhill Outer	LP220	LQ221	LR221	LR222	LS222
Ninfield Road	Bexhill	Bexhill Outer	LS223	LT223	LT224	LU224	
Norfolk Close	Bexhill	Bexhill Outer	LR222				
Norman Close	Battle	Battle	KA228	KB228			

Road Name	Town	Map Tiles	Tile Ref	[:] (s) road	appears	in	
Normandale	Bexhill	Bexhill Central	MD219	ME219	ME220		
North Road	Bexhill	Bexhill Outer	LS223				
North Salts	Rye	Rye and Rye Harbour	IU288				
North Trade Road	Battle	Battle	JZ223	JZ224	JZ225	KA221	KA222
North Trade Road	Battle	Battle	KB221				
Northbridge Street	Robertsbridge	Robertsbridge	IB222				
Northcliffe	Bexhill	Bexhill Central	MC228				
Northiam Road	Broad Oak	Broad Oak	JB254				
Nutley Close	Rye	Rye and Rye Harbour	IW284	IW285			
Oak Road	Bexhill	Bexhill Outer	LY223	LZ223			
Oakhurst Road	Battle	Battle	JU226				
Oakleigh Road	Bexhill	Bexhill Outer	MA213	MB213			
Oast House Drive	Rye	Rye and Rye Harbour	JA283				
Ocklynge Close	Bexhill	Bexhill Outer	LY214	LZ214			
Ockman Lane	Rye	Rye and Rye Harbour	IX287				
Old Brewery Yard	Battle	Battle	KB225	KB226			
Old Brickyard	Rye	Rye and Rye Harbour	IX284	IX285	IY284	IY285	
Old Harbour Farm Lane	Winchelsea Beach	Winchelsea and Winchelsea Beach	JX285				
Old Ladies Court	Battle	Battle	KA225				
Old Ladies Court	Battle	Battle	KA225				
Old Lydd Road	Camber	Camber	JH301	JH302	JI302	JI303	JJ303
Old Manor Close	Bexhill	Bexhill Central	MB225	MB226			
Old Mill Park	Bexhill-On-Sea	Bexhill Outer	LV220				
Old Mill Walk	Battle	Battle	JZ225	KA225			
Old Tower Walk	Netherfield	Netherfield	JH212				
Olivers Mews	Battle	Battle	KC227				
Olivers Mews	Battle	Battle	KC227				
Orchard Road	Bexhill	Bexhill Outer	LV224				
Orchard Way	Westfield	Westfield	KC249				
Oxenbridge Lane	Etchingham	Etchingham	HN212				
Oyster Creek	Rye Harbour	Rye and Rye Harbour	JG294				

Road Name	Town	Map Tiles	Tile Ref (s) road appears in	
Paddock Close	Bexhill	Bexhill Outer	LV225	
Pankhurst Close	Bexhill	Bexhill Outer	LP220	
Pankhurst Rise	Bexhill	Bexhill Outer	LP220 LR220	
Paradise Walk	Bexhill	Bexhill Outer	LX228	
Park Avenue	Bexhill	Bexhill Central	MG222 MH222	
Park Farm Close	Etchingham	Etchingham	HN212	
Park Lane	Battle	Battle	KB225 KB226	
Park Lane	Bexhill	Bexhill Outer	LX221	
Park Road	Bexhill	Bexhill Central	ME222 MF222 MG222	
Park Shaw	Sedlescombe	Sedlescombe	JM238	
Park View	Peasmarsh	Peasmarsh	IJ276	
Parkhurst Mews	Bexhill	Bexhill Central	ME223 ME224	
Parkhurst Road	Bexhill	Bexhill Central	ME223 ME224 MF223	
Parks Yard		Battle	KA225	
Parks Yard		Battle	KA225	
Paton Road	Bexhill	Bexhill Outer	LP220 LQ219	
Paygate	Burwash	Burwash	HW198	
Peacocke Way	Rye	Rye and Rye Harbour	IZ283 JA283	
Peartree Field	lcklesham	Ickelsham	JX271	
Peartree Lane	Bexhill	Bexhill Outer	LY214	
Peartree Lane	Bexhill	Bexhill Outer	LZ214 MA214 MB214	
Pebsham Lane	Bexhill	Bexhill Outer	LV229 LW228	
Pelham Walk	Robertsbridge	Robertsbridge	IB222	
Pelwood Road	Camber	Camber	JJ305	
Penland Road	Bexhill	Bexhill Outer	LX228 LY228	
Peter James Close	Camber	Camber	JH302	
Peters Green Road	Bodiam	Bodiam	HO237 HO238	
Pett Level Road	Winchelsea Beach	Winchelsea and Winchelsea Beach	JX285 JY285	
Picardy Close	Battle	Battle	KD227	
Picardy Close	Battle	Battle	KD227	
Piltdown Close	Bexhill	Bexhill Central	MA221 MA222 MB222	

Road Name	Town	Map Tiles	Tile Ref	(s) road	appears	in
Pinewoods	Bexhill	Bexhill Outer	MC216			
Pipers Close	Bexhill	Bexhill Outer	LZ224			
Plumpton Close	Bexhill	Bexhill Outer	LV224			
Pottery Court	Rye	Rye and Rye Harbour	IW285	IX285		
Pottingfield Road	Rye	Rye and Rye Harbour	IV284	IV285	IW284	IX284
Powdermill Lane	Battle	Battle	KD227	KE227		
Preston Road	Bexhill	Bexhill Outer	LR222			
Prowting Mead	Bexhill	Bexhill Outer	MC213			
Putlands Crescent	Bexhill	Bexhill Outer	LR220			
Queen Elizabeth Close	Battle	Battle	KA230			
Rafati Way	Bexhill	Bexhill Outer	LV225			
Raven Court	Battle	Battle	KB229			
Raven Court	Battle	Battle	KB229			
Ravenside	Bexhill	Bexhill Outer	MA230	MA231		
Rectory Close	Burwash	Burwash	HU201			
Rectory Lane	Winchelsea	Winchelsea and Winchelsea Beach	JR281			
Red Barn Mews	Battle	Battle	KA226	KB226		
Redlands Lane	Robertsbridge	Robertsbridge	IC223			
Reedswood Road	Broad Oak	Broad Oak	JB254			
Regent Square	Rye	Rye and Rye Harbour	IW287			
Reginald Road	Bexhill	Bexhill Central	MC222	MD222	ME222	
Renown Close	Bexhill	Bexhill Outer	LU225	LV225		
Rhias Glade	Broad Oak	Broad Oak	JB254			
Rhias Glade	Broad Oak	Broad Oak	JB254			
Richmond Avenue	Bexhill	Bexhill Central	MH219			
Richmond Grove	Bexhill	Bexhill Central	MH219	MH220		
Richmond Road	Bexhill	Bexhill Central	MH220			
Ringwood Road	Bexhill	Bexhill Outer	LS223	LT224		
Roberts Hill	Winchelsea	Winchelsea and Winchelsea Beach	JR281			
Robertsbridge Bypass	Robertsbridge	Robertsbridge	IC223	IF222		
Robin Hill	Bexhill	Bexhill Outer	MB215			

Road Name	Town	Map Tiles	Tile Ref	(s) road	appears in
Rock Channel	Rye	Rye and Rye Harbour	IY288	IZ287	
Rock Channel Quay	Rye	Rye and Rye Harbour	IZ287		
Rope Walk	Rye	Rye and Rye Harbour	IV287	IW287	
Rosemary Gardens	Burwash	Burwash	HS201		
Rother Close	Burwash	Burwash	HU200		
Rother Close	Burwash	Burwash	HU200	HU201	
Rother View	Burwash	Burwash	HU200		
Rotherfield Avenue	Bexhill	Bexhill Central	MB225	MC225	MD225
Roundacres Way	Bexhill	Bexhill Outer	LW227	LW228	
Rowan Gardens	Bexhill	Bexhill Outer	LV229	LW228	LW229
Royal Military Road	Winchelsea	Winchelsea and Winchelsea Beach	JQ283		
Royal William Square	Camber	Camber	JI302		
Royston Gardens	Bexhill	Bexhill Outer	LX229		
Rue De Bayeux	Battle	Battle	JZ225		
Rue De Bayeux	Battle	Battle	JZ225		
Rye Hill	Rye	Rye and Rye Harbour	IU288	IV288	
Sackville Mews	Bexhill	Bexhill Central	ME225	ME226	
Sackville Road	Bexhill	Bexhill Central	ME223	MF223	MG223
Sackville Roundabout	Bexhill	Bexhill Central	MG223		
Salisbury Road	Bexhill	Bexhill Central	MA223		
Salisbury Road	Bexhill	Bexhill Outer	LZ222	LZ223	
Salvington Crescent	Bexhill	Bexhill Central	MB219	MC219	
Sandown Way	Bexhill	Bexhill Outer	LW227		
Sandy Way	Camber	Camber	JG301		
Saunders Way	Camber	Camber	JJ305		
Saxby Road	Bexhill	Bexhill Central	MA219	MA220	
Saxon Mews	Bexhill	Bexhill Central	MC222		
Saxonwood Road	Battle	Battle	JZ224	KA224	
Scholars Walk	Bexhill	Bexhill Outer	LS220	LS221	
School Hill	Burwash	Burwash	HV200		
School Lane	Peasmarsh	Peasmarsh	IJ276		

School PlaceBexhillBexhill OuterLZ231Scotts AcreCamberCamberCamberJG302JH302Sea Holly WalkCamberCamberCamberJG302Sea RoadBexhillBexhill CentralMD225ME224ME225MF224Sea RoadCamberCamberJJ303JJ303JS88Sea RoadJV285JX285JX285Sea RoadWinchelsea BeachWinchelsea and Winchelsea BeachJQ283JV285JX285JX285Seabourne RoadBexhillBexhill OuterLV229V285JX285Sea RoadSecond AvenueBexhillBexhill OuterLX229V285JX285Second AvenueCamberCamberJJ303Segewick RoadBexhillBexhill OuterLX229Second AvenueCamberCamberJJ303Segewick RoadBexhillBexhill OuterLV224Senlac GardensBattleBattleKD227KD228Senlac Gardens 1-6BattleBattleKD227Sewell AvenueBexhillBexhill OuterLX223LY223Shearers WayCamberCamberJG302Sheila Child CloseBexhillBexhill OuterLW224Shearers WayCamberCamberJG302Sheila Child CloseBexhillBexhill OuterLW224Shepherds CloseSexhillBexhill OuterLW224Sheiperds CloseBexhillBexhill OuterLW227Shirlea ViewBattleKC227Shirlea View <t< th=""></t<>																							
Sea Holly WalkCamberCamberJG302Sea RoadBexhillBexhill CentralMD225ME224ME225MF224Sea RoadCamberCamberCamberJ1303JJ303JJ303JJ303Sea RoadWinchelsea BeachWinchelsea and Winchelsea BeachJQ283JV285JX285JX285Seabourne RoadBexhillBexhill OuterLV229IX287IX288IX285Second AvenueBexhillBexhill OuterLX29IX287IX288IX285Second AvenueCamberCamberJI303IX285IX285IX285Sedgewick RoadBexhillBexhill OuterLV223LV224IX287IX288Senlac GardensBattleBattleKD227KD228IX285IX285Senlac Gardens 1-6BattleBattleKD227IX283IX283IX285Shearers WayCamberCamberJG302IX283IX285IX285Shearers WayCamberCamberJG302IX283IX285IX285Shearers WayCamberCamberJG302IX283IX285IX285Shearers WayCamberCamberJG302IX283IX285IX285Shearers WayCamberCamberJG302IX283IX285IX285Shearers WayCamberCamberJG302IX283IX285IX285Shearers WayCamberCamberIX283IX223IX223IX285Shearers Way<																							
Sea RoadBexhillBexhill CentralMD225ME224ME225MF224Sea RoadCamberCamberCamberJJ303JJ303JJ303Sea RoadWinchelsea BeachWinchelsea and Winchelsea BeachJQ283JV285JX285Seabourne RoadBexhillBexhill OuterLV229IX287IX288Second AvenueBexhillBexhill OuterLX280IX287IX288Second AvenueCamberCamberJJ303IX284IX288Second AvenueCamberCamberJJ303IX284IX284Sedgewick RoadBexhillBexhill OuterLV223LV224IX284Senlac GardensBattleBattleKD227KD228IX284Senlac Gardens 1-6BattleBattleKD227IX283IX285Sewell AvenueBexhillBexhill OuterLX223LY223IX284Shearers WayCamberCamberJG302IX283IX285Shearers WayCamberCamberJG302IX223IX285Shearers WayCamberCamberLW224IX223IX223Shearers WayCamberBexhill OuterLW224IX287Shearers WayCamberRexlill OuterLW224IX287Shearers WayCamberRexlill OuterLW224IX287Shearers WayCamberBexhill OuterLW224IX287Shearers WayCamberRexlill OuterLW224IX287Shearers Way																							
Sea RoadCamberCamberJI303JJ303Sea RoadWinchelsea BeachWinchelsea and Winchelsea BeachJQ283JV285JX285Seabourne RoadBexhillBexhill OuterLV229IX287IX288Seaview TerraceRyeRye and Rye HarbourIX287IX288IX288Second AvenueBexhillBexhill OuterLX229IX285IX286Second AvenueCamberCamberJI303IX283IX288Sedgwick RoadBexhillBexhill OuterLV223LV224Senlac GardensBattleBattleKD227KD228Senlac Gardens 1-6BattleBattleKD227IX283Sewell AvenueBexhillBexhill OuterLX223LY223Shearers WayCamberCamberGamberIX233LY223Shearers WayCamberCamberGamberIX287IX283Shepherds CloseBexhillBexhill OuterM224IX223Shepherds CloseBattleBattleKC227IX287Shirlea ViewBattleBattleKC227IX287Shirlea ViewBattleBattleKC227IX287Shirlea ViewBattleBattleKC227IX287Shirlea ViewBattleBattleKC227IX287Shirlea ViewBattleBattleKC227IX287Shirlea ViewBattleBattleKC227IX287Shirlea ViewBattleBattleKC227IX287<																							
Sea RoadWinchelsea BeachWinchelsea and Winchelsea BeachJQ283JV285JX285Seabourne RoadBexhillBexhill OuterLV229IX287IX288Second AvenueRyeRye and Rye HarbourIX287IX288IX288Second AvenueBexhillBexhill OuterLX229IX285IX285Second AvenueCamberCamberJI303IX284IX284Sedgewick RoadBexhillBexhill OuterLV223LV224IX285Senlac GardensBattleBattleKD227KD228IX285Senlac Gardens 1-6BattleBattleKD227IX283IX285Sewell AvenueBexhillBexhill OuterLX223LY223IX285Shearers WayCamberCamberGamberGa02IX285IX285Shearers WayBexhillBexhill OuterIX224IX283IX285Shepherds CloseBexhillBexhill OuterIX227IX285IX285Shipard LaneRyeRye and Rye HarbourIZ287IX283IX285Shirlea ViewBattleBattleKC227IX285IX285Shirlea ViewBattleBattleKC227IX285IX285Shirlea ViewBattleBattleKC227IX285IX285Shirlea ViewBattleBattleKC227IX285IX285Shirlea ViewBattleBattleKC227IX285IX285Shirlea ViewBattleBattleKC227<																							
Seabourne RoadBexhillBexhill OuterLV229Seaview TerraceRyeRye and Rye HarbourIX287IX288Second AvenueBexhillBexhill OuterLX229Second AvenueCamberCamberJI303Sedgewick RoadBexhillBexhill OuterLV223LV224Senlac GardensBattleBattleKD227KD228Senlac Gardens 1-6BattleBattleKD227Senlac Gardens 1-6Sewell AvenueBexhillBexhill OuterLX23LY223Senlac Gardens 1-6BattleBattleKD227Senlac Gardens 1-6Sewell AvenueBexhillBexhill OuterLX23LY223Shearers WayCamberCamberJG302Senlac GardensShepherds CloseBexhillBexhill OuterMB214MC214Sheipherds CloseBexhillBexhill OuterMB214MC214Shipyard LaneRyeRye and Rye HarbourIZ287Senlac GardensShirlea ViewBattleBattleKC227Senlac GardensShirlea Vi																							
Seaview TerraceRyeRye and Rye HarbourIX287IX288Second AvenueBexhillBexhill OuterLX229Second AvenueCamberCamberJI303Sedgewick RoadBexhillBexhill OuterLV223LV224Senlac GardensBattleBattleKD227KD228Senlac Gardens 1-6BattleBattleKD227Senlac Gardens 1-6Sewell AvenueBexhillBexhill OuterLX23LY223Sewell AvenueBexhillBexhill OuterLX23LY223Shearers WayCamberCamberJG302Senlac GardensSheila Child CloseBexhillBexhill OuterLW224Senlac GardenShepherds CloseBexhillBexhill OuterLW224Senlac GardenShipyard LaneRyeRye and Rye HarbourIZ287Senlac GardenShirlea ViewBattleBattleKC227Senlac Garden <td< td=""></td<>																							
Second AvenueBexhillBexhill OuterLX229Second AvenueCamberCamberJ1303Sedgewick RoadBexhillBexhill OuterLV223LV224Senlac GardensBattleBattleKD227KD228Senlac Gardens 1-6BattleBattleKD227Senlac Gardens 1-6Senlac Gardens 1-6BattleBattleKD227Senlac Gardens 1-6Sewell AvenueBexhillBexhill OuterLX223LY223Shearers WayCamberCamberJG302Senlac GardensSheila Child CloseBexhillBexhill OuterLW224Senlac GardensShepherds CloseBexhillBexhill OuterLW224Senlac GardensShipyard LaneRyeRye and Rye HarbourIZ287Senlac GardensShirlea ViewBattleBattleKC227Senlac Gard																							
Second AvenueCamberCamberJ1303Sedgewick RoadBexhillBexhill OuterLV223LV224Senlac GardensBattleBattleKD227KD228Senlac Gardens 1-6BattleBattleKD227LV223Senlac Gardens 1-6BattleBattleKD227LV223Sewell AvenueBexhill OuterLX23LY223LY223Shearers WayCamberCamberJG302LY223Sheila Child CloseBexhillBexhill OuterLW224LY223Shepherds CloseBexhillBexhill OuterMB214MC214Shipyard LaneRyeRye and Rye HarbourIZ287LY223Shirlea ViewBattleBattleKC227LY214Shirlea ViewBattleBattleKC227LY214 <tr <td="">LY214Shirlea View<!--</td--></tr> <tr><td>Sedgewick RoadBexhillBexhill OuterLV223LV224Senlac GardensBattleBattleKD227KD228Senlac Gardens 1-6BattleBattleKD227Sewell AvenueBexhillBexhill OuterLX223LY223Shearers WayCamberCamberJG302-Sheila Child CloseBexhillBexhill OuterLW224-Shepherds CloseBexhillBexhill OuterLW224-Shipyard LaneRyeRye and Rye HarbourIZ287-Shirlea ViewBattleBattleKC227-Shirlea ViewBattleBattleKC227-Shirlea ViewBattleBattleKC227-Shirlea ViewBattleBattleKC227-Shirlea ViewBattleBattleKC227-Shirlea ViewBattleBattleKC227-Shirlea ViewBattleBattleKC227-Shirlea ViewBattleBattleShirlea ViewBattleBattleShirlea ViewBattleBattleShirlea ViewBattleBattleShirlea ViewBattleBattleShirlea ViewBattleBattleShirlea ViewBattleBattleShirlea ViewBattleBattleShirlea ViewBattle</td></tr> <tr><td>Senlac GardensBattleBattleKD227KD228Senlac Gardens 1-6BattleBattleKD227Senlac Gardens 1-6BattleBattleKD227Sewell AvenueBexhillBexhill OuterLX223Shearers WayCamberCamberJG302Sheila Child CloseBexhillBexhill OuterLW224Shepherds CloseBexhillBexhill OuterMB214Shipyard LaneRyeRye and Rye HarbourIZ287Shirlea ViewBattleBattleKC227Shirlea ViewShirlea ViewShirlea ViewShirlea ViewShirlea View<!--</td--></td></tr> <tr><td>Senlac Gardens 1-6BattleBattleKD227Senlac Gardens 1-6BattleBattleKD227Sewell AvenueBexhillBexhill OuterLX223LY223Shearers WayCamberCamberJG302Sheila Child CloseBexhillBexhill OuterLW224Shepherds CloseBexhillBexhill OuterMB214Shipyard LaneRyeRye and Rye HarbourIZ287Shirlea ViewBattleBattleKC227Shirlea ViewBurwashBurwashHS201</td></tr> <tr><td>Senlac Gardens 1-6BattleBattleKD227Sewell AvenueBexhillBexhill OuterLX223LY223Shearers WayCamberCamberJG302Sheila Child CloseBexhillBexhill OuterLW224Shepherds CloseBexhillBexhill OuterMB214Shipyard LaneRyeRye and Rye HarbourIZ287Shirlea ViewBattleBattleKC227Shirlea ViewShirlea ViewShirlea ViewShirlea ViewShirlea ViewBattleShirlea ViewShirlea ViewShirlea ViewShirlea ViewShirlea ViewShirlea View</td></tr> <tr><td>Sewell AvenueBexhillBexhill OuterLX223LY223Shearers WayCamberCamberJG302Sheila Child CloseBexhillBexhill OuterLW224Shepherds CloseBexhillBexhill OuterMB214MC214Shipyard LaneRyeRye and Rye HarbourIZ287Shirlea ViewBattleBattleKC227Shirlea ViewBattleBattleKC227Shirlea ViewBattleBattleKC227Shirlea ViewBurwashBurwashHS201HT201</td></tr> <tr><td>Shearers WayCamberCamberJG302Sheila Child CloseBexhillBexhill OuterLW224Shepherds CloseBexhillBexhill OuterMB214MC214Shipyard LaneRyeRye and Rye HarbourIZ287Shirlea ViewBattleBattleKC227Shirlea ViewBattleBattleKC227Shirlea ViewBattleBattleHT201Shurb LaneBurwashBurwashHS201HT201</td></tr> <tr><td>Sheila Child CloseBexhillBexhill OuterLW224Shepherds CloseBexhillBexhill OuterMB214MC214Shipyard LaneRyeRye and Rye HarbourIZ287Shirlea ViewBattleBattleKC227Shirlea ViewBattleBattleKC227Shirlea ViewBattleBattleHT201Shub LaneBurwashBurwashHS201HT201</td></tr> <tr><td>Shepherds CloseBexhillBexhill OuterMB214MC214Shipyard LaneRyeRye and Rye HarbourIZ287Shirlea ViewBattleBattleKC227Shirlea ViewBattleBattleKC227Shirlea ViewBattleBattleHT201Shrub LaneBurwashBurwashHS201</td></tr> <tr><td>Shipyard LaneRyeRye and Rye HarbourIZ287Shirlea ViewBattleBattleKC227Shirlea ViewBattleBattleKC227Shrub LaneBurwashBurwashHS201HT201</td></tr> <tr><td>Shirlea ViewBattleBattleKC227Shirlea ViewBattleBattleKC227Shrub LaneBurwashBurwashHS201HT201</td></tr> <tr><td>Shirlea ViewBattleBattleKC227Shrub LaneBurwashBurwashHS201HT201</td></tr> <tr><td>Shrub Lane Burwash Burwash HS201 HT201 HU201</td></tr> <tr><td></td></tr> <tr><td>Sidley Green Bexhill Bexhill Outer 1 \$223 1 T223 1 T224</td></tr> <tr><td></td></tr> <tr><td>Sidley Street Bexhill Bexhill Outer LS223</td></tr> <tr><td>Silvester Road Bexhill Bexhill Outer LY224 LZ224</td></tr> <tr><td>Skylark Lane Camber Camber JG301 JH301</td></tr> <tr><td>Sluice Road Bexhill Bexhill Outer MN207</td></tr> <tr><td>Smeatons Lane Winchelsea Beach Winchelsea and Winchelsea Beach JX285</td></tr> <tr><td>South Cliff Bexhill Bexhill Central MH219 MH220 MI217</td></tr> <tr><td>South Cliff Avenue Bexhill Bexhill Central MI217</td></tr> <tr><td>South Terrace Westfield Westfield KD249</td></tr>	Sedgewick RoadBexhillBexhill OuterLV223LV224Senlac GardensBattleBattleKD227KD228Senlac Gardens 1-6BattleBattleKD227Sewell AvenueBexhillBexhill OuterLX223LY223Shearers WayCamberCamberJG302-Sheila Child CloseBexhillBexhill OuterLW224-Shepherds CloseBexhillBexhill OuterLW224-Shipyard LaneRyeRye and Rye HarbourIZ287-Shirlea ViewBattleBattleKC227-Shirlea ViewBattleBattleKC227-Shirlea ViewBattleBattleKC227-Shirlea ViewBattleBattleKC227-Shirlea ViewBattleBattleKC227-Shirlea ViewBattleBattleKC227-Shirlea ViewBattleBattleKC227-Shirlea ViewBattleBattleShirlea ViewBattleBattleShirlea ViewBattleBattleShirlea ViewBattleBattleShirlea ViewBattleBattleShirlea ViewBattleBattleShirlea ViewBattleBattleShirlea ViewBattleBattleShirlea ViewBattle	Senlac GardensBattleBattleKD227KD228Senlac Gardens 1-6BattleBattleKD227Senlac Gardens 1-6BattleBattleKD227Sewell AvenueBexhillBexhill OuterLX223Shearers WayCamberCamberJG302Sheila Child CloseBexhillBexhill OuterLW224Shepherds CloseBexhillBexhill OuterMB214Shipyard LaneRyeRye and Rye HarbourIZ287Shirlea ViewBattleBattleKC227Shirlea ViewShirlea ViewShirlea ViewShirlea ViewShirlea View </td	Senlac Gardens 1-6BattleBattleKD227Senlac Gardens 1-6BattleBattleKD227Sewell AvenueBexhillBexhill OuterLX223LY223Shearers WayCamberCamberJG302Sheila Child CloseBexhillBexhill OuterLW224Shepherds CloseBexhillBexhill OuterMB214Shipyard LaneRyeRye and Rye HarbourIZ287Shirlea ViewBattleBattleKC227Shirlea ViewBurwashBurwashHS201	Senlac Gardens 1-6BattleBattleKD227Sewell AvenueBexhillBexhill OuterLX223LY223Shearers WayCamberCamberJG302Sheila Child CloseBexhillBexhill OuterLW224Shepherds CloseBexhillBexhill OuterMB214Shipyard LaneRyeRye and Rye HarbourIZ287Shirlea ViewBattleBattleKC227Shirlea ViewShirlea ViewShirlea ViewShirlea ViewShirlea ViewBattleShirlea ViewShirlea ViewShirlea ViewShirlea ViewShirlea ViewShirlea View	Sewell AvenueBexhillBexhill OuterLX223LY223Shearers WayCamberCamberJG302Sheila Child CloseBexhillBexhill OuterLW224Shepherds CloseBexhillBexhill OuterMB214MC214Shipyard LaneRyeRye and Rye HarbourIZ287Shirlea ViewBattleBattleKC227Shirlea ViewBattleBattleKC227Shirlea ViewBattleBattleKC227Shirlea ViewBurwashBurwashHS201HT201	Shearers WayCamberCamberJG302Sheila Child CloseBexhillBexhill OuterLW224Shepherds CloseBexhillBexhill OuterMB214MC214Shipyard LaneRyeRye and Rye HarbourIZ287Shirlea ViewBattleBattleKC227Shirlea ViewBattleBattleKC227Shirlea ViewBattleBattleHT201Shurb LaneBurwashBurwashHS201HT201	Sheila Child CloseBexhillBexhill OuterLW224Shepherds CloseBexhillBexhill OuterMB214MC214Shipyard LaneRyeRye and Rye HarbourIZ287Shirlea ViewBattleBattleKC227Shirlea ViewBattleBattleKC227Shirlea ViewBattleBattleHT201Shub LaneBurwashBurwashHS201HT201	Shepherds CloseBexhillBexhill OuterMB214MC214Shipyard LaneRyeRye and Rye HarbourIZ287Shirlea ViewBattleBattleKC227Shirlea ViewBattleBattleKC227Shirlea ViewBattleBattleHT201Shrub LaneBurwashBurwashHS201	Shipyard LaneRyeRye and Rye HarbourIZ287Shirlea ViewBattleBattleKC227Shirlea ViewBattleBattleKC227Shrub LaneBurwashBurwashHS201HT201	Shirlea ViewBattleBattleKC227Shirlea ViewBattleBattleKC227Shrub LaneBurwashBurwashHS201HT201	Shirlea ViewBattleBattleKC227Shrub LaneBurwashBurwashHS201HT201	Shrub Lane Burwash Burwash HS201 HT201 HU201		Sidley Green Bexhill Bexhill Outer 1 \$223 1 T223 1 T224		Sidley Street Bexhill Bexhill Outer LS223	Silvester Road Bexhill Bexhill Outer LY224 LZ224	Skylark Lane Camber Camber JG301 JH301	Sluice Road Bexhill Bexhill Outer MN207	Smeatons Lane Winchelsea Beach Winchelsea and Winchelsea Beach JX285	South Cliff Bexhill Bexhill Central MH219 MH220 MI217	South Cliff Avenue Bexhill Bexhill Central MI217	South Terrace Westfield Westfield KD249
Sedgewick RoadBexhillBexhill OuterLV223LV224Senlac GardensBattleBattleKD227KD228Senlac Gardens 1-6BattleBattleKD227Sewell AvenueBexhillBexhill OuterLX223LY223Shearers WayCamberCamberJG302-Sheila Child CloseBexhillBexhill OuterLW224-Shepherds CloseBexhillBexhill OuterLW224-Shipyard LaneRyeRye and Rye HarbourIZ287-Shirlea ViewBattleBattleKC227-Shirlea ViewBattleBattleKC227-Shirlea ViewBattleBattleKC227-Shirlea ViewBattleBattleKC227-Shirlea ViewBattleBattleKC227-Shirlea ViewBattleBattleKC227-Shirlea ViewBattleBattleKC227-Shirlea ViewBattleBattleShirlea ViewBattleBattleShirlea ViewBattleBattleShirlea ViewBattleBattleShirlea ViewBattleBattleShirlea ViewBattleBattleShirlea ViewBattleBattleShirlea ViewBattleBattleShirlea ViewBattle																							
Senlac GardensBattleBattleKD227KD228Senlac Gardens 1-6BattleBattleKD227Senlac Gardens 1-6BattleBattleKD227Sewell AvenueBexhillBexhill OuterLX223Shearers WayCamberCamberJG302Sheila Child CloseBexhillBexhill OuterLW224Shepherds CloseBexhillBexhill OuterMB214Shipyard LaneRyeRye and Rye HarbourIZ287Shirlea ViewBattleBattleKC227Shirlea ViewShirlea ViewShirlea ViewShirlea ViewShirlea View </td																							
Senlac Gardens 1-6BattleBattleKD227Senlac Gardens 1-6BattleBattleKD227Sewell AvenueBexhillBexhill OuterLX223LY223Shearers WayCamberCamberJG302Sheila Child CloseBexhillBexhill OuterLW224Shepherds CloseBexhillBexhill OuterMB214Shipyard LaneRyeRye and Rye HarbourIZ287Shirlea ViewBattleBattleKC227Shirlea ViewBurwashBurwashHS201																							
Senlac Gardens 1-6BattleBattleKD227Sewell AvenueBexhillBexhill OuterLX223LY223Shearers WayCamberCamberJG302Sheila Child CloseBexhillBexhill OuterLW224Shepherds CloseBexhillBexhill OuterMB214Shipyard LaneRyeRye and Rye HarbourIZ287Shirlea ViewBattleBattleKC227Shirlea ViewShirlea ViewShirlea ViewShirlea ViewShirlea ViewBattleShirlea ViewShirlea ViewShirlea ViewShirlea ViewShirlea ViewShirlea View																							
Sewell AvenueBexhillBexhill OuterLX223LY223Shearers WayCamberCamberJG302Sheila Child CloseBexhillBexhill OuterLW224Shepherds CloseBexhillBexhill OuterMB214MC214Shipyard LaneRyeRye and Rye HarbourIZ287Shirlea ViewBattleBattleKC227Shirlea ViewBattleBattleKC227Shirlea ViewBattleBattleKC227Shirlea ViewBurwashBurwashHS201HT201																							
Shearers WayCamberCamberJG302Sheila Child CloseBexhillBexhill OuterLW224Shepherds CloseBexhillBexhill OuterMB214MC214Shipyard LaneRyeRye and Rye HarbourIZ287Shirlea ViewBattleBattleKC227Shirlea ViewBattleBattleKC227Shirlea ViewBattleBattleHT201Shurb LaneBurwashBurwashHS201HT201																							
Sheila Child CloseBexhillBexhill OuterLW224Shepherds CloseBexhillBexhill OuterMB214MC214Shipyard LaneRyeRye and Rye HarbourIZ287Shirlea ViewBattleBattleKC227Shirlea ViewBattleBattleKC227Shirlea ViewBattleBattleHT201Shub LaneBurwashBurwashHS201HT201																							
Shepherds CloseBexhillBexhill OuterMB214MC214Shipyard LaneRyeRye and Rye HarbourIZ287Shirlea ViewBattleBattleKC227Shirlea ViewBattleBattleKC227Shirlea ViewBattleBattleHT201Shrub LaneBurwashBurwashHS201																							
Shipyard LaneRyeRye and Rye HarbourIZ287Shirlea ViewBattleBattleKC227Shirlea ViewBattleBattleKC227Shrub LaneBurwashBurwashHS201HT201																							
Shirlea ViewBattleBattleKC227Shirlea ViewBattleBattleKC227Shrub LaneBurwashBurwashHS201HT201																							
Shirlea ViewBattleBattleKC227Shrub LaneBurwashBurwashHS201HT201																							
Shrub Lane Burwash Burwash HS201 HT201 HU201																							
Sidley Green Bexhill Bexhill Outer 1 \$223 1 T223 1 T224																							
Sidley Street Bexhill Bexhill Outer LS223																							
Silvester Road Bexhill Bexhill Outer LY224 LZ224																							
Skylark Lane Camber Camber JG301 JH301																							
Sluice Road Bexhill Bexhill Outer MN207																							
Smeatons Lane Winchelsea Beach Winchelsea and Winchelsea Beach JX285																							
South Cliff Bexhill Bexhill Central MH219 MH220 MI217																							
South Cliff Avenue Bexhill Bexhill Central MI217																							
South Terrace Westfield Westfield KD249																							

Road Name	Town	Map Tiles	Tile Ref	f (s) road	appears	in	
South Undercliff	Rye	Rye and Rye Harbour	IY287	IY288	IZ287		
Southcourt Avenue	Bexhill	Bexhill Central	MH219				
Southlands Avenue	Bexhill	Bexhill Outer	LR220	LR221			
Southlands Road	Bexhill	Bexhill Outer	LQ221	LR220	LR221	LS220	
Spindlewood Drive	Bexhill	Bexhill Outer	MC213				
Spring Lane	Burwash	Burwash	HV198	HW198			
Springfield Drive	Rye	Rye and Rye Harbour	IZ283				
Springfield Road	Bexhill	Bexhill Outer	LW223	LW224	LX223		
St Andrews Road	Bexhill	Bexhill Outer	LY223				
St Annes Green	Burwash	Burwash	HV198	HV199			
St Davids Avenue	Bexhill	Bexhill Outer	LY223	LY224	LZ223		
St Georges Road	Bexhill	Bexhill Outer	LX223	LY223	LY224		
St James Avenue	Bexhill	Bexhill Outer	LT224	LU224	LU225		
St James Close	Bexhill	Bexhill Outer	LT224				
St James Crescent	Bexhill	Bexhill Outer	LT224				
St James Road	Bexhill	Bexhill Outer	LU224	LU225	LV224	LV225	LW224
St Lawrence Road	Bexhill	Bexhill Outer	LU222				
St Leonards Road	Bexhill	Bexhill Central	ME224	ME225			
St Margarets Terrace	Rye	Rye and Rye Harbour	IZ287				
St Marks Close	Bexhill	Bexhill Outer	MA214	MB214			
St Martins Way	Battle	Battle	JZ225	KA225	KA226		
St Marys Terrace	Battle	Battle	KE228	KF228			
St Marys Villas	Battle	Battle	KE228				
St Marys Villas	Battle	Battle	KE228				
St Patricks Crescent	Bexhill	Bexhill Outer	LY224				
Starrs Green Lane	Battle	Battle	KF229				
Station Approach	Etchingham	Etchingham	HL214				
Station Approach	Rye	Rye and Rye Harbour	IW286	IW287	IX286	IX287	
Station Mews	Robertsbridge	Robertsbridge	ID221				
Station Road	Battle	Battle	KC228	KD227	KD228	KE227	
Station Road	Bexhill	Bexhill Central	MD224	MD225			

Road Name	Town	Map Tiles	Tile Ref	f (s) road	appears	in	
Station Road	Crowhurst	Crowhurst	KY229				
Station Road	Robertsbridge	Robertsbridge	IC222	ID220	ID221	ID222	
Stevens Close	Bexhill	Bexhill Outer	LT224				
Stirling Mews	Bexhill	Bexhill Central	MA222	MA223			
Strand Meadow	Burwash	Burwash	HS201				
Strand Quay	Rye	Rye and Rye Harbour	IY286	IZ286	IZ287		
Streetlands	Sedlescombe	Sedlescombe	JM238				
Suffolk Road	Bexhill	Bexhill Outer	LS223				
Sunningdale Close	Bexhill	Bexhill Central	MA227				
Sutherland Avenue	Bexhill	Bexhill Central	MA219	MB219	MC219	MC220	MD220
Sutherland Avenue	Bexhill	Bexhill Central	ME220				
Sutherland Close	Bexhill	Bexhill Central	MB219				
Sutton Place	Bexhill	Bexhill Central	MC228	MD228			
Sutton Place	Bexhill	Bexhill Outer	MC229				
Swallow Drive	Battle	Battle	KB229				
Sycamore Close	Bexhill	Bexhill Outer	MB213				
Sycamore Walk	Bexhill	Bexhill Outer	LW224				
Tamarisk Gardens	Bexhill	Bexhill Outer	LX228				
Tanyard Lane	Winchelsea	Winchelsea and Winchelsea Beach	JQ283				
Terminus Avenue	Bexhill	Bexhill Central	ME219	ME220	ME221		
Terminus Road	Bexhill	Bexhill Central	ME221	ME222	ME223		
The Byeway	Bexhill	Bexhill Outer	LY214				
The Close	Rye	Rye and Rye Harbour	IV285				
The Croft	Bexhill	Bexhill Central	MD220				
The Deals	Rye	Rye and Rye Harbour	IY286				
The Finches	Bexhill	Bexhill Central	MC228				
The Finches	Bexhill	Bexhill Outer	MC229				
The Glades	Bexhill	Bexhill Outer	LW227				
The Gorses	Bexhill	Bexhill Outer	MJ212	MJ213			
The Gorseway	Bexhill	Bexhill Outer	LY214	LZ214	MA213	MA214	
The Green	Battle	Battle	KB226				

Road Name	Town	Map Tiles	Tile Ref	f (s) road	appears i	in	
The Green	Battle	Battle	KB226				
The Green	Bodiam	Bodiam	HQ238				
The Green	Bodiam	Bodiam	HQ238				
The Green	Sedlescombe	Sedlescombe	JN238				
The Grove	Rye	Rye and Rye Harbour	IU287	IV287			
The Highlands	Bexhill	Bexhill Outer	LQ219	LS219			
The Link	Rye	Rye and Rye Harbour	IX284				
The Maltings	Peasmarsh	Peasmarsh	IJ276				
The Mead	Bexhill	Bexhill Outer	MC215	MC216	MD215		
The Mews	Bexhill	Bexhill Outer	LW228				
The Mint	Rye	Rye and Rye Harbour	IX286	IX287	IY286		
The Old Orchard	Burwash	Burwash	HV198	HW198			
The Old School	Rye Harbour	Rye and Rye Harbour	JF293				
The Orchard	Etchingham	Etchingham	HL213				
The Promenade	Bexhill	Bexhill Central	MD228	ME226	ME227	ME228	MF225
The Promenade	Bexhill	Bexhill Central	MF226	MG222	MG223	MG224	MG225
The Promenade	Bexhill	Bexhill Central	MH220	MH221	MH222	MI217	
The Promenade	Bexhill	Bexhill Outer	MJ215				
The Siding	Bexhill	Bexhill Central	MC228				
The Siding	Bexhill	Bexhill Outer	MC229				
The Spinney	Battle	Battle	KF229				
The Strand	Rye	Rye and Rye Harbour	IY286	IY287	IZ287		
The Street	Dallington	Dallington	JF194				
The Street	Sedlescombe	Sedlescombe	JN238				
The Suttons	Camber	Camber	JK305				
The Twitten	Bexhill	Bexhill Outer	MA214	MB214			
Third Avenue	Bexhill	Bexhill Outer	LX229	LY229			
Thornbank Crescent	Bexhill	Bexhill Central	MD218	ME218	ME219		
Tillingham Avenue	Rye	Rye and Rye Harbour	IW286	IX286			
Tithe Barn Field	lcklesham	Ickelsham	JX271				
Tiverton Drive	Bexhill	Bexhill Outer	LZ227				

Road Name	Town	Map Tiles	Tile Ref	f (s) road	appears	in	
Tollgates	Battle	Battle	KA222				
Tonbridge Way	Camber	Camber	JH302	JI302			
Tower Street	Rye	Rye and Rye Harbour	IW287	IW288			
Traders Passage	Rye	Rye and Rye Harbour	IY286	IY287	IZ287		
Tram Road	Rye Harbour	Rye and Rye Harbour	JG294	JH294			
Trojans Plat	Winchelsea	Winchelsea and Winchelsea Beach	JR281				
Turkey Cock Lane	Rye	Rye and Rye Harbour	IW287	IW288			
Turkey Road	Bexhill	Bexhill Outer	LS219	LS220	LS221	LS222	
Turner Close	Bexhill	Bexhill Outer	LY227				
Uckham Lane	Battle	Battle	JV226				
Udimore Road	Broad Oak	Broad Oak	JB254				
Udimore Road	Rye	Rye and Rye Harbour	IX285	IY284	IY285	IZ283	IZ284
Udimore Road	Rye	Rye and Rye Harbour	JA283				
Upper Lake	Battle	Battle	KB226	KC226	KC227		
Upper Sea Road	Bexhill	Bexhill Central	MB225	MC225	MD225		
Vale Road	Battle	Battle	JZ223				
Victoria Road	Bexhill	Bexhill Central	MD222				
Village Close	Bexhill	Bexhill Outer	MB213				
Village Mews	Bexhill	Bexhill Outer	MB213				
Virgins Croft	Battle	Battle	JU226				
Virgins Croft	Battle	Battle	JU226				
Virgins Lane	Battle	Battle	JU226	JV226			
Wainwright Road	Bexhill	Bexhill Central	MD221	MD222			
Wakehams Close	Bexhill	Bexhill Outer	LT223				
Wall Farm Lane	Camber	Camber	JM311				
Walton Park	Bexhill	Bexhill Central	MD218	ME218			
Warwick Road	Bexhill	Bexhill Central	MA219				
Watch House Road	Winchelsea Beach	Rye and Rye Harbour	JG294	JH294			
Watchbell Lane	Rye	Rye and Rye Harbour	IY287	IZ287			
Watchbell Street	Rye	Rye and Rye Harbour	IY287	IZ287			
Watermill Close	Bexhill	Bexhill Outer	LR222				

Road Name	Town	Map Tiles	Tile Ref	(s) road	appears	in	
Watermill Lane	Bexhill	Bexhill Outer	LQ221	LR222			
Wellington Avenue	Rye	Rye and Rye Harbour	IZ283	JA283			
Wellington Gardens	Battle	Battle	JY224	JZ224			
Wentworth Close	Bexhill	Bexhill Outer	LY229				
West Down Road	Bexhill	Bexhill Central	MA220				
West Parade	Bexhill	Bexhill Central	MG222	MG223	MH220	MH221	MH222
West Street	Rye	Rye and Rye Harbour	IX287	IY287			
West Undercliff	Rye	Rye and Rye Harbour	IY284	IZ284			
Westaway Drive	Bexhill	Bexhill Central	MC220				
Westcourt Drive	Bexhill	Bexhill Central	ME218				
Western Avenue	Battle	Battle	JZ225	KA225			
Western Mews	Bexhill	Bexhill Central	ME223				
Western Road	Bexhill	Bexhill Central	ME223	ME224			
Westville Road	Bexhill	Bexhill Central	MC221	MD220	MD221	ME220	
Whatlington Road	Battle	Battle	JU226	JV226			
Whitehouse Avenue	Bexhill	Bexhill Outer	LS221				
Whitesands Drive	Camber	Camber	JG301	JG302			
Wickham Avenue	Bexhill	Bexhill Central	ME221	ME222	ME223		
Willingdon Avenue	Bexhill	Bexhill Central	MA220	MC220			
Willow Bank	Robertsbridge	Robertsbridge	ID221	ID222			
Willow Close	Etchingham	Etchingham	HN212				
Willow Drive	Bexhill	Bexhill Outer	MA213				
Willow Lane	Winchelsea Beach	Winchelsea and Winchelsea Beach	JV285				
Willow Mews	Robertsbridge	Robertsbridge	ID222				
Wilton Road	Bexhill	Bexhill Central	MD224	ME224	MF224	MG224	
Winceby Close	Bexhill	Bexhill Central	MI217				
Winchelsea Road	Rye	Rye and Rye Harbour	IY286	IZ286			
Windsor Road	Bexhill	Bexhill Central	MC222	MD222	ME223		
Wish Street	Rye	Rye and Rye Harbour	IX286	IY286			
Wish Street Roundabout	Rye	Rye and Rye Harbour	IY286				
Wish Ward	Rye	Rye and Rye Harbour	IX286	IY286			

Road Name	Town	Map Tiles	Tile Ref (s) road appears in
Woodhams Close	Battle	Battle	KA225
Woodhams Close	Battle	Battle	KA225
Woodlands Close	Peasmarsh	Peasmarsh	IJ276
Woodsgate Avenue	Bexhill	Bexhill Outer	LW223
Woodsgate Park	Bexhill	Bexhill Outer	LX221 LX223
Woodville Road	Bexhill	Bexhill Central	ME222 MF222
Workhouse Lane	Westfield	Westfield	KC249 KD249
Wren Court	Battle	Battle	KB229
Wrestwood Close	Bexhill	Bexhill Outer	LU225 LV225
Wrestwood Road	Bexhill	Bexhill Outer	LU224 LU225 LV225 LW227 LW228
Wrestwood Road	Bexhill	Bexhill Outer	LX228
Yates Close	Camber	Camber	JJ305
York Road	Bexhill	Bexhill Outer	LY231
York Road	Bexhill	Bexhill Outer	LZ231

STRUCTURE OF TARIFFS

Schedule G1 - Cost of Doctor's Permits

Doctors Permit - £60 each

Schedule G2 - Cost of resident permits

		1 st Permit				
	12	6	3			
Period	Months	Months	Months			
Cost	£25.00	£15.00	£8.00			

2 nd Permit					
12 6 3					
Months Months Months					
£75.00	£38.00	£19.00			

Schedule G3 - Cost of Business Permits

Vehicle Type	All Zone Permit				
Period	12 Months	6 Months	3 Months		
Petrol/Diesel	£420	£210	£105		
Electric/LPG	£100	£50	£25		

Single Zone Permit						
12 6 3						
Months Months Months						
Months	Months	Months				
Months £220	Months £110	Months £55				

Schedule G4 – Cost of Day Permits

Type of permit

Resident Visitor Resident Visitor (Concessions) Hotel Guest Health and Care Worker Tradesperson's Permit

Cost

£5 per book of 10 (50 pence each) £2.50 per book of 10 (25 pence each) £10 per book of 10 (£1 each) £5 per book of 10 (50 pence each) £2 each

There will be no charge for Motorcycles parking in permit only or designated motorcycle bays. Motorcycles must park perpendicular to the kerb line

Schedule G5 - Charges relating to pay and display tickets

			BEXHILL]	
	Town Centre *1	Marina *2	West Parade *3	Seafront *4	Station *5	Battle *6	Rye *7
Maximum stay Length of stay	2 hours	2 hours	4 hours	All Day	All Day	1 hour	2 hours
Up to 5 M nutes	5p	15p	5p	5p	5р	5p	5p
Up to 7 Minutes	5p	15p	5р	5р	5р	5р	5p
Up to 10 M'putes	5р	30 p	5р	5p	5р	5р	5р
Up to 15 Minutes	10p	45p	10p	10p	10p	10p	10p
Up to 30 Minutes	20p	90p	20p	20p	20p	20p	20p
Up to 1 hours	40p	£1.70	40p	40p	40p	40p	40p
Up to 2 hours	80p	£2.70	7 0p	70p	80p	N/A	80p
Up to 3 hours	N/A	N/A	£1.05	£1.05	£1.20	N/A	N/A
Up to 4 hours	N/A	N/A	£1.40	£1.40	£1.60	N/A	N/A
Up to 5 hours	N/A	N/A	N/A	£1.70	£2.00	N/A	N/A
Up to 6 hours	N/A	N/A	N/A	£2.00	£2.40	N/A	N/A
Up to 7 hours	N/A	N/A	N/A	£2.00	£2.80	N/A	N/A
Up to 8 hours	N/A	N/A	N/A	£2.00	£3.20	N/A	N/A
Up to 9 hours	N/A	N/A	N/A	£2.00	£3.60	N/A	N/A
Up to10 hours	N/A	N/A	N/A	£2.00	£4.00	N/A	N/A

*1 Tariff structure in Chepbourne Road, Devonshire Road, London Road, Station Road (west end), Town Hall Square and Victoria Road

- *2 Tariff structure in Marina
- *3 Tariff structure in West Parade (north side) between Brockley Road and Park Road
- *4 Tariff structure in South Cliff, De La Warr Parade and West Parade
- *5 Tariff structure in Endwell Road and Station Road
- *6 Tariff structure in High Street
- *7 Tariff structure in Cinque Ports Street, Curpus Place, East Street,
 - Hilders Cliff, High Street, Landgate, Market Road, Market Street, Rope Walk, The Mint, The Strand, Tower Street, Wish Street and Wish Ward

All tariffs are incremental - see next page

Incremental Tariff Structures

	Bexhill - Marina					
Cost	Time in Minutes		Cost			
15p	5		£1.75			
20p	7	1	£1.80			
25p	8	1	£1.85			
30p	10		£1.90	Γ		
35p	12		£1.95			
40p	13		£2.00	Ţ		
45p	15		£2.05	Γ		
50p	17		£2.10			
55p	18		£2.15	Γ		
60p	20		£2.20			
65p	22		£2 25			
70p	23		£2.30	Γ		
75p	25		£2 35			
80p	27		£2.40			
85p	28		£2.45			
90p	30		£2.50			
95p	32		£2.55			
£1.00	34		£2.60			
£1.05	36		£2.65			
£1.10	38		£2.70			
£1.15	39					
£1.20	41					
£1.25	43					
£1.30	45					
£1.35	47					
£1.40	49					
£1.45	51					
£1.50	53					
£1.55	54					
£1.60	56					
£1.65	58					
£1.70	60					

	Bexhill -	Bexhill - West Parade				
Time in Minutes	Cost	Time in Minutes				
63	5p	7				
66	10p	15				
69	15p	23				
72	20p	30				
75	25p	38				
78	30p	45				
81	35p	53				
84	40p	60				
87	45p	70				
90	50p	80				
93	55p	90				
96	60p	100				
99	65p	110				
102	70p	120				
105	75p	129				
108	80p	137				
111	85p	146				
114	90p	154				
117	95p	163				
120	£1.00	171				
	£1.05	180				
	£1.10	189				
	£1.15	197				
	£1.20	206				
	£1.25	214				
	£1.30	223				
	£1.35	231				

Bexhill -	- Seafront
Cost	Time in Minutes
5p	7
10p	15
15p	23
20p	30
25p	38
30p	45
35p	53
40p	60
45p	70
50p	80
55p	90
60p	100
65p	110
70p	120
75p	129
80p	137
85p	146
90p	154
95p	163
£1.00	171
£1.05	180
£1.10	189
£1.15	197
£1.20	206
£1.25	214
£1.30	223
£1.35	231
£1.40	240
£1.45	250
£1,50	260
£1.55	270
£1.60	280
£1.65	290
£1.70	300
£1.75	310
£1.80	320
£1.85	330
£1.90	340
£1.95	350
£2.00	360

£1.40

Bexhill – Station						
Cost	Time in Minutes		Cost	Time in Minutes		
5р	7	-	£2.05	308		
10p	15		£2.10	315		
15p	23]	£2.15	323		
20p	30		£2.20	330		
25p	38		£2.25	338		
30p	45		£2 30	345		
35p	53		£2 35	353		
40p	60		£2.40	360		
45p	68		£2.45	368		
50p	75		£2.50	375		
55p	83		£2 55	383		
60p	90		£2.60	390		
65p	98		£2 65	398		
70p	105		£2.70	405		
75p	113		£2.75	413		
80p	120		£2.80	420		
85p	128		£2.85	428		
90p	135		£2.90	435		
95p	143		£2.95	443		
£1 00	150		£3 00	450		
£1 05	158		£3.05	458		
£1 10	165		£3.10	465		
£1 15	173		£3.15	473		
£1.20	180		£3.20	480		
£1 25	188		£3.25	488		
£1 30	195		£3.30	495		
£1.35	203		£3.35	503		
£1,40	210		£3.40	510		
£1.45	218		£3.45	518		
£1.50	225		£3 50	525		
£1.55	233		£3.55	533		
£1.60	240		£3.60	540		
£1.65	248		£3.65	548		
£1.70	255		£3.70	555		
£1.75	263		£3.75	563		
£1.80	270		£3.80	570		
£1.85	278		£3.85	578		
£1 90	285		£3.90	585		
£1.95	293		£3.95	593		
£2.00	300		£4.00	600		
A=.00						

Battle	
Cost	Time in Minutes
5р	7
10p	15
15p	23
20p	30
25p	38
30p	45
35p	53
40p	60

Bexhill Town Centre and Rye		
Cost	Time in Minutes	
5р	7	
10p	15	
15p	23	
20p	30	
25p	38	
30p	45	
35p	53	
40p	60	
45p	68	
50p	75	
55p	83	
60p	90	
65p	98	
70p	105	
75p	113	
80p	120	

Schedule G6 - Refunds relating to Resident and Business Permits

	Amount of Refund
Permit surrendered	d before it becomes valid
	Full refund of charge paid
Permit surrendered	d after it becomes valid
12 monthly	The sum of one twelfth of the charge paid in respect of each complete month which remains unexpired at the time the permit is surrendered
6 monthly	The sum of one sixth of the charge paid in respect of each complete month which remains unexpired at the time the permit is surrendered
3 monthly	The sum of one third of the charge paid in respect of each complete month which remains unexpired at the time the permit is surrendered

Revocations

The following Orders or parts of Orders are hereby revoked:

Orders revoked in full

The East Sussex (Roads In Battle) (Prohibition and Restriction of Waiting) Consolidation Order 1994, The East Sussex (Abbey Green Road, Battle) (Prohibition of Waiting Except for Licensed Hackney Carriages) Order 1996, The East Sussex (UC6292 Rue De Bayeux, Battle) (Disabled Persons' Parking Place) Order 1996, The East Sussex (Market Road & Abbey Way, Battle) (20 Mph Speed Limit & Prohibition of Loading) Order 2000, The East Sussex (Various Roads in Battle) (Traffic Regulation) Order 2005, The East Sussex (Various Roads In Battle) (Traffic Regulation) Order 2005 Amendment Order 2005 No. 1, The East Sussex (Pedestrian Improvements A2100 High Street, Battle) (Traffic Regulation) Order 2010, The East Sussex (Various Roads, Battle) (Prohibition of Waiting) Order 2012, The East Sussex (U6310 Marley Gardens, Battle) (Prohibition of Waiting) Order 2017, The East Sussex (A269 North Trade Road; Asten Fields and C293 Caldbec Hill, Battle) (Prohibition of Waiting) Order 2014, The Borough of Bexhill (Various Streets) (Restriction of Waiting) (No. 4) Order 1970, The Borough of Bexhill (Various Streets) (Prohibition of Waiting) (No.1) Order 1972, The Borough of Bexhill (Various Streets) (Prohibition of Waiting) (No.2) Order 1973, The Borough of Bexhill (Various Streets) (Restriction of Waiting) (No.2) Order 1972, The Borough of Bexhill (Various Streets)(Prohibition of Waiting) (No.2) Order 1972, The Borough of Bexhill (Various Streets) (Prohibition and Restriction of Waiting) (No.1) Order 1973, The East Sussex (Roads At Bexhill) (Prohibition of Waiting) Order 1974, The East Sussex (Roads at Bexhill) (Prohibition of Waiting) Order 1975, The East Sussex (Various Road, Bexhill) (Prohibition and Restriction of Waiting and Parking Places) Order 1976, The East Sussex (Bexhill Central Area) (Prohibition of Waiting and Control of Parking and Parking Places) (Amendment No 1) Order 1976, The East Sussex (Bexhill Central Area) (Control of Parking) Order 1979, Amendment No.4 Order 1980, The East Sussex (Roads At Bexhill) Traffic Regulation) Order 1981, The East Sussex (Roads At Bexhill) (Prohibition and Restriction of Waiting and Parking Places) Order 1983, The East Sussex (Roads At Bexhill) (Prohibition of Waiting) Order 1985, The East Sussex (Various Roads, Bexhill) (Traffic Regulation) Order 1989, The East Sussex (Roads At Bexhill) (Prohibition of Waiting, Loading and Unloading) Order 1990, The East Sussex (Roads In Bexhill) (Prohibition and Restriction of Waiting and Loading) Order 1992, The East Sussex (Various Roads In Bexhill) (Disabled Persons' Parking Places) Consolidation Order 1993, The East Sussex (Roads in Collington Area, Bexhill) (Prohibition and Restriction of Waiting) Order 1996, The East Sussex (Various Roads in Bexhill-on-Sea) (Prohibition of Waiting) Order 1998, The East Sussex (Various Roads in Bexhill-on-Sea) (Prohibition of Waiting) Order 1998 Amendment Order 1998 No.1. The East Sussex (Bexhill-on-Sea & Sidley) (Prohibition of Waiting Except for Licensed Hackney Carriages) Order 2000, The East Sussex (Bexhill-on-Sea) (Prohibition of Waiting) Order 2001, The East Sussex (Bexhill-on-Sea) (Disabled Persons' Parking Places) Consolidation Order 2003, The East Sussex (Penland Road & Hastings Road, Bexhill-on-Sea) (Prohibition of Waiting) Order 2003, The East Sussex (Bexhill Parking Review) (Consolidation) Order 2008, The East Sussex (Little Common (Part 1)) (Traffic Regulation) Order 2009, The East Sussex (Collington Area, Bexhill-on-Sea) (Prohibition of Waiting & Disabled Persons Parking Places) Order 2013, The East Sussex (De La Warr Parade, Bexhill) (Prohibition of Motor Caravans) (Traffic Regulation) Order 2014, The East Sussex (A269 London Road, Bexhill) Waiting Restrictions Amendment Order 2015, The East Sussex (A269 London Road, Bexhill) (Street Parking Places and Disabled Parking Place) Order 2015, The East Sussex (Turkey Road, Bexhill) (Restricted Road) Order 1989, The East Sussex (Various Roads, Bexhill) (Prohibition and Restriction of Waiting and No Stopping on School Keep Clear Markings) Order 2018, The East Sussex (Bexhill Parking Review) (Consolidation) Order 2008 Amendment 2018, The East Sussex (Various Roads in Burwash) (Prohibition of Waiting and

Prohibition of Stopping and Waiting on School Keep Clear Markings) Order 2018. The County of East Sussex (Lydd Road and Broomhill Sands Road, Camber) (Prohibition of Waiting) Order 1967, The East Sussex (Various Roads, Camber) (Prohibition of Waiting) Order 2012, The East Sussex (C345 Church Road & Church Lane, Catsfield) (Prohibition of Waiting) Order 2019, The East Sussex (Various Roads, Etchingham) (Traffic Regulation) Order 2014, The East Sussex (Various Roads Rye Harbour (Prohibition of Waiting) Order 1989, The County of East Sussex (Road at Flimwell) (Prohibition of Waiting) Order 1973, The East Sussex (Roads in Robertsbridge) (Prohibition and Restriction of Waiting) Order 1997, The East Sussex (Roads at Robertsbridge) (Prohibition of Waiting) Order 1985, The East Sussex (Robertsbridge) (Prohibition of Waiting) Order 2001, The East Sussex (High Street, Robertsbridge) (Heavy Commercial & Goods Vehicle Only Loading Bay) Order 2005, The County of East Sussex (Various Roads, Rye) (Prohibition of Waiting) Order 1970, The East Sussex (Roads on Tilling Green Estate, Rye) (Prohibition of Waiting) Order 1976, The East Sussex (Various Road, Rye) (Traffic Regulation) Order 1981, The East Sussex (Various Roads, Rye) (Traffic Regulation) Order 1984, The East Sussex (Various Roads, Rye) (Traffic Regulation) Order 1989, The East Sussex (Bridge Place, Rye) (Residents' Parking Places) Order 1991, The East Sussex (Various Roads, Rye) (Prohibition of Waiting) Order 1991, The East Sussex (Various Roads, Rye) (Prohibition and Restriction of Waiting) Order 1992, The East Sussex (Ashenden Avenue, Cyprus Place & Udimore Road Rye) (Prohibition and Restriction of Waiting) Order 1997, The East Sussex (The Citadel & Town Areas, Rye) (Traffic Regulation) Order 1999, The East Sussex (The Citadel & Town Areas, Rve) (Traffic Regulation) Order 1999 Amendment Order 2000 No. 1, The East Sussex (The Citadel Area, Rve) (Traffic Regulation) Order 2000, The East Sussex (Rock Channel, Rve) Private Street (Prohibition of Waiting) Order 2001, The East Sussex (U6437 High Street, Rye) (Waiting and Loading) (Traffic Regulation) Order 2015, The East Sussex (Roads at Winchelsea Beach) (Prohibition of Waiting) Order 1977, The East Sussex (Roads at Winchelsea) (Prohibition of Waiting) Order 1977, The East Sussex (C18 Station Road, Robertsbridge) (Prohibition of Waiting) Order 2020

Orders revoked in part

Articles 1-4 of and the First and Second Schedules to The East Sussex (Bexhill area) (Traffic Management Scheme) Order 1996; Articles 3-8 of and the First and Third Schedules to The East Sussex (Bexhill Town Centre) (Traffic Regulation) Order 2004; Articles 3-8 of and the First, Second, Fourth, Fifth and Sixth Schedule to The East Sussex (Sidley Package) (Traffic Regulation) Order 2006; Articles 3-8 and 10-16 of and the Third Schedule to The East Sussex (Sidley Package) (Traffic Regulation) Order 2006; Articles 3-8 and 10-16 of and the Third Schedule to The East Sussex (Sidley Package) (Traffic Regulation) Order 2006; Articles 3-5 of and the First Schedule to The East Sussex (C19 Bodiam & Ewhurst) (Prohibition of Waiting & 30 mph Speed Limit) Order 2000; Articles 3-5 of and the First Schedule to The East Sussex (Highfields Estate Road, Burwash) (Prohibition of Waiting and One-Way Traffic) Order 1978; Articles 4-6 of and Schedule 3 to The East Sussex (U6433 Deadmans Lane, Rye) (Traffic Regulation) Order 2012.


Citation and commencement

This order may be cited as "The East Sussex (Rother District) (Parking Places, Waiting, No Stopping and Loading Restrictions) Traffic Regulation Order 2020" and shall come into effect on 29 September 2020

THE COMMON SEAL of the EAST) SUSSEX COUNTY COUNCIL was) affixed hereunto on the 18^{th} day of) September two thousand and twenty) in the presence o_{f} -)

C1 -Aut or/sed Signatory





H & T Ctte. 2.4.74 – para 4.2 joint report of Director of Legal & Community Services & County Engineer – para 4